WAYCROSS CITY COMMISSION PLANNING & INFORMATION SESSION MONDAY, NOVEMBER 18, 2024, 5:00 P.M. WAYCROSS CITY COMMISSION CHAMBERS (417 PENDLETON STREET, WAYCROSS, GA)

I. CALL TO ORDER:

- A. Invocation: Mayor Michael-Angelo James
- **B.** Pledge of Allegiance

II. GUESTS:

III. TRAVEL/TRAINING SCHEDULE AND REQUESTS

IV. PLANNING & INFORMATION SESSION

- A. Bids:
 - 1. WAYX 25-01 Surplus land N. Augusta Ave (Scout Lake)

B. Discussion Items:

- 1. Finance Update
 - a. ARPA Update
 - b. Utility Conversion Study Results
- 2. Infrastructure
 - a. Roads Update
 - b. Parks
 - c. Kettle Creek Lift Station
 - d. Wastewater Treatment Plant
- 3. Charter Changes
- 4. Waycross 101: The Citizens Government Academy
- 5. Onboarding and Travel Changes
- 6. Christmas Lights Update
- 7. Appointment for BOZA: Post 5: Post:6: Larry Lockey

- Appointment for Land Bank: Post 3:
- 9. Chief Cox- Purchase of six police vehicles
- 10. Kettle Creek Lift Station

C. Privilege Licenses Renewals:

- 1. Applebee's Neighborhood Grill & Bar, T. Reubenbauer, 1901 Memorial Drive, Waycross Ga. 31501, Beer, Wine, and Liquor, Consumption on Premises Only.
- 2. Walgreens, M. Smart Sr. 1740 Memorial Drive, Beer and Wine Package Sales Only
- 3. American Legion Post 517 Inc, L. Lockey, Waycross, Ga. 31503, Beer and Liquor Consumption on Premises Only.
- 4. 3 Guys Beverage Inc. dba Two Guys Beverage and Tobacco, R. Smith, 2100 Memorial Drive, Waycross Ga. 31501, Beer, Wine, and Liquor, Package Sales Only.

D. Privilege Licenses: n/a

E. Proposed Ordinances: n/a

F. Proposed Resolutions:

 A Resolution of the City of Waycross, Georgia To Declare As Surplus Certain Real Property Located on N. Augusta Avenue Consisting of 36.29 Acres, Map & Parcel Number 055A06 001; To Authorize Sale of Said Property By Sealed Bids or Auction To The Highest Responsible Bidder; And For Other Purposes.

G. City Attorney Report:

H. City Managers Report:

- I. Last Call
- J. Adjourn to Executive Session
- K. Adjournment

Decorum Public Hearing Agenda Finance Report Community Improvement Report Minutes

Sec. 2-66. - Decorum.

- (a) The mayor, commissioners, staff, and persons in attendance shall conduct themselves in a professional and respectful manner. Except when expressly authorized by the mayor, all remarks, comments and questions shall be directed to the mayor and not to individual commissioners, staff or persons in attendance. A commissioner, staff, or person in attendance shall not speak at a meeting until the commissioner, staff, or person in attendance has been recognized by the mayor and granted permission to speak or ask a question. All comments, remarks or questions made by commissioners, staff, or persons in attendance shall address the item or motion that is being discussed or be pertinent to the resolution, ordinance or agenda item before the commission. No one shall make or use inappropriate, insulting, vulgar, obscene and/or profane language or make any offensive remark or comments while speaking, nor shall anyone accuse any other person of being immoral, violating any law, rule or regulation, or committing any ethical violation. Further, no one shall use this opportunity for public comment to speak about any activity undertaken for political reasons or ends, such as campaigning for votes before an election, campaigning for another person, making speeches, attempting to raise funds, etc., or otherwise promoting oneself or one's private position.
- (b) The mayor, or the mayor pro tem in the absence of the mayor, shall enforce these rules of decorum. If a commissioner or the city attorney believes that a rule has been broken, said commissioner or city attorney can raise a point of order. A second is not required. The mayor, or the mayor pro tem in the absence of the mayor, can rule on the question or the mayor, or the mayor pro tem in the absence of the mayor, can allow the commissioners to debate the issue and decide the issue by majority vote. Any speaker who violates any of these rules of decorum or is disruptive of the meeting will be asked to stop such behavior and, if he or she continues to be disruptive, may be removed at the discretion of the mayor, or the mayor pro tem in the absence of the mayor.
- (c) Last Call. The rules of decorum set out in subsection (a) shall also apply to commissioners and the mayor speaking in Last Call. Last Call shall be for birthday wishes, congratulatory praise and well wishes, condolences, sympathy and public service announcements only. Commissioners shall not call on any private person in attendance to speak during the Last Call but, with express permission of the mayor, may call on a city department head for inquiry on any matter of public concern. However, the commissioner shall not violate Section 17 of the city charter by giving orders or instructions to the department head.

Sec. 2-67. - Public comment in meetings of the city commission.

(a) Persons who wish to address the city commission at a regular or called meeting of the city commission under the "Public Remarks on Official Actions" agenda item must register, sign up or express their desire with the city clerk no later than the beginning of the meeting and shall state the resolution, ordinance or agenda item on which the speaker wishes to speak. Because time is a limited resource and in an effort to conduct public remarks or

comments on matters in which official action is to be taken by the commission in the most efficient and effective manner possible, persons who wish to speak in support or in opposition of said official action being considered shall be allowed as follows: the first person who registers to speak in support of or in opposition to shall each be entitled to speak for five (5) minutes as to why the official action should or should not be approved by the commission with any other persons desiring to speak either in opposition or in support shall have two (2) minutes each. If more than one person registers to speak in opposition or in support, they can decide who speaks first but if they cannot agree, the first person who registers with the city clerk is allowed five (5) minutes. Failure to follow the procedures outlined herein may result in an individual not being eligible to address the commission until he or she agrees, to the mayor's satisfaction, to abide by the rules as stated herein.

The following rules shall apply:

(1) The speaker must begin the remarks by stating his or her name, address and organization represented, if any.

(2) The speaker must address all remarks to the mayor, and not to any individuals.

(3) The speaker's comments must be pertinent to the resolution, ordinance or agenda item for which the speaker has signed up.

(4) The speaker shall follow the rules of decorum as set out in Section 2-66 and must avoid repetition.

(5) After the city commission begins discussion and consideration of a resolution, an ordinance or an official action, only the mayor, the commissioners and persons requested to speak by the mayor or a city commissioner, after receiving permission from the mayor, will be allowed to speak.

(6) Except for unusual circumstances and only after a vote by a majority of the city commissioners present at such meeting will a person who has not signed up in advance of the meeting be allowed to speak.

(7) The city commission, by majority vote of the members present, may suspend all or any of these rules.

(8) Any person who violates any of these rules may be removed from the meeting.

(9) Any speaker or proposed speaker who violates these rules after first being warned by the mayor or the mayor pro tem in the absence of the mayor, or the city commission, either or both, to cease such violation shall, upon conviction in the municipal court, be guilty of an offense and punished as set forth in section 1-9.

(b) Persons who wish to address the city commission at a work session shall have the right to address or speak to the city commissioners on official actions or other topics relating to the

business or interests of the city. The commission will not hear from persons, and persons will not be permitted to speak, on matters or issues which are not related to official city business, matters or issues not under the jurisdiction or control of the commission, matters or issues published on an agenda as a public hearing agenda item, or on matters or issues which are traditionally reserved for executive session, such as personnel matters and matters which are the subject of or pertain to pending or current litigation. Because time is a limited resource and in an effort to hear from the public in the most efficient and effective manner possible, a total of four (4) persons will be permitted to speak at each work session with a maximum of three (3) minutes allotted to each speaker. Speakers shall sign up on a first-come-first-serve basis. Failure to follow the procedures outlined herein may result in an individual not being eligible to address the commission until he or she agrees, to the mayor's satisfaction, to abide by the rules stated herein.

Persons who wish to address or speak to the city commission at a work session must register, sign up or express their desire with the city clerk no later than the beginning of the work session at which he or she desires to address or speak to the mayor or city commissioners, and shall state the subject matter of the speaker's remarks. The following rules shall apply:

(1) The speaker must begin the remarks by stating his or her name, address and organization represented, if any.

(2) The speaker must initially address all remarks to the mayor, and not to any individuals.

(3) The speaker shall follow the rules of decorum as set out in Section 2-66 and must avoid repetition and argument.

(4) Any commissioner, the city manager or the city attorney may, after receiving permission from the mayor, ask questions of the speaker. The asking of questions by any commissioner, the mayor, city manager or city attorney shall automatically suspend the three (3) minute time limit.

(5) Persons who have not satisfied the sign up requirements will not be allowed to speak unless there is a consensus of commissioners to allow the person to speak.

(6) The city commission, with the consensus of the members present, may suspend all or any of these rules to the extent permitted by law.

(7) Any person who violates any of these rules may be removed from the meeting.

(8) Any speaker or proposed speaker who violates these rules after first being warned by the mayor or the city commission, either or both, to cease such violation shall, upon conviction in the municipal court, be guilty of an offense and punished as set forth in section 1-9.

APPROVED JULY 19, 2022



WAYCROSS CITY COMMISSION MEETING TUESDAY, NOVEMBER 19, 2024 – 5:00 PM WAYCROSS CITY COMMISSION CHAMBERS

I. CALL TO ORDER:

- A. Invocation: Mayor Michael-Angelo James
- B. Pledge of Allegiance
- C. City Clerk to Read Section 2-66 (a) Decorum
- D. Request Motion to Approve Agenda

II. PUBLIC REMARKS ON OFFICIAL ACTIONS

III. EXECUTIVE DUTIES:

1. Board of Zoning and Appeals Approval

IV. OFFICIAL REPORTS:

- A. City Manager's Report
- B. Mayor's Report (To Include Any Public Service Announcements).

V. CONSIDERATION OF OFFICIAL ACTIONS:

- A. Consent Calendar:
 - 1. Approval of Minutes: n/a
 - 2. Ordinance Second Readings: n/a
 - 3. Privilege License Renewals: n/a
 - a. Applebee's Neighborhood Grill & Bar, T. Reubenbauer, 1901 Memorial Drive, Waycross Ga. 31501, Beer, Wine, and Liquor, Consumption on Premises Only.
 - b. Walgreens, M. Smart Sr. 1740 Memorial Drive, Beer and Wine Package Sales Only
 - c. American Legion Post 517 Inc, L. Lockey, Waycross, Ga. 31503, Beer and Liquor Consumption on Premises Only.
 - d. 3 Guys Beverage Inc. dba Two Guys Beverage and Tobacco, R. Smith, 2100 Memorial Drive, Waycross Ga. 31501, Beer, Wine and Liquor, Package Sales Only.

WAYCROSS CITY COMMISSION MEETING TUESDAY, NOVEMBER 19, 2024. 5:00 P M PAGE TWO

- B. Privilege Licenses: n/a
- C. Bids:
 - 1. WAYX 25-01 Surplus 20 Cell Phones 2 Hot spots and 1985 Nissan Forklift
- **D.** Ordinances: n/a
- **E.** Resolutions:
 - 1. A Resolution of the City of Waycross, Georgia To Declare As Surplus Certain Real Property Located on N. Augusta Avenue Consisting of 36.29 Acres, Map & Parcel Number 055A06 001; To Authorize Sale of Said Property By Sealed Bids or Auction To The Highest Responsible Bidder; And For Other Purposes.

VI. LAST CALL and/or ADJOURN TO EXECUTIVE SESSION

VII. ADJOURNMENT

CITY OF WAYCROSS, GEORGIA



COMMISSION MEETING AGENDA

WAYXI 25-01 Sumlus Land N Augusta Ave (Scout Lake)

Opportunity in every direction.

Date: 11/12/2024	Recommendation
Budget Impact:	Policy / Discussion Status Report
Annual Capital	Other: Declare Surplus
Funding Source:	
Commission Action Requested On: November 19, 20	024

HISTORY:

A parcel of land located at N. Augusta Ave is currently owned by the City. The property was purchased in 1925 from John Sessoms, Albert Sessoms, and Blanche Cooper. This property is zoned O-Office.

FACTS and ISSUES:

This parcel is located at 1200 Colley Street, Waycross GA 36.29 Acres Parcel 055A06 001 This property if sold, will provide revenue for the City and will be put on the tax roll for additional revenue.

RECOMMENDED ACTION:

Declare parcel on N. Augusta Ave surplus property, so that it may be sold via City retained realtor.

Department: Purchasing

Signature of Director

ADMINISTRATIVE COMMENTS:



Parcel ID **Class** Code Exempt Taxing District 01 County Acres 65.65

055A06 001

Owner


WAYCROSS CITY OF PO BOX 99 WAYCROSS, GA 31502 Physical Address 1460 N AUGUSTA AVE Assessed Value Value \$1022160

Last 2 Sales Date Price Reason Qual n/a 0 n/a n/a n/a 0 n/a n/a

(Note: Not to be used on legal documents)

Date created: 11/13/2024 Last Data Uploaded: 11/12/2024 5:18:35 PM

Developed by SCHNEIDER



LOCATED AT

36.29 Acres N Augusta Ave Waycross, GA 31503 See Attached Legal Description and Plat

FOR

City of Waycross 417 Pendleton St Waycross, GA 31501

AS OF

11/01/2024

BY

Marvin Brent Hopkins Rollins and Hopkins Appraisal Service, LLC 406 Tebeau St Waycross, GA 31501-3652 (912) 285-1401 brent@rollinsandhopkins.com

2	Data Source(s): Publ	ic Records	r sales or transfers of th							080			
INANOFER HOLONAT	1st Prior Subject	Sale/Transfer A	nalysis of sale/transfer h	istory and	d/or any current	agreement of	f sale/listi	ting:	None in :	3 Years.			
5	Date:												
	Price:												
í	Source(s):												
0	2nd Prior Subject	Sale/Transfer											
ŝ	Date:												
	Price:												
	Source(s):												
	FEATURE	SUBJECT PROPERTY	COMPAR	RABLE NO). 1	(COMPAR	ABLE NO). 2		COMPA	RABLE N	0.3
	Address 36.29 Acres	N Augusta Ave	21.54 Acres Alr	na High	nway	14.03 Acr	es Chu	urch St		15.09 A	cres Os	sie Da	vis Pkwy
	Waycross, C	GA 31503	Waycross, GA			Blackshe	ar, GA	31516			ss. GA		
	Proximity to Subject		4.13 miles NW			9.08 miles	s NE			1.48 mi	les NE		
	Sale Price	S N	'A	S	185,000	and growing		S	100,000			S	175,00
	Price/	S	\$ 8,588.6	7		S 7,	127.58	3		S 1	1,597.0	8	
議	Data Source(s)	Inspection	DB 87Z Page 2	27		DB 1225.	DP 81			DB 80M	1 Page 1	199	
	Verification Source(s)	Tax Records	Tax Records			Tax Reco	rds			Tax Red	cords		
1000	VALUE ADJUSTMENT	DESCRIPTION	DESCRIPTION		+(-) S Adjust	DESCR	RIPTION		+(-) \$ Adjust	DES	CRIPTION		+(-) S Adjust
	Sales or Financing	N/A	\$0			Arms Lth				\$0			
l	Concessions	N/A						_		Conven	tional		
ł	Date of Sale/Time	N/A	08/17/2023			03/22/202	23			11/13/2	020		
	Rights Appraised	Fee Simple	Fee Simple			Fee Simp				Fee Sin	nple		
OALEG CUMPARISON AFFROACH	Location	Average Plus	Average		+18,500	Average F	Plus			Average	e Plus		
	Site Area	36.29	21.54			14.03			-10,000	15.09			-17,50
<u>,</u>	Acreage	36.29 Acres	21.54 ac			14.03 Acr	es		+158,669	the second s	Contraction of the local distance of the loc		+245,85
ξl	Functionality	Avg Minus	Average Plus		-66,038	Avg Plus	_	-	-49,734	Avg Plu	IS		-80,67
ş					_			-					
į				-									
J	Not Adjustment (Tetel 1	2	8.0	Tel		57	_	-				1	
1	Net Adjustment (Total, in S	5)	X + 🗆 -	S	79,150	X +	-	S	98,935	X +		S	147,68
5	Adjusted Sale Price (in S)		Longer and the Longer										
8	Summary of Sales Compa	rison Approach A	fter appropriate ac	djustme	ents were m	ade accor	dingly.	I estim	nated the ma	arket val	ue to be	\$300	000 The
A DESCRIPTION OF A DESC	negative adjustmen	ecessary to use sal its for their smaller a ered to have inferior	e over 12 months creages which res	old and sults in	a higher sa	ut in distan	ce. Th	his is u	navoidable.	Comps	2 and 3	requir	ed
ſ	negative adjustmen lands it was conside PROJECT INFORMATION Legal Name of Project	its for their smaller a ered to have inferior I FOR PUDs (if applicable	e over 12 months iccreages which res functionality than a) The Su	old and sults in the cor	d that are ou a higher sa	ut in distan le price pe	ice. Ther acre.	his is u	navoidable.	Comps	2 and 3	requir	ed
ſ	negative adjustmen lands it was conside PROJECT INFORMATION	its for their smaller a ered to have inferior I FOR PUDs (if applicable	e over 12 months iccreages which res functionality than a) The Su	old and sults in the cor	d that are or a higher sa mparables.	ut in distan le price pe	r acre.	his is u	navoidable.	Comps	2 and 3	requir	ed
International Content of the second	negative adjustmen lands it was conside PROJECT INFORMATION Legal Name of Project Describe common element indicated Value by: Sale:	Its for their smaller a ered to have inferior I FOR PUDs (if applicable Is and recreational facilities s Comparison Approach	e over 12 months creages which res functionality than e) The Su s \$\$	old and sults in the cor bject is pa	d that are ou a higher sa mparables. art of a Planned	ut in distan le price pe l Unit Develop	ment.	his is u . Due t	navoidable. o the subjec	Comps t's high	2 and 3 percent	requir age of	ed low
Inter a substantial distantial and	negative adjustmen lands it was conside PROJECT INFORMATION Legal Name of Project Describe common element Indicated Value by: Sale Final Reconciliation Th	Its for their smaller a ered to have inferior I FOR PUDs (if applicable Is and recreational facilities	e over 12 months creages which res functionality than e) The Su s \$\$	old and sults in the cor bject is pa	d that are ou a higher sa mparables. art of a Planned	ut in distan le price pe l Unit Develop	ment.	his is u . Due t	navoidable. o the subjec	Comps t's high	2 and 3 percent	requir age of	ed low
THE REPORT OF THE PARTY OF THE	negative adjustmen lands it was conside PROJECT INFORMATION Legal Name of Project Describe common element Indicated Value by: Sale: Final Reconciliation Th are not applicable.	Its for their smaller a ered to have inferior I FOR PUDs (if applicable Is and recreational facilities s Comparison Approach e Market Data Appr	e over 12 months icreages which res functionality than e) The Su s 265,00 oach is the superior	old and sults in the cor bject is pa bject is pa 0 or in es	d that are of a higher sa mparables. art of a Planned stimating Ma	ut in distan le price pe i Unit Develop arket Value	ment.	his is u , Due t	navoidable. o the subjec	Comps t's high come ar	2 and 3 percent	requir age of Approa	ed low
ting a contract of second the second	negative adjustmen lands it was conside PROJECT INFORMATION Legal Name of Project Describe common element Indicated Value by: Sale Final Reconciliation Th are not applicable. This appraisal is made 1	Its for their smaller a ered to have inferior (FOR PUDs (if applicable) Is and recreational facilities s Comparison Approach te Market Data Appr ("as is", or su	e over 12 months icreages which res- functionality than e) The Su s \$ 265,00 oach is the superin oject to the following col	old anc sults in the cor bject is pa of in es nditions:	d that are of a higher sa mparables. art of a Planned stimating Ma Subject	ut in distan le price pe f Unit Develop arket Value ct is Appra	ment.	his is u , Due t Due t	navoidable. o the subjec	Comps it's high come ar sal is do	2 and 3 percent	Approa	ed low
The second is a second to be second to be set of the second	negative adjustmen lands it was conside PROJECT INFORMATION Legal Name of Project Describe common element Indicated Value by: Sale: Final Reconciliation Th are not applicable.	Its for their smaller a ered to have inferior (FOR PUDs (if applicable Is and recreational facilities s Comparison Approach te Market Data Appr ("as is", or su	e over 12 months icreages which res- functionality than e) The Su s \$ 265,00 oach is the superin oject to the following col	old anc sults in the cor bject is pa of in es nditions:	d that are of a higher sa mparables. art of a Planned stimating Ma Subject	ut in distan le price pe f Unit Develop arket Value ct is Appra	ment.	his is u , Due t Due t	navoidable. o the subjec	Comps it's high come ar sal is do	2 and 3 percent	Approa	ed low
The second is a second to be second to be set of the second	negative adjustmen lands it was conside PROJECT INFORMATION Legal Name of Project: Describe common element Indicated Value by: Sale Final Reconciliation Th are not applicable. This appraisal is made (hypothetical condition	Its for their smaller a ered to have inferior (FOR PUDs (if applicable is and recreational facilities s Comparison Approach e Market Data Appr ("as is", or su on that the subject's	e over 12 months icreages which res functionality than e) The Su s 265,00 oach is the superior bject to the following con- timber has been of	old and sults in the cor bject is pa bject is pa or in es nditions: clear cu	d that are of a higher sa mparables. art of a Planned stimating Ma Subject ut even thou	ut in distan le price pe l Unit Develop arket Value ct is Appra igh it exists	ment.	his is u . Due t . Due t . Due t	navoidable. o the subject ands. The In This apprai fective date	Comps t's high come ar sal is do of this a	2 and 3 percent	Approa	ed low
The second is a second to be second to be set of the second	PROJECT INFORMATION Legal Name of Project Describe common element Indicated Value by: Sale: Final Reconciliation Th are not applicable. This appraisal is made i hypothetical condition	Its for their smaller a ered to have inferior IFOR PUDs (if applicable Is and recreational facilities s Comparison Approach e Market Data Appr X "as is", or su on that the subject's subject to other Hypoth	e over 12 months icreages which res- functionality than e) The Su b) The Su coach is the superior opach is the superior opach to the following con- timber has been of etical Conditions and/	old and sults in the cor bject is pa of in es nditions: clear cu or Extrao	d that are ou a higher sa mparables. art of a Planned stimating Ma Subject at even thou irdinary. Assum	ut in distan le price pe l Unit Develop arket Value ct is Appra igh it exists oplions as si	ment.	his is u . Due t . Due t . Due t . Due t	navoidable. o the subject ands. The In This apprai fective date attached adder	Comps it's high come ar sal is do of this a da.	2 and 3 percent	Approa	ed low
	PROJECT INFORMATION lands it was conside PROJECT INFORMATION Legal Name of Project Describe common element Indicated Value by: Sale: Final Reconciliation Th are not applicable. This appraisal is made 1 hypothetical condition This report is also Based upon an insper my (our) Opinion of S 265	Its for their smaller a ered to have inferior IFOR PUDs (if applicable Is and recreational facilities s Comparison Approach e Market Data Appr X "as is", or su on that the subject's subject to other Hypoth ction of the subject p the Market Value (or OO	e over 12 months icreages which res- functionality than e) The Su b) The Su c) S 265,00 oach is the superior oach is the superior oach is the following con- timber has been of etical Conditions and/or property, defined Scc other specified values of the section of the section of	old and sults in the cor bject is pa bject is pa or in es nditions: clear cu or Extrao ope of talue type	d that are ou a higher sa mparables. art of a Planned stimating Ma Subject at even thou irdinary Assum Work, Statem e), as defini 11/01/22	ut in distan le price pe i Unit Develop arket Value ct is Appra gh it exists plions as sy bent of Ass ed herein, 2024	ment.	his is u , Due t , Due t , Due t , Due t , , , , , , , , , , , , , , , , , , ,	navoidable. o the subject inds. The In This apprai fective date attached adder Limiting Con roperty that	Comps it's high come ar sal is do of this a da. ditions, a is the s	2 and 3 percent	Approx er the l.	ed low aches Certification: report is:
	PROJECT INFORMATION Legal Name of Project Describe common element Indicated Value by: Sale: Final Reconciliation Th are not applicable. This appraisal is made in hypothetical condition This report is also Based upon an insper my (our) Opinion of 5 265, 6 indicated above, this	Its for their smaller a ered to have inferior (FOR PUDs (if applicable) Is and recreational facilities s Comparison Approach e Market Data Appr a "as is", or su subject to other Hypoth ction of the subject's subject to other Hypoth ction of the subject of the Market Value (or 000 s Opinion of Value is	e over 12 months icreages which res- functionality than e) The Su b) The Su c) S 265,00 ocach is the superiv- ocach is the superiv- ocach is the following con- timber has been of etical Conditions and/or roperty, defined Scor- roperty, defined Scor- other specified var- as of: subject to Hypotheti	old anco sults in the cor bject is pi bject is pi or in es ndftions: clear cu or Extrao ope of 1 sulue typ cal Conc	d that are ou a higher sa mparables. art of a Planned stimating Ma Subjec ut even thou work, Statem e), as defini 11/01/20 ditions and	ut in distan le price pe f Unit Develop arket Value ct is Appra igh it exists plions as si hent of Ass ed herein, 124 r Extraordin	e on va ised "A s as of pecified umption of the	his is u , Due t , Due t , Due t , Due t , , , , , , , , , , , , , , , , , , ,	navoidable. o the subject o the subject o the subject nads. The In This apprai fective date atlached adder Limiting Con roperty that , which is s included in	Comps it's high come ar sal is do of this a da. ditions, a is the s is the effen this cert	2 and 3 percent	Approx er the I. aiser's of this te of this	ed low aches Certifications report is: is appraisa
	PROJECT INFORMATION Legal Name of Project Describe common element Indicated Value by: Sale Final Reconciliation Th are not applicable. This appraisal is made 1 hypothetical condition This report is also Based upon an insper my (our) Opinion of S 265, f indicated above, this A true and complete co	Its for their smaller a ered to have inferior (FOR PUDs (if applicable) Is and recreational facilities a Comparison Approach e Market Data Appr (***********************************	e over 12 months icreages which res- functionality than functionality than e) The Su s \$ 265,00 oach is the superin oject to the following con- timber has been of etical Conditions and/or roperty, defined Scor other specified va as of: subject to Hypotheti inin 15 pages, in	old ancc sults in the cor bject is pri- bject is pri- or in es ndftions: clear cu or Extraoo oppe of 1 up (type) cal Concc cluding e	d that are of a higher sa mparables. art of a Planned stimating Ma Subjec ut even thou work, Statem (11/01/20 ditions and/o exhibits which	ut in distan le price pe i Unit Develop arket Value ct is Appra ugh it exists ptions as sp ent of Ass ed herein, 224 r Extraordin are conside	ment. e on va s as of pecified ary Assa	his is u , Due t , Due t , Due t , , Due t , , , , , , , , , , , , , , , , , , ,	navoidable. o the subject o the subject o the subject ands. The In This apprai fective date attached adder Limiting Con coperty that , which is ns included i part of the re	Comps it's high come ar sal is do of this a da. ditions, a is the st is the effen this rej sout. This rej	2 and 3 percent	Appro- Appro- er the l. aiser's of this e attaci	ed low certification: report is: is appraisa
	PROJECT INFORMATION Legal Name of Project Describe common element Indicated Value by: Sale Final Reconciliation Th are not applicable. This appraisal is made j hypothetical condition This report is also Based upon an inspe- my (our) Opinion of S 265, f indicated abuve, this A true and complete co avoperly understood with	Its for their smaller a ered to have inferior (FOR PUDs (if applicable) Is and recreational facilities a Comparison Approach e Market Data Appr ("as is", or	e over 12 months creages which res- functionality than functionality than e) The Su creation of the superior creation of the superior creatio	old anco sults in the cor bject is pi bject is pi or in es notitions: clear cu or Extraoo palue typ sult typ sult conc cleding e the cor	d that are on a higher sa mparables. art of a Planned stimating Ma Subjec at even thou work, Statem (11/01/20 ditions and/o exhibits which mplete report.	ut in distan le price pe funit Develop arket Value ct is Appra igh it existr plions as sp ent of Ass ed herein, 224 r Extraordim are conside which conta	ment. e on va ised "A s as of pecified umption of the any Asss red an ins the	his is u , Due to , Due to , Due to , Due to , , Due to , , , Due to , , , Due to , , Due to , Due to , Due to , Due to , , Due to , , Due to , Due to , Due to , Due to , Due to , Due to , Due to , , Due to , , , Due to , , Due , , Due to , ,	navoidable. o the subject o the subject o the subject of the subject of the subject of the subject of the subject of the subject of the subje	Comps it's high come ar sal is do of this a da. ditions, a is the st is the effen this rej sout. This rej	2 and 3 percent and Cost and Cost and Appraisal and Appraisal and Appraisal subject of cotive dat port. Se s appraisa X Scope of Scope of Scope of	Approa	ed low aches certifications report is: is appraisa hed addenda may not be
	PROJECT INFORMATION Legal Name of Project: Describe common element Indicated Value by: Sale: Final Reconciliation Th are not applicable. This appraisal is made is hypothetical condition This appraisal is made is hypothetical condition This report is also Based upon an inspe- my (our) Opinion of Sales above, this A true and complete co poperly understood with X Limiting cond/Certi	Its for their smaller a ered to have inferior IFOR PUDs (if applicable is and recreational facilities a Comparison Approach e Market Data Appr Market Data Appr "as is", or usu on that the subject's subject to other Hypoth ction of the subject of the Market Value (or OOD is Opinion of Value is oppy of this report cont out reference to the ini flications Narrativ	e over 12 months icreages which res functionality than functionality than The Su pe) The Su pe)	0 0 0 0 0 0 0 0 0 0 0 0 0 0	d that are of a higher sa mparables. art of a Planned stimating Ma Subjec ut even thou rdinary Assum Work, Statem (11/01/20 ditions and/o exhibits which mplete report. ocation Map(s)	arket Value of Unit Develop arket Value of is Appra igh it exists plions as speed herein, 024 r Extraordin are conside which conta	e on va ised "A s as of becilied umption of the any Ass red an ins the f f	his is u , Due t , Due	navoidable. o the subject o the subject o the subject of the subject of the subject of the subject of the subject of the subject of the subje	Comps it's high come ar sal is do of this a da. ditions, a is the effe n this re sport. This ibits: >	2 and 3 percent and Cost and Cost and Appraisal and Appraisal and Appraisal subject of cotive dat port. Se s appraisa X Scope of Scope of Scope of	Appro- Appro- er the l. aiser's of this e attaci	ed low aches certifications report is: is appraisa hed addenda may not be
	PROJECT INFORMATION lands it was conside PROJECT INFORMATION Legal Name of Project: Describe common element Indicated Value by: Sale Final Reconciliation Th are not applicable. This appraisal is made ? hypothetical condition This report is also Based upon an inspe- my (our) Opinion of Salesed upon an inspe- tion of Salesed upon an inspe- sed upon an	Its for their smaller a ered to have inferior (FOR PUDs (if applicable is and recreational facilities comparison Approach e Market Data Appr ("as is", or	e over 12 months icreages which res functionality than functionality than The Su pe) The Su pe)	0 0 0 0 0 0 0 0 0 0 0 0 0 0	d that are of a higher sa mparables. art of a Planned stimating Ma Subjec at even thou rdinary Assum Work, Statem 11/01/2(ditions and/o exhibits which mplete report. ocation Map(s) ypothetical Cor	ut in distan le price pe lunit Develop arket Value ti unit Develop arket Value ti s Appra igh it exists plions as sp ent of Ass ed herein, D24 r Extraordin are conside which conta utitions	e on va ised "A becified umption of the sary Ass red an ins the f to the f	Accant la Accant la	navoidable. o the subject o the subject o the subject of the subje	Comps it's high come ar sal is do of this a da. ditions, a is the effe n this re sport. This ibits: >	2 and 3 percent and Cost and Cost and Appraisal and Appraisal and Appraisal subject of cotive dat port. Se s appraisa X Scope of Scope of Scope of	Approa	ed low aches certifications report is: is appraisa hed addenda may not be
	PROJECT INFORMATION PROJECT INFORMATION Legal Name of Project Describe common element Indicated Value by: Sale: Final Reconciliation Th are not applicable. This appraisal is made hypothetical condition This report is also Based upon an inspe- my (our) Opinion of Sased u	Its for their smaller a ered to have inferior IFOR PUDs (if applicable is and recreational facilities a Comparison Approach e Market Data Appr Market Data Appr "as is", or usu on that the subject's subject to other Hypoth ction of the subject of the Market Value (or OOD is Opinion of Value is oppy of this report cont out reference to the ini flications Narrativ	e over 12 months icreages which res functionality than functionality than The Su pe) The Su pe)	bject is pi bject	d that are ou a higher sa mparables. art of a Planned stimating Ma Subject at even thou rdinary Assum Work, Statem 11/01/20 ditions and/o exhibits which mplete report. potetical Cor Client Nan	I Unit Develop I I Unit Develop I I Unit Develop I I I I I I I I I I I I I I I I I I I	e on va ment.	incant la acant la acant la as Is". the effinite in the : sumption integral following Flood Ad aycros	navoidable. o the subject o the subject o the subject not subject of the subject	Comps it's high come ar sal is do of this a da. ditions, a is the effe this refer this ref this refer this ref this ref t	2 and 3 percent and Cost and Cost and Appraisal and Appraisal and Appraisal subject of cotive dat port. Se s appraisa X Scope of Scope of Scope of	Approa	ed low certification: report is: is appraisa hed addend; may not be
	PROJECT INFORMATION Legal Name of Project Describe common element Indicated Value by: Sale: Final Reconciliation Th are not applicable. This appraisal is made 1 hypothetical condition This report is also Based upon an inspe- my (our) Opinion of Sassed upon an inspe- Sassed upon an inspe- My (our) Opinion of Sassed	Its for their smaller a ered to have inferior (FOR PUDs (if applicable is and recreational facilities comparison Approach e Market Data Appr ("as is", or	e over 12 months icreages which res functionality than functionality than The Su pe) The Su pe)	bject is pi bject	d that are ou a higher sa mparables. art of a Planned stimating Ma Subjec tt even thou work, Statem (11/01/2C ditions and/o exhibits which molete report, occation Map(s) ypothetical Cor Client Nan kdress: 417	I unit Develop I I Unit Develop I I Unit Develop I I I I I I I I I I I I I I I I I I I	ment.	his is u , Due tr , D	navoidable. o the subject o the subject o the subject not subject not subject fective date attached adder Limiting Con roperty that s included i part of the ra g attached add dendum nary Assumptiv s s, GA 3150	Comps it's high come ar sal is do of this a da. ditions, a is the s is the effen n this re- sport. This inbits: 2 ons	2 and 3 percent and Cost and Cost and Appraisal and Appraisal and Appraisal subject of cotive dat port. Se s appraisa X Scope of Scope of Scope of	Approa	ed low certification report is: is appraisa hed addend may not be
	PROJECT INFORMATION PROJECT INFORMATION Legal Name of Project Describe common element Indicated Value by: Sale: Final Reconciliation Th are not applicable. This appraisal is made hypothetical condition This report is also Based upon an insper- my (our) Opinion of Sased upo	Its for their smaller a ered to have inferior (FOR PUDs (if applicable is and recreational facilities comparison Approach e Market Data Appr ("as is", or	e over 12 months icreages which res functionality than functionality than The Su pe) The Su pe)	bject is pi bject	art of a Planned stimating Ma <u>Subjec</u> at even thou work, Statem (11/01/20 ditions and/20 ditions and/20 ditions which mplete report. ocation Map(s) ypothetical Cor Client Nan ktress: 417 SU	It in distant le price per funit Develop arket Value ct is Appra ugh it exists plions as si pent of Ass ed herein, 124 r Extraordin are conside which conta antitions ne: <u>Citt</u> Pendletor PERVISOF	ment. e on va ised "A s as of becified mumption of the any Ass red an ins the f f y of Wa NY APP	his is u , Due t , Due	navoidable. o the subject o the subject o the subject of the subje	Comps it's high come ar sal is do of this a da. ditions, a is the s is the effen n this re- sport. This inbits: 2 ons	2 and 3 percent and Cost and Cost and Appraisal and Appraisal and Appraisal subject of cotive dat port. Se s appraisa X Scope of Scope of Scope of	Approa	ed low certification report is: is appraisa hed addend may not be
	PROJECT INFORMATION Legal Name of Project Describe common element Indicated Value by: Sale: Final Reconciliation Th are not applicable. This appraisal is made 1 hypothetical condition This report is also Based upon an inspe- my (our) Opinion of Sassed upon an inspe- My (our	Its for their smaller a ered to have inferior (FOR PUDs (if applicable is and recreational facilities comparison Approach e Market Data Appr ("as is", or	e over 12 months icreages which res functionality than functionality than The Su pe) The Su pe)	bject is pi bject	art of a Planned stimating Ma <u>Subjec</u> at even thou work, Statem (11/01/20 ditions and/20 ditions and/20 ditions which mplete report. ocation Map(s) ypothetical Cor Client Nan ktress: 417 SU	I unit Develop I I Unit Develop I I Unit Develop I I I I I I I I I I I I I I I I I I I	ment. e on va ised "A s as of becified mumption of the any Ass red an ins the f f y of Wa NY APP	his is u , Due t , Due	navoidable. o the subject o the subject o the subject of the subje	Comps it's high come ar sal is do of this a da. ditions, a is the s is the effen n this re- sport. This inbits: 2 ons	2 and 3 percent and Cost and Cost and Appraisal and Appraisal and Appraisal subject of cotive dat port. Se s appraisa X Scope of Scope of Scope of	Approa	ed low certification: report is: is appraisa hed addend; may not be
	PROJECT INFORMATION Legal Name of Project Describe common element Indicated Value by: Sale: Final Reconciliation Th are not applicable. This appraisal is made 1 hypothetical condition This report is also Based upon an inspe- my (our) Opinion of Sassed upon an inspe- My (our	Its for their smaller a ered to have inferior (FOR PUDs (if applicable is and recreational facilities comparison Approach e Market Data Appr ("as is", or	e over 12 months icreages which res functionality than functionality than The Su pe) The Su pe)	bject is pi bject	art of a Planned stimating Ma <u>Subjec</u> at even thou work, Statem (11/01/20 ditions and/20 ditions and/20 ditions which mplete report. ocation Map(s) ypothetical Cor Client Nan ktress: 417 SU	It in distant le price per funit Develop arket Value ct is Appra ugh it exists plions as si pent of Ass ed herein, 124 r Extraordin are conside which conta antitions ne: <u>Citt</u> Pendletor PERVISOF	ment. e on va ised "A s as of becified mumption of the any Ass red an ins the f f y of Wa NY APP	his is u , Due t , Due	navoidable. o the subject o the subject o the subject of the subje	Comps it's high come ar sal is do of this a da. ditions, a is the s is the effen n this re- sport. This inbits: 2 ons	2 and 3 percent and Cost and Cost and Appraisal and Appraisal and Appraisal subject of cotive dat port. Se s appraisa X Scope of Scope of Scope of	Appro- aiser's of this the attack of Work work of Work o	ed low certification: report is: is appraisa hed addend; may not be
	PROJECT INFORMATION Legal Name of Project: Describe common element Indicated Value by: Sale: Final Reconciliation Th are not applicable. This appraisal is made to hypothetical condition This appraisal is made to hypothetical condition This report is also Based upon an inspe- my (our) Opinion of Sale 2005, f indicated above, this A true and complete con- poperly understood with X Limiting cond./Certi X Photo Addenda Dient Contact: Marnie Mait: AppRAISER	Its for their smaller a ered to have inferior (FOR PUDs (if applicable is and recreational facilities comparison Approach e Market Data Appr ("as is", or	e over 12 months icreages which res functionality than functionality than The Su pe) The Su pe)	bject is pi bject	art of a Planned stimating Ma <u>Subjec</u> at even thou work, Statem e), as defini 11/01/2C ditions and/o exhibits which mplete report. ocation Map(s) ypothetical Cor Client Nan kdress: 417 SU or (It in distant le price per funit Develop arket Value ct is Appra ugh it exists plions as si pent of Ass ed herein, 124 r Extraordin are conside which conta antitions ne: <u>Citt</u> Pendletor PERVISOF	ment. e on va ised "A s as of becified mumption of the any Ass red an ins the f f y of Wa NY APP	his is u , Due t , Due	navoidable. o the subject o the subject o the subject of the subje	Comps it's high come ar sal is do of this a da. ditions, a is the s is the effen n this re- sport. This inbits: 2 ons	2 and 3 percent and Cost and Cost and Appraisal and Appraisal and Appraisal subject of cotive dat port. Se s appraisa X Scope of Scope of Scope of	Appro- aiser's of this the attack of Work work of Work o	ed low certification: report is: is appraisa hed addenda may not be
	PROJECT INFORMATION lands it was conside PROJECT INFORMATION Legal Name of Project: Describe common element Indicated Value by: Sale Final Reconciliation Th are not applicable. This appraisal is made is hypothetical condition This report is also Based upon an inspe- my (our) Opinion of Sale upon an inspe- se upon an inspe- an an a	Its for their smaller a ered to have inferior (FOR PUDs (if applicable is and recreational facilities comparison Approach e Market Data Appr ("as is", or	e over 12 months icreages which res functionality than if unctionality than e) The Su s 265,00 oach is the superior oach is the superior oach is the superior oach is the following cont timber has been of etical Conditions and/or property, defined Scc other specified va as of: subject to Hypotheti ins 15 pages, in formation contained in e Addendum Map	bject is pi bject	at of a Planned atimating Ma stimating Ma subjective thou rdinary Assum work, Statem 11/01/20 ditions and/o work Statem 11/01/20 ditions and/o cation Map(s) ypothetical Cor Client Nan Kiress: 417 Sup	It in distant le price per funit Develop arket Value ct is Appra ugh it exists plions as sy hernt of Ass ed herein, 124 r Extraordin are conside which conta are conside which conta	e on va ised "A s as of other ary Ass y of Wa y of Wa AISER	his is u , Due t , Due	navoidable. o the subject o the subject o the subject of the subje	Comps it's high come ar sal is do of this a da. ditions, a is the s is the effen n this re- sport. This inbits: 2 ons	2 and 3 percent and Cost and Cost and Appraisal and Appraisal and Appraisal subject of cotive dat port. Se s appraisa X Scope of Scope of Scope of	Appro- aiser's of this the attack of Work work of Work o	ed low certification: report is: is appraisa hed addend; may not be
the set of a structure of the set	PROJECT INFORMATION PROJECT INFORMATION Legal Name of Project Describe common element Indicated Value by: Sale: Final Reconciliation Th are not applicable. This appraisal is made 1 hypothetical condition This report is also Based upon an inspe- my (our) Opinion of Sassed upon an inspe- Multiple opinion o	Its for their smaller a ered to have inferior (FOR PUDs (if applicable) is and recreational facilities s Comparison Approach e Market Data Appr Market Data Appr a market Data Appr a market Data Appr a market Data Appr a subject to other Hypoth toton of the subject's subject to other Hypoth toton of the subject of sophion of Value is oppinon of	e over 12 months icreages which res functionality than if unctionality than e) The Su s \$ 265,00 oach is the superior oach is the superior oach is the superior oach is the following cont timber has been of etical Conditions and/or property, defined Scc other specified va as of: subject to Hypotheti ins 15 pages, in formation contained in e Addendum Map	bject is pi bject	d that are of a higher sa mparables. art of a Planned stimating Ma Subjec at even thou rdinary Assum Work, Statem Work, Statem Work, Statem 11/01/2(ditions and/o exhibits which molete report. ocation Map(s) ypothetical Cor Client Nan Kiress: 417 SU or (Sup	I Unit Develop I I I I I I I I I I I I I I I I I I I	e on va ised "A s as of other ary Ass y of Wa y of Wa AISER	his is u , Due t , Due	navoidable. o the subject o the subject o the subject of the subje	Comps it's high come ar sal is do of this a da. ditions, a is the s is the effen n this re- sport. This inbits: 2 ons	2 and 3 percent and Cost and Cost and Appraisal and Appraisal and Appraisal subject of cotive dat port. Se s appraisa X Scope of Scope of Scope of	Appro- aiser's of this the attack of Work work of Work o	ed low certification: report is: is appraisa hed addend; may not be
	PROJECT INFORMATION Legal Name of Project Describe common element Indicated Value by: Sale Final Reconciliation The are not applicable. This appraisal is made 1 hypothetical condition This report is also Based upon an inspe- my (our) Opinion of S 265, 1 indicated above, this A true and complete co properly understood with X Limiting cond./Certi X Photo Addenda Dient Contact: Marnie Marris Antaria anti- tempany: Rollins anti- properly 285-144	Its for their smaller a ered to have inferior (FOR PUDs (if applicable) Is and recreational facilities a Comparison Approach e Market Data Approach e Market Data Approach e Market Data Approach win that the subject's subject to other Hypoth ction of the subject's subject to other Hypoth ction of Value is opp of this report cont bout reference to the ini fications Narrativ Parcel 1 a M. Jackson	e over 12 months creages which res functionality than functionality than e) The Su s 265,00 oach is the superior oach is the superior oach is the superior oach is the following con- timber has been of etical Conditions and/or roperty, defined Sc other specified va- as of: subject to Hypotheti ins 15 pages, in ormation contained in re Addendum Map I Service, LLC	bject is pi bject	d that are of a higher sa mparables. art of a Planned stimating Ma Subjec at even thou rdinary Assum Work, Statem Work, Statem Work, Statem 11/01/2(ditions and/o exhibits which molete report. ocation Map(s) ypothetical Cor Client Nan Kiress: 417 SU or (Sup	I unit Develop I I I I I I I I I I I I I I I I I I I	e on va ised "A s as of other ary Ass y of Wa y of Wa AISER	his is u , Due t , Due	navoidable. o the subject o the subject o the subject of the subject of the subject of the subject fective date attached adder Limiting Con roperty that is included i part of the ra g attached adder Limiting Con roperty that is included i part of the ra g attached adder dendum nary Assumptia s s. GA 3150 R (if requir licable)	Comps it's high come ar sal is do of this a da. ditions, a is the s is the effen n this re- sport. This inbits: 2 ons	2 and 3 percent and Cost and Cost and Appraisal and Appraisal and Appraisal subject of cotive dat port. Se s appraisa X Scope of Scope of Scope of	Appro- aiser's of this the attack of Work work of Work o	ed low certification: report is: is appraisa hed addend; may not be
	PROJECT INFORMATION Legal Name of Project: Describe common element Indicated Value by: Sale: Final Reconciliation The are not applicable. This appraisal is made 1 hypothetical condition This report is also Based upon an inspec my (our) Opinion of S 265, f indicated above, this A true and complete con properly understood with X Limiting cond./Certi X Photo Addenda Dient Contact: Marrie Company: Rollins an Phone: (912) 285-140 Company: Rollins an Phone: (912) 285-140 Company: Rollins an Phone: (912) 285-140 Company: Rollins an Phone: (912) 285-140 Company: Rolling and Phone: (912) 285-140 Company: Rolling	Its for their smaller a ered to have inferior (FOR PUDs (if applicable) Is and recreational facilities s Comparison Approach e Market Data Approach e Market Data Approach e Market Data Approach win that the subject's subject to other Hypoth ction of Value is opy of this report cont out reference to the ini fications Narrativ Parcel 1 a M. Jackson	e over 12 months creages which res functionality than functionality than e) The Su s 265,00 oach is the superior oach is the superior oach is the superior oach is the following con- timber has been of etical Conditions and/or roperty, defined Sc other specified va- as of: subject to Hypotheti ins 15 pages, in ormation contained in re Addendum Map I Service, LLC	bject is pi bject	art of a Planned attimating Ma stimating Ma stimating Ma stimating Ma subject att even thou rdinary Assum Work, Statem (11/01/2C ditions and/o exhibits which mplete report. ocation Map(S) ypothetical Cor Client Nan Korss: 417 Sup Co-f Corr	It in distant le price pe funit Develop arket Value ct is Appra ugh it exists plions as si pent of Ass ed herein, 224 r Extraordin are conside which conta attions ne: <u>Cith</u> PenCletor PeRVISOF CO-APPR/ appraiser Nam pany: ne:	e on va ised "A s as of other ary Ass y of Wa y of Wa AISER	his is u , Due t , Due	navoidable. o the subject o the subject o the subject of the subject of the subject of the subject fective date attached adder Limiting Con roperty that is included i part of the ra g attached adder Limiting Con roperty that is included i part of the ra g attached adder dendum nary Assumptia s s. GA 3150 R (if requir licable)	Comps it's high come ar sal is do of this a da. ditions, a is the effen this re- sport. This bibls: 2 ons	2 and 3 percent and Cost and Cost and Appraisal and Appraisal and Appraisal subject of cotive dat port. Se s appraisa X Scope of Scope of Scope of	Appro- aiser's of this the attack of Work work of Work o	ed low certification: report is: is appraisa hed addend; may not be
	PROJECT INFORMATION Legal Name of Project: Describe common element Indicated Value by: Sale: Final Reconciliation The are not applicable. This appraisal is made to hypothetical condition This appraisal is made to hypothetical condition This report is also Based upon an insper- my (our) Opinion of Sales above, this A true and complete or voperly understood with X Limiting cond./Certi X Photo Addenda Dient Contact: Marmie Mail: Appraiser Name: Mar Company: Rollins an Phone: (912) 285-140 Mail: brent@Rollins. Date of Report (Signature):	Its for their smaller a ered to have inferior (FOR PUDs (if applicable) Is and recreational facilities s Comparison Approach e Market Data Approach e Market Data Approach e Market Data Approach win that the subject's subject to other Hypoth ction of Value is opy of this report cont out reference to the ini fications Narrativ Parcel 1 a M. Jackson	e over 12 months creages which res functionality than functionality than e) The Su s 265,00 oach is the superior oach is the superior oach is the superior oach is the following con- timber has been of etical Conditions and/or roperty, defined Sc other specified va- as of: subject to Hypotheti ins 15 pages, in ormation contained in re Addendum Map I Service, LLC	bject is pi bject	art of a Planned atimating Ma stimating Ma stimating Ma stimating Ma subject at even thou work, Statem (11/01/20 ditions and/o exhibits which mplete report, ocation Map(s) ypothetical Cor Client Nan ktress: 417 SU Sup Co-f Corf Corf Corf Corf Corf Corf Corf Cor	It in distant le price pe funit Develop arket Value ct is Appra ugh it exists plions as si pent of Ass ed herein, 224 r Extraordin are conside which conta attions ne: <u>Cith</u> PenCletor PeRVISOF CO-APPR/ appraiser Nam pany: ne:	ment.	his is u , Due t , Due	navoidable. o the subject o the subject o the subject of the subject of the subject of the subject fective date attached adder Limiting Con roperty that is included i part of the ra g attached adder Limiting Con roperty that is included i part of the ra g attached adder dendum nary Assumptia s s. GA 3150 R (if requir licable)	Comps it's high come ar sal is do of this a da. ditions, a is the effen this re- sport. This bibls: 2 ons	2 and 3 percent and Cost and Cost and Appraisal and Appraisal and Appraisal subject of cotive dat port. Se s appraisa X Scope of Scope of Scope of	Appro- aiser's of this the attack of Work work of Work o	ed low certification: report is: is appraisa hed addenda may not be
	PROJECT INFORMATION Legal Name of Project: Describe common element Indicated Value by: Sale: Final Reconciliation The are not applicable. This appraisal is made 1 hypothetical condition This report is also Based upon an inspec my (our) Opinion of S 265, f indicated above, this A true and complete con properly understood with X Limiting cond./Certi X Photo Addenda Dient Contact: Marrie Company: Rollins an Phone: (912) 285-140 Company: Rollins an Phone: (912) 285-140 Company: Rollins an Phone: (912) 285-140 Company: Rollins an Phone: (912) 285-140 Company: Rolling and Phone: (912) 285-140 Company: Rolling	Its for their smaller a ered to have inferior (FOR PUDs (if applicable) Is and recreational facilities a Comparison Approach e Market Data Approach e Market Data Approach e Market Data Approach (a market) (a market) (a market) (b market) (a market) (c)	e over 12 months icreages which res functionality than functionality than e) The Su s 265,00 oach is the superin occurs the following con- timber has been of etical Conditions and/or roperty, defined Soc roperty, defined Soc roperty, defined Soc is 15 pages, in formation contained in e Addendum Map	bject is pi bject	at of a Planned atimating Ma at of a Planned atimating Ma subjec	I unit Develop I unit	e on va ment. ised "A s as of pecified umption of the ary Ass red an ins the f f grature) ter grature)	his is u , Due t , Due	navoidable. o the subject o the subject o the subject of the subject of the subject of the subject fective date attached adder Limiting Con roperty that is included i part of the ra g attached adder Limiting Con roperty that is included i part of the ra g attached adder dendum nary Assumptia s s. GA 3150 R (if requir licable)	Comps it's high come ar sal is do of this a da. ditions, a is the effen this re- sport. This bibls: 2 ons	2 and 3 percent and Cost and Cost and Appraisal and Appraisal and Appraisal subject of cotive dat port. Se s appraisa X Scope of Scope of Scope of	Appro- aiser's of this the attack of Work work of Work o	ed low aches certifications report is: nis appraisa addenda may not be
	PROJECT INFORMATION Legal Name of Project Describe common element Indicated Value by: Sale: Final Reconciliation Th are not applicable. This appraisal is made 1 hypothetical condition This report is also Based upon an inspe- my (our) Opinion of Sassed upon an inspe- Multicated above, this Sassed upon an inspe- Sassed up	Its for their smaller a ered to have inferior (FOR PUDs (if applicable) is and recreational facilities s Comparison Approach e Market Data Approach e Market Data Approach e Market Data Approach win that the subject's subject to other Hypoth ction of the subject of the Market Value (or 000 5 Opinion of Value is oppi of this report cont is oppinon of Value is oppinon of Value i	e over 12 months icreages which res functionality than functionality than e) The Su s 265,00 oach is the superin occurs the following con- timber has been of etical Conditions and/or roperty, defined Soc roperty, defined Soc roperty, defined Soc is 15 pages, in formation contained in e Addendum Map	old anc sults in the cor bject is pri- bject is pri- or in es ndtions: clear cu or Extrao ope of 1 ope	d that are ou a higher sa mparables. art of a Planned stimating Ma Subject at even thou rdinary Assum Work, Statem 11/01/22 ditions and/o exhibits which mplete report. Client Nan diress: 417 Client Nan diress: 417 Sup Corf Corf Corf Phon E-M, Date GA	I unit Develop I unit Develop	e on va ment. ised "A s as of pecified umption of the ary Ass red an ins the f f grature) ter grature)	his is u , Due t , Due	navoidable. o the subject o the subject o the subject of the subject of the subject of the subject fective date attached adder Limiting Con roperty that is included i part of the ra g attached adder Limiting Con roperty that is included i part of the ra g attached adder dendum nary Assumptia s s. GA 3150 R (if requir licable)	Comps it's high come ar sal is do of this a da. ditions, a is the effen this re- sport. This bibls: 2 ons	2 and 3 percent and Cost and Cost and Appraisal and Appraisal and Appraisal subject of cotive dat port. Se s appraisa X Scope of Scope of Scope of	Appro- age of Appro- er the l. aiser's f this te of this te of this report of Work nal Sales	ed low aches certifications report is: nis appraisat may not be ;
	PROJECT INFORMATION Legal Name of Project: Describe common element Indicated Value by: Sale Final Reconciliation Th are not applicable. This appraisal is made is hypothetical condition This appraisal is made is hypothetical condition This report is also Based upon an inspe- my (our) Opinion of Salesed upon an inspe- my (our) Opinion of A true and complete co- vaperly understood with X Limiting cond./Certi X Photo Addenda Dient Contact: Marmic Mail: Appraiser Name: Mar- Company: Rollins an Phone: (912) 285-140 Mail: brent@rollins- bate of Report (Signature): icense or Certification #:	Its for their smaller a ered to have inferior IFOR PUDs (if applicable is and recreational facilities comparison Approach e Market Data Appr a market Value of the Market Value of the Market Value of the Market Value of the Market Value of the Market V	e over 12 months icreages which res functionality than functionality than e) The Su s 265,00 oach is the superin occurs the following con- timber has been of etical Conditions and/or roperty, defined Soc roperty, defined Soc roperty, defined Soc is 15 pages, in formation contained in e Addendum Map	old anc sults in the cor bject is pri- bject is pri- or in es ndtions: clear cu or Extrao ope of 1 ope	art of a Planned attimating Ma stimating Ma stimating Ma stimating Ma subject att even thou rdinary Assum Work, Statem (11/01/2C ditions and/o exhibits which molete report. ocation Map(S) ypothetical Cor Client Nan kdress: 417 Sup or (Sup Co-f Corn Phon Phon E-Ma Data Data Desi	I unit Develop I Extraordin are conside which conta I extraordin I extraord	ment. e on va ised "A s as of mins the f to the ment. ary Ass red an mins the f to the ary Ass red an ary Ass red ary Ass red	integral following integral following followin	navoidable. o the subject o the subject o the subject of the subject of the subject of the subject fective date attached adder Limiting Con roperty that is included i part of the ra g attached adder Limiting Con roperty that is included i part of the ra g attached adder dendum nary Assumptis s s. GA 3150 FR (if requir licable)	Comps it's high come ar sal is do of this a da. ditions, a is the effen this re- sport. This bibls: 2 ons	2 and 3 percent and Cost and Cost and Appraisal and Appraisal and Appraisal subject of cotive dat port. Se s appraisa X Scope of Scope of Scope of	Appro- age of Appro- er the l. aiser's f this te of this te of this report of Work nal Sales	ed low aches certifications report is: nis appraisa hed addenda may not be
	PROJECT INFORMATION Legal Name of Project Describe common element Indicated Value by: Sale: Final Reconciliation Th are not applicable. This appraisal is made 1 hypothetical condition This report is also Based upon an inspe- my (our) Opinion of Sassed upon an inspe- Multicated above, this Sassed upon an inspe- Sassed up	Its for their smaller a ered to have inferior IFOR PUDs (if applicable is and recreational facilities comparison Approach e Market Data Appr a market Value of the Market Value of the Market Value of the Market Value of the Market Value of the Market V	e over 12 months icreages which res functionality than e) The Su s 265,00 oach is the superior oach is the superior oach is the superior object to the following con- timber has been of etical Conditions and/or roperty, defined Scr other specified va- as of: subject to Hypotheti ins 15 pages, in ormation contained in re Addendum Map I Service, LLC x	old anc sults in the cor bject is pi bject is pi or in es nditions: clear cu or Extraoo ope of 1 slue typ cal Conc cluding e the cor State: Ad	art of a Planned atimating Ma art of a Planned stimating Ma stimating	I unit Develop I unit	ment. e on va ised "A s as of becified mumption of the ary Ass red an ised "A s as of pecified with the s as of the s as of the mumption of the ary Ass red an ised "A s as of the s as of the the the the the the the the	his is u , Due t , Due	navoidable. o the subject o the subject o the subject of the subject of the subject of the subject fective date attached adder Limiting Con roperty that is included i part of the ra g attached adder Limiting Con roperty that is included i part of the ra g attached adder dendum nary Assumptis s s. GA 3150 FR (if requir licable)	Comps it's high come ar sal is do of this a da. ditions, a is the sis is the effe n this re- port. This mbits: 2 ons 1 ed)	2 and 3 percent and Cost and Cost and Appraisal and Appraisal and Appraisal subject of cotive dat port. Se s appraisa X Scope of Scope of Scope of	Approx Approx er the l. aiser's of this te of this te of twork aiser's Sta	ed low aches Certification report is: is appraisa hed addend may not be

ertifications & Definitions			File No.: L240902L/B
Property Address: 36.29 Acres N Augusta Ave	1.12	City: Waycross	State: GA Zip Code: 31503
Client: City of Waycross Appraiser: Marvin Brent Hopkins	Address: Address:	417 Pendleton St, Waycross, 406 Tebeau St, Waycross, G	
APPRAISER'S CERTIFICATION	Address.	406 Tebeau St, Waycross, G	A 31501-3652
I certify that, to the best of my knowledge and belief:			
- The statements of fact contained in this report are t	true and corre	ct.	
- The credibility of this report, for the stated use by t	he stated use	r(s), of the reported analyses,	opinions, and conclusions are limited only
by the reported assumptions and limiting conditions	, and are my p	personal, impartial, and unbias	sed professional analyses, opinions, and
conclusions.			
- I have no present or prospective interest in the prop	perty that is th	ie subject of this report and no	o personal interest with respect to the partie
involved.			
- Unless otherwise indicated, I have performed no se			
subject of this report within the three-year period im - I have no bias with respect to the property that is the			
- My engagement in this assignment was not conting			
 My compensation for completing this assignment i 			
direction in value that favors the cause of the client,			
of a subsequent event directly related to the intended			
 My analyses, opinions, and conclusions were deve 			n conformity with the Uniform Standards of
Professional Appraisal Practice that were in effect at			
 I did not base, either partially or completely, my and 			
sex, handicap, familial status, or national origin of ei			of the subject property, or of the present
owners or occupants of the properties in the vicinity			
 Unless otherwise indicated, I have made a persona 			
 Unless otherwise indicated, no one provided signif 	licant real pro	perty appraisal assistance to t	me person(s) signing this certification.
Additional Certifications:			
Additional certifications.			
DEFINITION OF MARKET VALUE *:			
Market value means the most probable price which a	a property sho	uld bring in a competitive and	open market under all conditions requisite
Market value means the most probable price which a to a fair sale, the buyer and seller each acting pruder	ntly and knowl	edgeably, and assuming the p	price is not affected by undue stimulus.
Market value means the most probable price which a to a fair sale, the buyer and seller each acting pruder Implicit in this definition is the consummation of a sa	ntly and knowl	edgeably, and assuming the p	price is not affected by undue stimulus.
Market value means the most probable price which a to a fair sale, the buyer and seller each acting pruder Implicit in this definition is the consummation of a sa whereby:	ntly and knowl	edgeably, and assuming the p	price is not affected by undue stimulus.
Market value means the most probable price which a to a fair sale, the buyer and seller each acting pruder Implicit in this definition is the consummation of a sa whereby: 1. Buyer and seller are typically motivated;	ntly and knowl ale as of a spe	edgeably, and assuming the p cified date and the passing of	price is not affected by undue stimulus. title from seller to buyer under conditions
Market value means the most probable price which a to a fair sale, the buyer and seller each acting pruder Implicit in this definition is the consummation of a sa whereby: 1. Buyer and seller are typically motivated; 2. Both parties are well informed or well advised and	ntly and knowl ale as of a spe acting in wha	edgeably, and assuming the p cified date and the passing of	price is not affected by undue stimulus. title from seller to buyer under conditions
Market value means the most probable price which a to a fair sale, the buyer and seller each acting pruder Implicit in this definition is the consummation of a sa whereby: 1. Buyer and seller are typically motivated; 2. Both parties are well informed or well advised and 3. A reasonable time is allowed for exposure in the o	ntly and knowl ale as of a spe acting in wha pen market;	edgeably, and assuming the p cified date and the passing of t they consider their own best	rrice is not affected by undue stimulus. title from seller to buyer under conditions interests;
Market value means the most probable price which a to a fair sale, the buyer and seller each acting pruder Implicit in this definition is the consummation of a sa whereby: 1. Buyer and seller are typically motivated; 2. Both parties are well informed or well advised and 3. A reasonable time is allowed for exposure in the o 4. Payment is made in terms of cash in U.S. dollars o	ntly and knowl ale as of a spe acting in wha pen market; or in terms of f	edgeably, and assuming the p cified date and the passing of t they consider their own best inancial arrangements compa	price is not affected by undue stimulus. title from seller to buyer under conditions i interests; rable thereto; and
Market value means the most probable price which a to a fair sale, the buyer and seller each acting pruder Implicit in this definition is the consummation of a sa whereby: 1. Buyer and seller are typically motivated; 2. Both parties are well informed or well advised and 3. A reasonable time is allowed for exposure in the o 4. Payment is made in terms of cash in U.S. dollars o 5. The price represents the normal consideration for	ntly and knowl ale as of a spe acting in wha pen market; or in terms of f	edgeably, and assuming the p cified date and the passing of t they consider their own best inancial arrangements compa	price is not affected by undue stimulus. title from seller to buyer under conditions i interests; rable thereto; and
Market value means the most probable price which a to a fair sale, the buyer and seller each acting pruder Implicit in this definition is the consummation of a sa whereby: 1. Buyer and seller are typically motivated; 2. Both parties are well informed or well advised and 3. A reasonable time is allowed for exposure in the o 4. Payment is made in terms of cash in U.S. dollars o 5. The price represents the normal consideration for granted by anyone associated with the sale.	ntly and knowl ale as of a spe acting in wha pen market; or in terms of f the property s	edgeably, and assuming the p cified date and the passing of t they consider their own best inancial arrangements compa sold unaffected by special or c	orice is not affected by undue stimulus. title from seller to buyer under conditions t interests; rable thereto; and preative financing or sales concessions
Market value means the most probable price which a to a fair sale, the buyer and seller each acting pruder Implicit in this definition is the consummation of a sa whereby: 1. Buyer and seller are typically motivated; 2. Both parties are well informed or well advised and 3. A reasonable time is allowed for exposure in the o 4. Payment is made in terms of cash in U.S. dollars o 5. The price represents the normal consideration for granted by anyone associated with the sale.	atly and knowl ale as of a spe acting in wha pen market; or in terms of f the property s deral regulato	edgeably, and assuming the p cified date and the passing of t they consider their own best inancial arrangements compa sold unaffected by special or c ry agencies pursuant to Title)	rice is not affected by undue stimulus. title from seller to buyer under conditions i interests; rable thereto; and creative financing or sales concessions KI of the Financial Institutions
Market value means the most probable price which a to a fair sale, the buyer and seller each acting pruder Implicit in this definition is the consummation of a sa whereby: 1. Buyer and seller are typically motivated; 2. Both parties are well informed or well advised and 3. A reasonable time is allowed for exposure in the o 4. Payment is made in terms of cash in U.S. dollars o 5. The price represents the normal consideration for granted by anyone associated with the sale. * This definition is from regulations published by fea Reform, Recovery, and Enforcement Act (FIRREA) of	atly and knowl ale as of a spe acting in wha pen market; or in terms of f the property s deral regulato f 1989 betwee	edgeably, and assuming the p cified date and the passing of t they consider their own best inancial arrangements compa sold unaffected by special or o ry agencies pursuant to Title) n July 5, 1990, and August 24,	price is not affected by undue stimulus. title from seller to buyer under conditions i interests; rable thereto; and preative financing or sales concessions (I of the Financial Institutions 1990, by the Federal Reserve System
Market value means the most probable price which a to a fair sale, the buyer and seller each acting pruder Implicit in this definition is the consummation of a sa whereby: 1. Buyer and seller are typically motivated; 2. Both parties are well informed or well advised and 3. A reasonable time is allowed for exposure in the o 4. Payment is made in terms of cash in U.S. dollars o 5. The price represents the normal consideration for granted by anyone associated with the sale. * This definition is from regulations published by fea Reform, Recovery, and Enforcement Act (FIRREA) of (FRS), National Credit Union Administration (NCUA).	acting in wha acting in wha pen market; or in terms of f the property s deral regulato f 1989 betwee Federal Depo	edgeably, and assuming the p cified date and the passing of t they consider their own best inancial arrangements compa sold unaffected by special or c ry agencies pursuant to Title) n July 5, 1990, and August 24, sit Insurance Corporation (FD	price is not affected by undue stimulus. title from seller to buyer under conditions i interests; rable thereto; and preative financing or sales concessions (I of the Financial Institutions 1990, by the Federal Reserve System 100, the Office of Thrift Supervision (OTS).
Market value means the most probable price which a to a fair sale, the buyer and seller each acting pruder implicit in this definition is the consummation of a sa whereby: 1. Buyer and seller are typically motivated; 2. Both parties are well informed or well advised and 3. A reasonable time is allowed for exposure in the o 4. Payment is made in terms of cash in U.S. dollars o 5. The price represents the normal consideration for granted by anyone associated with the sale. * This definition is from regulations published by fee Reform, Recovery, and Enforcement Act (FIRREA) of (FRS), National Credit Union Administration (NCUA), and the Office of Comptroller of the Currency (OCC).	atly and knowl ale as of a spe acting in wha pen market; or in terms of f the property s deral regulato f 1989 betwee Federal Depo This definitior	edgeably, and assuming the p cified date and the passing of t they consider their own best inancial arrangements compa sold unaffected by special or or ry agencies pursuant to Title) n July 5, 1990, and August 24, sit Insurance Corporation (FD n is also referenced in regulati	orice is not affected by undue stimulus. title from seller to buyer under conditions i interests; rable thereto; and creative financing or sales concessions (I of the Financial Institutions 1990, by the Federal Reserve System IIC), the Office of Thrift Supervision (OTS), ons jointly published by the OCC, OTS,
Market value means the most probable price which a to a fair sale, the buyer and seller each acting pruder implicit in this definition is the consummation of a sa whereby: 1. Buyer and seller are typically motivated; 2. Both parties are well informed or well advised and 3. A reasonable time is allowed for exposure in the or 4. Payment is made in terms of cash in U.S. dollars or 5. The price represents the normal consideration for granted by anyone associated with the sale. * This definition is from regulations published by feer Reform, Recovery, and Enforcement Act (FIRREA) of (FRS), National Credit Union Administration (NCUA), and the Office of Comptroller of the Currency (OCC). FRS, and FDIC on June 7, 1994, and in the Interagence	atly and knowl ale as of a spe acting in wha pen market; or in terms of f the property s deral regulato f 1989 betwee Federal Depo This definitior	edgeably, and assuming the p cified date and the passing of t they consider their own best inancial arrangements compa sold unaffected by special or or ry agencies pursuant to Title) n July 5, 1990, and August 24, sit Insurance Corporation (FD n is also referenced in regulation and Evaluation Guidelines, data	orice is not affected by undue stimulus. title from seller to buyer under conditions i interests; rable thereto; and creative financing or sales concessions (I of the Financial Institutions 1990, by the Federal Reserve System IIC), the Office of Thrift Supervision (OTS), ons jointly published by the OCC, OTS, ed October 27, 1994.
Market value means the most probable price which a to a fair sale, the buyer and seller each acting pruder implicit in this definition is the consummation of a sa whereby: 1. Buyer and seller are typically motivated; 2. Both parties are well informed or well advised and 3. A reasonable time is allowed for exposure in the or 4. Payment is made in terms of cash in U.S. dollars or 5. The price represents the normal consideration for 5. The price represents the normal consideration for 7. This definition is from regulations published by fer Reform, Recovery, and Enforcement Act (FIRREA) of (FRS), National Credit Union Administration (NCUA), and the Office of Comptroller of the Currency (OCC). FRS, and FDIC on June 7, 1994, and in the Interagence Client Contact: Marmie M. Jackson	atly and knowl ale as of a spe acting in wha pen market; or in terms of f the property s deral regulato f 1989 betwee Federal Depo This definitior	edgeably, and assuming the p cified date and the passing of t they consider their own best inancial arrangements compa sold unaffected by special or o ry agencies pursuant to Title) n July 5, 1990, and August 24, sit Insurance Corporation (FD is also referenced in regulati in d Evaluation Guidelines, dat Client Name: City of Wayor	price is not affected by undue stimulus. title from seller to buyer under conditions t interests; rable thereto; and creative financing or sales concessions (I of the Financial Institutions 1990, by the Federal Reserve System IIC), the Office of Thrift Supervision (0TS), ons jointly published by the OCC, 0TS, ed October 27, 1994.
Market value means the most probable price which a to a fair sale, the buyer and seller each acting pruder implicit in this definition is the consummation of a sa whereby: 1. Buyer and seller are typically motivated; 2. Both parties are well informed or well advised and 3. A reasonable time is allowed for exposure in the o 4. Payment is made in terms of cash in U.S. dollars o 5. The price represents the normal consideration for granted by anyone associated with the sale. * This definition is from regulations published by fec Reform, Recovery, and Enforcement Act (FIRREA) of (FRS), National Credit Union Administration (NCUA), and the Office of Comptroller of the Currency (OCC). FRS, and FDIC on June 7, 1994, and in the Interagend Mail:	atly and knowl ale as of a spe acting in wha pen market; or in terms of f the property s deral regulato f 1989 betwee Federal Depo This definitior cy Appraisal a	edgeably, and assuming the p cified date and the passing of t they consider their own best inancial arrangements compa sold unaffected by special or o ry agencies pursuant to Title) n July 5, 1990, and August 24, sit Insurance Corporation (FD is also referenced in regulati nd Evaluation Guidelines, datu Client Name: City of Wayer iss: _417 Pendleton St, Wayc	price is not affected by undue stimulus. title from seller to buyer under conditions t interests; rable thereto; and creative financing or sales concessions (I of the Financial Institutions 1990, by the Federal Reserve System IIC), the Office of Thrift Supervision (0TS), ons jointly published by the OCC, 0TS, ed October 27, 1994. Toss ross, GA 31501
Market value means the most probable price which a to a fair sale, the buyer and seller each acting pruder Implicit in this definition is the consummation of a sa whereby: 1. Buyer and seller are typically motivated; 2. Both parties are well informed or well advised and 3. A reasonable time is allowed for exposure in the o 4. Payment is made in terms of cash in U.S. dollars o 5. The price represents the normal consideration for granted by anyone associated with the sale. * This definition is from regulations published by fec Reform, Recovery, and Enforcement Act (FIRREA) of (FRS), National Credit Union Administration (NCUA), and the Office of Comptroller of the Currency (OCC). FRS, and FDIC on June 7, 1994, and in the Interagence Enter Contact: Mamie M. Jackson Enter Market Selfond Selfond Selfond Selfond Selfond Selfond Market Market Market Market Selfond Sel	atly and knowl ale as of a spe acting in wha pen market; or in terms of f the property s deral regulato f 1989 betwee Federal Depo This definitior cy Appraisal a	edgeably, and assuming the p cified date and the passing of t they consider their own best inancial arrangements compa sold unaffected by special or o ry agencies pursuant to Title) n July 5, 1990, and August 24, sit Insurance Corporation (FD is also referenced in regulati in d Evaluation Guidelines, dat Client Name: City of Wayor	price is not affected by undue stimulus. title from seller to buyer under conditions t interests; rable thereto; and creative financing or sales concessions (I of the Financial Institutions 1990, by the Federal Reserve System IIC), the Office of Thrift Supervision (OTS), ons jointly published by the OCC, OTS, ed October 27, 1994. Toss Gas 31501 ISER (if required)
Market value means the most probable price which a to a fair sale, the buyer and seller each acting pruder Implicit in this definition is the consummation of a sa whereby: 1. Buyer and seller are typically motivated; 2. Both parties are well informed or well advised and 3. A reasonable time is allowed for exposure in the or 4. Payment is made in terms of cash in U.S. dollars or 5. The price represents the normal consideration for granted by anyone associated with the sale. * This definition is from regulations published by feet Reform, Recovery, and Enforcement Act (FIRREA) of (FRS), National Credit Union Administration (NCUA), and the Office of Comptroller of the Currency (OCC). FRS, and FDIC on June 7, 1994, and in the Interagence	atly and knowl ale as of a spe acting in wha pen market; or in terms of f the property s deral regulato f 1989 betwee Federal Depo This definitior cy Appraisal a	edgeably, and assuming the p cified date and the passing of t they consider their own best inancial arrangements compa sold unaffected by special or o ry agencies pursuant to Title) n July 5, 1990, and August 24, sit Insurance Corporation (FD i is also referenced in regulati <u>nd Evaluation Guidelines, dational client</u> , and <u>Client Name: City of Wayor</u> <u>SUPERVISORY APPRAL</u>	price is not affected by undue stimulus. title from seller to buyer under conditions t interests; rable thereto; and creative financing or sales concessions (I of the Financial Institutions 1990, by the Federal Reserve System IIC), the Office of Thrift Supervision (OTS), ons jointly published by the OCC, OTS, ed October 27, 1994. Toss Gas 31501 ISER (if required)
Market value means the most probable price which a to a fair sale, the buyer and seller each acting pruder Implicit in this definition is the consummation of a sa whereby: 1. Buyer and seller are typically motivated; 2. Both parties are well informed or well advised and 3. A reasonable time is allowed for exposure in the o 4. Payment is made in terms of cash in U.S. dollars o 5. The price represents the normal consideration for granted by anyone associated with the sale. * This definition is from regulations published by fec Reform, Recovery, and Enforcement Act (FIRREA) of (FRS), National Credit Union Administration (NCUA), and the Office of Comptroller of the Currency (OCC). FRS, and FDIC on June 7, 1994, and in the Interagence Enter Contact: Mamie M. Jackson Enter Market Selfond Selfond Selfond Selfond Selfond Selfond Market Market Market Market Selfond Sel	atly and knowl ale as of a spe acting in wha pen market; or in terms of f the property s deral regulato f 1989 betwee Federal Depo This definitior cy Appraisal a	edgeably, and assuming the p cified date and the passing of t they consider their own best inancial arrangements compa sold unaffected by special or o ry agencies pursuant to Title) n July 5, 1990, and August 24, sit Insurance Corporation (FD i is also referenced in regulati <u>nd Evaluation Guidelines, dational client</u> , and <u>Client Name: City of Wayor</u> <u>SUPERVISORY APPRAL</u>	price is not affected by undue stimulus. title from seller to buyer under conditions t interests; rable thereto; and creative financing or sales concessions (I of the Financial Institutions 1990, by the Federal Reserve System IIC), the Office of Thrift Supervision (OTS), ons jointly published by the OCC, OTS, ed October 27, 1994. Toss Gas 31501 ISER (if required)
Market value means the most probable price which a to a fair sale, the buyer and seller each acting pruder implicit in this definition is the consummation of a sa whereby: 1. Buyer and seller are typically motivated; 2. Both parties are well informed or well advised and 3. A reasonable time is allowed for exposure in the o 4. Payment is made in terms of cash in U.S. dollars o 5. The price represents the normal consideration for granted by anyone associated with the sale. * This definition is from regulations published by fec Reform, Recovery, and Enforcement Act (FIRREA) of (FRS), National Credit Union Administration (NCUA), and the Office of Comptroller of the Currency (OCC). FRS, and FDIC on June 7, 1994, and in the Interagend Mail:	atly and knowl ale as of a spe acting in wha pen market; or in terms of f the property s deral regulato f 1989 betwee Federal Depo This definitior cy Appraisal a	edgeably, and assuming the p cified date and the passing of t they consider their own best inancial arrangements compa sold unaffected by special or o ry agencies pursuant to Title) n July 5, 1990, and August 24, sit Insurance Corporation (FD i is also referenced in regulati <u>nd Evaluation Guidelines, dational client</u> , and <u>Client Name: City of Wayor</u> <u>SUPERVISORY APPRAL</u>	price is not affected by undue stimulus. title from seller to buyer under conditions t interests; rable thereto; and creative financing or sales concessions (I of the Financial Institutions 1990, by the Federal Reserve System IIC), the Office of Thrift Supervision (OTS), ons jointly published by the OCC, OTS, ed October 27, 1994. Toss Gas 31501 ISER (if required)
Market value means the most probable price which a to a fair sale, the buyer and seller each acting pruder implicit in this definition is the consummation of a sa whereby: 1. Buyer and seller are typically motivated; 2. Both parties are well informed or well advised and 3. A reasonable time is allowed for exposure in the o 4. Payment is made in terms of cash in U.S. dollars o 5. The price represents the normal consideration for granted by anyone associated with the sale. * This definition is from regulations published by fec Reform, Recovery, and Enforcement Act (FIRREA) of (FRS), National Credit Union Administration (NCUA), and the Office of Comptroller of the Currency (OCC). FRS, and FDIC on June 7, 1994, and in the Interagend Mail:	atly and knowl ale as of a spe acting in wha pen market; or in terms of f the property s deral regulato f 1989 betwee Federal Depo This definitior cy Appraisal a	edgeably, and assuming the p cified date and the passing of t they consider their own best inancial arrangements compa sold unaffected by special or or ry agencies pursuant to Title) n July 5, 1990, and August 24, sit Insurance Corporation (FD n is also referenced in regulati nd Evaluation Guidelines, datu Client Name: City of Wayer iss: 417 Pendleton St, Wayo SUPERVISORY APPRAI or CO-APPRAISER (if a	price is not affected by undue stimulus. title from seller to buyer under conditions t interests; rable thereto; and creative financing or sales concessions (I of the Financial Institutions 1990, by the Federal Reserve System IIC), the Office of Thrift Supervision (OTS), ons jointly published by the OCC, OTS, ed October 27, 1994. Toss Gas 31501 ISER (if required)
Market value means the most probable price which a to a fair sale, the buyer and seller each acting pruder Implicit in this definition is the consummation of a sa whereby: 1. Buyer and seller are typically motivated; 2. Both parties are well informed or well advised and 3. A reasonable time is allowed for exposure in the o 4. Payment is made in terms of cash in U.S. dollars o 5. The price represents the normal consideration for granted by anyone associated with the sale. * This definition is from regulations published by fec Reform, Recovery, and Enforcement Act (FIRREA) of (FRS), National Credit Union Administration (NCUA), and the Office of Comptroller of the Currency (OCC). FRS, and FDIC on June 7, 1994, and in the Interagence Enter Contact: Mamie M. Jackson Enter Market Selfond Selfond Selfond Selfond Selfond Selfond Market Market Market Market Selfond Sel	atly and knowl ale as of a spe acting in wha pen market; or in terms of f the property s deral regulato f 1989 betwee Federal Depo This definitior cy Appraisal a	edgeably, and assuming the p cified date and the passing of t they consider their own best inancial arrangements compa sold unaffected by special or o ry agencies pursuant to Title) n July 5, 1990, and August 24, sit Insurance Corporation (FD i is also referenced in regulati <u>nd Evaluation Guidelines, dational client</u> , and <u>Client Name: City of Wayor</u> <u>SUPERVISORY APPRAL</u>	price is not affected by undue stimulus. title from seller to buyer under conditions t interests; rable thereto; and creative financing or sales concessions (I of the Financial Institutions 1990, by the Federal Reserve System IIC), the Office of Thrift Supervision (OTS), ons jointly published by the OCC, OTS, ed October 27, 1994. Toss Gas 31501 ISER (if required)
Market value means the most probable price which a to a fair sale, the buyer and seller each acting pruder Implicit in this definition is the consummation of a sa whereby: 1. Buyer and seller are typically motivated; 2. Both parties are well informed or well advised and 3. A reasonable time is allowed for exposure in the o 4. Payment is made in terms of cash in U.S. dollars o 5. The price represents the normal consideration for granted by anyone associated with the sale. * This definition is from regulations published by fer Reform, Recovery, and Enforcement Act (FIRREA) of (FRS), National Credit Union Administration (NCUA), and the Office of Comptroller of the Currency (OCC). FRS, and FDIC on June 7, 1994, and in the Interagend Clent Contact: Mamie M. Jackson Mai: APPRAISER	acting in wha lacting in wha pen market; or in terms of f the property s deral regulato f 1989 betwee Federal Depo This definitior cy Appraisal a Addre	edgeably, and assuming the p cified date and the passing of t they consider their own best inancial arrangements compa sold unaffected by special or or ry agencies pursuant to Title) n July 5, 1990, and August 24, sit Insurance Corporation (FD is also referenced in regulati nd Evaluation Guidelines, datu Citern Name: City of Wayer SUPERVISORY APPRAI or CO-APPRAISER (if a Supervisory or	price is not affected by undue stimulus. title from seller to buyer under conditions t interests; rable thereto; and creative financing or sales concessions (I of the Financial Institutions 1990, by the Federal Reserve System IIC), the Office of Thrift Supervision (OTS), ons jointly published by the OCC, OTS, ed October 27, 1994. Toss Gas 31501 ISER (if required)
Market value means the most probable price which a to a fair sale, the buyer and seller each acting pruder Implicit in this definition is the consummation of a sa whereby: 1. Buyer and seller are typically motivated; 2. Both parties are well informed or well advised and 3. A reasonable time is allowed for exposure in the of 4. Payment is made in terms of cash in U.S. dollars o 5. The price represents the normal consideration for granted by anyone associated with the sale. * This definition is from regulations published by fet Reform, Recovery, and Enforcement Act (FIRREA) of (FRS), National Credit Union Administration (NCUA), and the Office of Comptroller of the Currency (OCC). FFBS, and FDIC on June 7, 1994, and in the Interagence interaction and the Marvin Brent Hopkins Appraiser Name: Marvin Brent Hopkins Company: Rollins and Hopkins Appraisal Service, LLC Phone: (912) 285-1401 Fax	acting in wha lacting in wha pen market; or in terms of f the property s deral regulato f 1989 betwee Federal Depo This definitior cy Appraisal a Addre	edgeably, and assuming the p cified date and the passing of t they consider their own best inancial arrangements compa sold unaffected by special or or ry agencies pursuant to Title) n July 5, 1990, and August 24, sit Insurance Corporation (FD i is also referenced in regulati nd Evaluation Guidelines, dalu <u>Client Name: City of Wayor</u> ss: 417 Pendleton St, Wayo SUPERVISORY APPRAI or CO-APPRAISER (if a Supervisory or Co-Appraiser Name:	price is not affected by undue stimulus. title from seller to buyer under conditions t interests; rable thereto; and creative financing or sales concessions (I of the Financial Institutions 1990, by the Federal Reserve System IIC), the Office of Thrift Supervision (OTS), ons jointly published by the OCC, OTS, ed October 27, 1994. Toss Gas 31501 ISER (if required)
Market value means the most probable price which a to a fair sale, the buyer and seller each acting pruder implicit in this definition is the consummation of a sa whereby: 1. Buyer and seller are typically motivated; 2. Both parties are well informed or well advised and 3. A reasonable time is allowed for exposure in the of 4. Payment is made in terms of cash in U.S. dollars of 5. The price represents the normal consideration for 5. The price represents the normal consideration (NCUA), and the Office of Comptroller of the Currency (OCC). FRS, and FDIC on June 7, 1994, and in the Interagence Client Contact: Mamie M. Jackson Appraiser Name: Marvin Brent Hopkins Company: Rollins and Hopkins Appraisal Service, LLC Phone: (912) 285-1401 Fax 	acting in wha lacting in wha pen market; or in terms of f the property s deral regulato f 1989 betwee Federal Depo This definitior cy Appraisal a Addre	edgeably, and assuming the p cified date and the passing of t they consider their own best inancial arrangements compa sold unaffected by special or or ry agencies pursuant to Title) n July 5, 1990, and August 24, sit Insurance Corporation (FD is also referenced in regulati ind Evaluation Guidelines, datu Client Name: City of Wayor iss: 417 Pendleton St, Wayo SUPERVISORY APPRAI or CO-APPRAISER (if a Supervisory or Co-Appraiser Hame: Company: Phone E-Mait:	price is not affected by undue stimulus. title from seller to buyer under conditions t interests; rable thereto; and creative financing or sales concessions (I of the Financial Institutions 1990, by the Federal Reserve System IIC), the Office of Thrift Supervision (OTS), ons jointly published by the OCC, OTS, ed October 27, 1994. Toss Gas 31501 ISER (if required) pplicable)
Market value means the most probable price which a to a fair sale, the buyer and seller each acting pruder Implicit in this definition is the consummation of a sa whereby: 1. Buyer and seller are typically motivated; 2. Both parties are well informed or well advised and 3. A reasonable time is allowed for exposure in the o 4. Payment is made in terms of cash in U.S. dollars o 5. The price represents the normal consideration for granted by anyone associated with the sale. * This definition is from regulations published by fer Reform, Recovery, and Enforcement Act (FIRREA) of (FRS), National Credit Union Administration (NCUA), and the Office of Comptroller of the Currency (OCC). * FRS, and FDIC on June 7, 1994, and in the Interagence * Mai: * Appraiser Name: Marvin Brent Hopkins Company: Rollins and Hopkins Appraisal Service, LLC * Prone: (912) 285-1401 * Fax * This/ Confusional Credit Union Administration * Bale Report Signed: 11/05/2024	tly and knowl ale as of a spe acting in wha pen market; or in terms of f the property s deral regulato f 1989 betweel Federal Depo This definitior cy Appraisal a Addre	edgeably, and assuming the p cified date and the passing of t they consider their own best inancial arrangements compa sold unaffected by special or or ry agencies pursuant to Title) n July 5, 1990, and August 24, sit Insurance Corporation (FD is also referenced in regulati nd Evaluation Guidelines, dalu Client Name: City of Wayor Client Name: City of Wayor SUPERVISORY APPRAI or CO-APPRAISER (if a Supervisory or Co-Appraiser Name: Company: Phone E-Mail: Date Report Signed:	rice is not affected by undue stimulus. title from seller to buyer under conditions tinterests; rable thereto; and creative financing or sales concessions KI of the Financial Institutions 1990, by the Federal Reserve System I/C), the Office of Thrift Supervision (0TS), ons jointly published by the OCC, 0TS, ed October 27, 1994. Toss ross, GA 31501 ISER (if required) pplicable) Fax
Market value means the most probable price which a to a fair sale, the buyer and seller each acting pruder Implicit in this definition is the consummation of a sa whereby: 1. Buyer and seller are typically motivated; 2. Both parties are well informed or well advised and 3. A reasonable time is allowed for exposure in the o 4. Payment is made in terms of cash in U.S. dollars o 5. The price represents the normal consideration for granted by anyone associated with the sale. * This definition is from regulations published by fec Reform, Recovery, and Enforcement Act (FIRREA) of (FRS), National Credit Union Administration (NCUA), and the Office of Comptroller of the Currency (OCC). FRS, and FDIC on June 7, 1994, and in the Interagence Sent Contact: Mamie M. Jackson Mait: APPRAISER Appraiser Name: Marvin Brent Hopkins Company: Rollins and Hopkins Appraisal Service, LLC Phone: (912) 285-1401 Fax -Mait: brent@rollinsandhopkins.com Jate Report Signed: 11/05/2024 Jicense or Certification #: CG257503	acting in wha lacting in wha pen market; or in terms of f the property s deral regulato f 1989 betwee Federal Depo This definitior cy Appraisal a Addre	edgeably, and assuming the p cified date and the passing of t they consider their own best inancial arrangements compa sold unaffected by special or or ry agencies pursuant to Title) n July 5, 1990, and August 24, sit Insurance Corporation (FD i is also referenced in regulati <u>of Evaluation Guidelines, dati</u> <u>Client Name: City of Wayor</u> <u>SUPERVISORY APPRAI</u> <u>SUPERVISORY APPRAI</u> or CO-APPRAISER (if a <u>Supervisory or</u> <u>Co-Appraiser Name:</u> <u>Company:</u> <u>Phone</u> <u>E-Mait:</u> <u>Date Report Signed:</u> License or Certification #:	price is not affected by undue stimulus. title from seller to buyer under conditions t interests; rable thereto; and creative financing or sales concessions (I of the Financial Institutions 1990, by the Federal Reserve System IIC), the Office of Thrift Supervision (OTS), ons jointly published by the OCC, OTS, ed October 27, 1994. Toss Gas 31501 ISER (if required) pplicable)
Market value means the most probable price which a to a fair sale, the buyer and seller each acting pruder Implicit in this definition is the consummation of a sa whereby: 1. Buyer and seller are typically motivated; 2. Both parties are well informed or well advised and 3. A reasonable time is allowed for exposure in the o 4. Payment is made in terms of cash in U.S. dollars o 5. The price represents the normal consideration for granted by anyone associated with the sale. * This definition is from regulations published by fec Reform, Recovery, and Enforcement Act (FIRREA) of (FRS), National Credit Union Administration (NCUA), and the Office of Comptroller of the Currency (OCC). FRS, and FDIC on June 7, 1994, and in the Interagence Sent Contact: Mamie M. Jackson Mait: Appraiser Name: Marvin Brent Hopkins Company: Rollins and Hopkins Appraisal Service, LLC *Mait: brent@rollinsandhopkins.com Jate Report Signed: 11/05/2024 Jate Report Signed: 11/05/2024 Jate Report Signed: 11/05/2024 Jates port Signed: Cog57503 Designation:	tly and knowl ale as of a spe acting in wha pen market; or in terms of f the property s deral regulato f 1989 betweel Federal Depo This definitior cy Appraisal a Addre	edgeably, and assuming the p cified date and the passing of t they consider their own best inancial arrangements compa sold unaffected by special or or ry agencies pursuant to Title) n July 5, 1990, and August 24, sit Insurance Corporation (FD is also referenced in regulati nd Evaluation Guidelines, dalu Client Name: City of Waycr SUPERVISORY APPRAI or CO-APPRAISER (if a Supervisory or Co-Appraiser Name: Company: Phone E-Mait: Date Report Signed: License or Certification #: Designation:	price is not affected by undue stimulus. title from seller to buyer under conditions tinterests; rable thereto; and creative financing or sales concessions (I of the Financial Institutions 1990, by the Federal Reserve System IIC), the Office of Thrift Supervision (OTS), ons jointly published by the OCC, OTS, ed October 27, 1994. Toss GA 31501 ISER (if required) pplicable) Fax State:
Market value means the most probable price which a to a fair sale, the buyer and seller each acting pruder Implicit in this definition is the consummation of a sa whereby: 1. Buyer and seller are typically motivated; 2. Both parties are well informed or well advised and 3. A reasonable time is allowed for exposure in the of 4. Payment is made in terms of cash in U.S. dollars oo 5. The price represents the normal consideration for granted by anyone associated with the sale. * This definition is from regulations published by fec Reform, Recovery, and Enforcement Act (FIRREA) of (FRS), National Credit Union Administration (NCUA), and the Office of Comptroller of the Currency (OCC). FFBs, and FDIC on June 7, 1994, and in the Interagence Dient Contact: Mamie M. Jackson Mati: APPRAISER Appraiser Name: Marvin Brent Hopkins Company: Rollins and Hopkins Appraisal Service, LLC Phone: (912) 285-1401 Fax -Mail: brent@rollinsandhopkins.com Date Repot Signed: 11/05/2024 Jacesse or Certification #: CG257503 Designation: Expiration Date of License or Certification: 12/31/2024	tly and knowl ale as of a spe acting in wha pen market; or in terms of f the property s deral regulato f 1989 between Federal Depo This definition cy Appraisal a Addre C	edgeably, and assuming the p cified date and the passing of t they consider their own best inancial arrangements compa sold unaffected by special or or ry agencies pursuant to Title) n July 5, 1990, and August 24, sit Insurance Corporation (FD n is also referenced in regulati nd Evaluation Guidelines, dat Client Name: City of Wayor iss: 417 Pendleton St, Wayor SUPERVISORY APPRAI or CO-APPRAISER (if a Supervisory or Co-Appraiser Name: Company: Phone: E-Mait Date Report Signed: License or Certification #: Designation: Expiration Date of License or Ce	rice is not affected by undue stimulus. title from seller to buyer under conditions i interests; rable thereto; and creative financing or sales concessions (I of the Financial Institutions 1990, by the Federal Reserve System IC), the Office of Thrift Supervision (OTS), ons jointly published by the OCC, OTS, ed October 27, 1994. Oss ross, GA 31501 ISER (if required) pplicable) Fax: State:
Market value means the most probable price which a to a fair sale, the buyer and seller each acting pruder Implicit in this definition is the consummation of a sa whereby: 1. Buyer and seller are typically motivated; 2. Both parties are well informed or well advised and 3. A reasonable time is allowed for exposure in the o 4. Payment is made in terms of cash in U.S. dollars o 5. The price represents the normal consideration for granted by anyone associated with the sale. * This definition is from regulations published by fec Reform, Recovery, and Enforcement Act (FIRREA) of (FRS), National Credit Union Administration (NCUA), and the Office of Comptroller of the Currency (OCC). FRS, and FDIC on June 7, 1994, and in the Interagence Sent Contact: Mamie M. Jackson Mait: Appraiser Name: Marvin Brent Hopkins Company: Rollins and Hopkins Appraisal Service, LLC *Mait: brent@rollinsandhopkins.com Jate Report Signed: 11/05/2024 Jate Report Signed: 11/05/2024 Jate Report Signed: 11/05/2024 Jates port Signed: Cog57503 Designation:	tly and knowl ale as of a spe acting in wha pen market; or in terms of f the property s deral regulato f 1989 between Federal Depo This definition cy Appraisal a Addre C	edgeably, and assuming the p cified date and the passing of t they consider their own best inancial arrangements compa sold unaffected by special or or ry agencies pursuant to Title) n July 5, 1990, and August 24, sit Insurance Corporation (FD is also referenced in regulati nd Evaluation Guidelines, dalu Client Name: City of Waycr SUPERVISORY APPRAI or CO-APPRAISER (if a Supervisory or Co-Appraiser Name: Company: Phone E-Mait: Date Report Signed: License or Certification #: Designation:	price is not affected by undue stimulus. title from seller to buyer under conditions tinterests; rable thereto; and creative financing or sales concessions (I of the Financial Institutions 1990, by the Federal Reserve System IIC), the Office of Thrift Supervision (OTS), ons jointly published by the OCC, OTS, ed October 27, 1994. Toss GA 31501 ISER (if required) pplicable) Fax State:

Photograph Addendum

Borrower	N/A			
Property Address	36.29 Acres N Augusta Ave			
City	Waycross	County Ware	State GA	Zip Code 31503
Lender/Client	City of Waycross			



Subject

Subject



Subject

Subject



Subject-Street Scene-Cherokee St

Subject Street Scene-N Augusta Avenue

Comparable Photo Page

Borrower	N/A							
Property Address	36.29 Acres N August	a Ave						
City	Waycross		County	Ware	State	GA	Zip Code	31503
Lender/Client	City of Waycross							



Co	omparable 1
21.54 Acres Al	ma Highway
Prox. to Subject	4.13 miles NW
Sale Price	185,000

Location	Average
View	
	21.54



Comparable 2

14.03 Acres Ch	urch St
Prox. to Subject	9.08 miles NE
Sale Price	100,000

Location	Average Plus
View	
Site	14.03



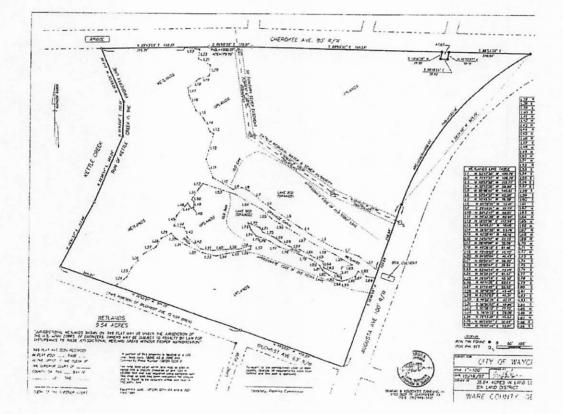
Comparable 3

15.09 Acres Os	sie Davis Pkwy
Prox. to Subject	1.48 miles NE
Sale Price	175,000

Location	Average Plus
View	
Site	15.09

Form PICPIX.CR - "TOTAL" appraisal software by a la mode, inc. - 1-800-ALAMODE

Plat Map-36.64 Acres							
Borrower	N/A						
Property Address	36.29 Acres N Augusta Ave						
City	Waycross	County	Ware	State	GA	Zip Code	31503
Lender/Client	City of Waycross						



Form MAP.PLAT - "TOTAL" appraisal software by a la mode, inc. - 1-800-ALAMODE

Aerial View

Borrower	N/A							_
Property Address	36.29 Acres N Augusta Ave							
City	Waycross	County	Ware	State	GA	Zip Code	31503	
Lender/Client	City of Waycross							



Appraisal License

Borrower	N/A				
Property Address	36.29 Acres N Augusta Ave				
City	Waycross	County Ware	State GA	Zip Code 31503	
Lender/Client	City of Waycross				

St.	apinteralendigigienereralenerererererererererererererererererere	<u>Changerster</u>	<u> VERENERALARI AN EVOLO X</u>	<u>ក្រោះ ខេត្ត ខេត្ត ខេត្ត ខេត្ត</u>
1010	STATE OF	GEOF	RGIA	
a construction	REAL ESTATE AP	PRAIS	ERS BOARI	
1000	MARVIN B	HOPKINS	5	
	257	503		i i
ecta	IS AUTHORIZED TO TRANSAC CERTIFIED GENERAL REA	L'PROPE	GEORGIA AS A RTY APPRAISER	
	AND CONTRACTOR OF THE SECOND O	R CLASSIFICA ND COMPLIES ID-A. THE APPF IS ON A TIMELY	TION SHALL CONTINUE IN EI WITH ALL OTHER REQUIRES VAISER IS SOLELY RESPONS (BASIS) LEANMARIE HOLMES KEITH STONE	TECT AS LONG LENTS OF THE IBLE FOR THE
<u>JE36</u>	JEFF A. LAWSON		WILLIAM A. MURRAY	型
		IS FOR MARINE	n <u>ensistan</u> tsista	1310146725453730
		MARVIN B HO		
		Status	257503 ACTIVE	CHD OF N2NEWAL 1201/2024
		CERTIFIED G APPRAISER	EXERAL REAL PROPERTY	
		THE LCONS RENEWAL IT REDURED E	EXPIRES # YOU FAIL TO PAY ESI CR IF YOU FAIL TO COMPLETE AN DUCATION IN A TAKELY VANKEL	· ·
		State of Georg Rest Estate C Suite 1000 - In 229 Peachtree Atomia, GA 30	Instatute Town	
		AIREL GAS	303-1623	Real Edite Constanting
		MARVIN B HO	PRONS	1313144725453730
	HOPKINS, M 400 TEBEAU WAYCROSS,	a Sizina	237503 ACTIVE EXERAL PROPERTY	010 OF RENEWAL 12/11/024
	0 ~ 5	APPRAISER		
	HOPKINS, MARVIN B 408 TEBEAU STREEFI WAYCROSS, GA 3150	RECURED E	EXPIRES & YOU FAL TO PAY ES CRIFYOU FAL TO CONFLETE AN DUCATION IN A THELY WARKET CO	
	ARVIN B J'STREEET I, GA 31501	RECURRED E Sais of Georg Rist Estin C Sich 1000 - In	oucation in a thiely variated (a Naturation Dataford Tomat	
	ARVIN B ISTREEET	RECLURED E Sale of Georg Real Excels (oucation in a thiely variated (a Naturation Dataford Tomat	LINN DELSEY LINN DELSEY Real Eless Constitutions (3) Birly 12545173

. • .

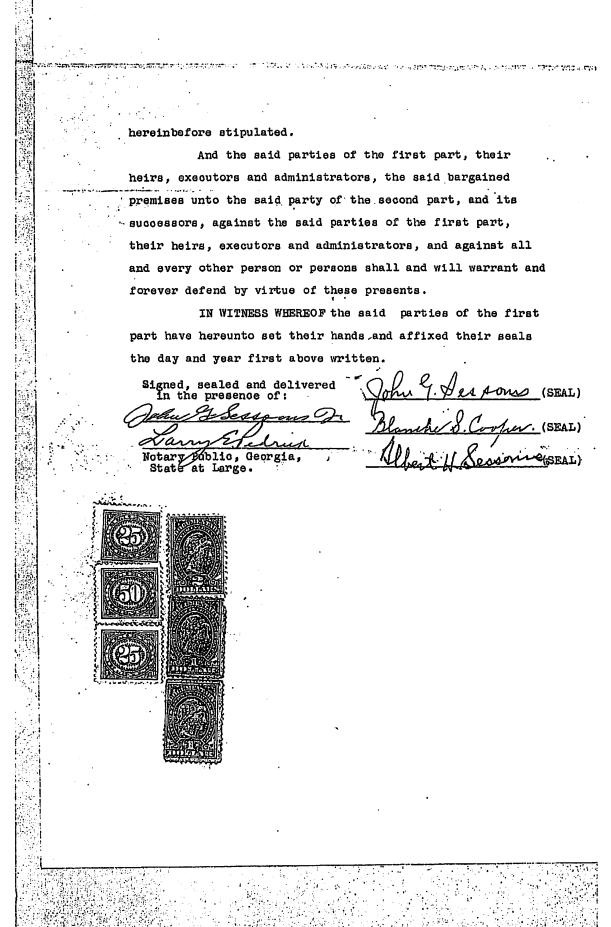
GEORGIA WARE COUNTY.

THIS INDENTURE, made this 15th day of June, 1925, between John G. Sessoms, Albert H. Sessoms and Blanche S. Cooper, parties of the first part, and the City of Waycross, Georgia, party of the second part;

Winoria Park

WITNESSETH, that the said parties of the first part for and in consideration of the sum of Five Thousand (\$5,000.00) Dollars in hand paid at and before the sealing and delivery of these presents, the receipt whereof is hereby acknowledged, has granted, bargained, sold and conveyed, and by these presents do grant, bargain, sell and convey unto the said party of the second part, to be used and maintained as a public park under the operation and control of said party of the second part all that tract or parcel of land lying and being in the County of Ware and State of Georgia, and situated in the northwest corner of land lot number one hundred and fifty-five (155), and the northeast corner of land lot number one hundred and fiftyfour (154) in the eighth (8th) district of said Ware County, Georgia, bounded north by Cherokee Avenue, or the north line of said lots numbers 154 and 155; east by Park Avenue; south by Gilchrist Avenue; and west by the run or channel of Kettle Creek, said tract being known as the Winona Park property, and said boundary avenues being as shown on map of North Deenwood Subdivision of file in the office of the Clerk of the Superior Court of Ware County, Georgia.

To have and to hold the said bargained premises, together with all and singular the rights, members and appurtenances thereof to the same being, belonging or in any wise appertaining to the only proper use, benefit and behoof of the said party of the second part for the uses and purposes All the second second second second



hereinbefore stipulated.

And the said parties of the first part, their heirs, executors and administrators, the said bargained premises unto the said party of the second part, and its successors, against the said parties of the first part, their heirs, executors and administrators, and against all and every other person or persons shall and will warrant and forever defend by virtue of these presents.

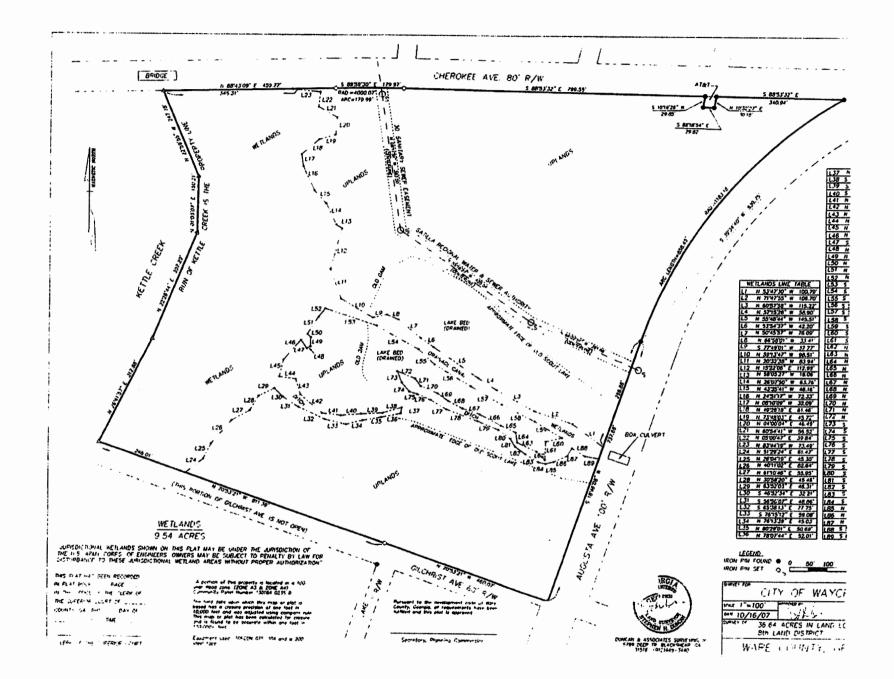
and a second second

IN WITNESS WHEREOF the said parties of the first part have hereunto set their hands and affixed their seals the day and year first above written.

Signed, sealed and delivered OWD (SEAL) in the presence of : elu 0 11 an W. (SEAL) an Notary Public, Georgia, State at Large. ine(SEAL)



.





Xylem Water Solutions USA, Inc. Flygt Products

September 30, 2024

128 A Airport Park Drive Garden City, GA 31408 Tel (912) 966-1577 Fax (912) 966-1579

CITY OF WAYCROSS PO BOX 99 WAYCROSS GA 31502-0099

Quote # R2024-SAV-0280 Project Name: City of Waycross WWTP 3201.091-0480021 repair Job Name: City of Waycross WWTP 3201.091-0480021 NO BRK

Xylem Water Solutions USA, Inc. is pleased to provide a quote for the following Flygt equipment.

Block 1

	Description	Unit Price	Extended Price
Qty	SCREW, SLOTTED M4 X 12 SS	\$ 3.44	\$ 6.88
2		\$ 76.00	\$ 76.00
1	SCREW,ALLEN M16 X 90 SS	•	\$ 63.20
1	GROMMET, CR 31ID 52OD 26L	\$ 63.20	•
30	CABLE,SUBCAB AWG 6/3-2-1-GC+ 31MM	\$ 48.00	\$ 1,440.00
1	PIPE,BRASS	\$ 56.80	\$ 56.80
1	RING, WEAR STATIONARY STEEL/NBR	\$ 617.60	\$ 617.60
1	PLATE, LOCKING 304	\$ 20.00	\$ 20.00
1	PIPE BEND	\$ 213.60	\$ 213.60
1	CASING,OUTER STEEL	\$ 3,947.20	\$ 3,947.20
1	BAIL, LIFTING STEEL	\$ 777.60	\$ 777.60
1	IMPELLER, C LT CODE 825 CI	\$ 6,383.20	\$ 6,383.20
5	LABOR, SVC FLYGT, NO TAX Z1-TP MODELS: 3000,7000,8000	\$ 165.00	\$ 825.00
1	ENV FEE 11-50HP TP ENVIRONMENTAL FEE	\$ 95.00	\$ 95.00
4	SHOP SUPPLIES-MEDIUM PUMPS TP MISC SUPPLIES FOR	\$ 69.00	\$ 69.00
1	REPAIR	φ 00.00	\$ 2000
	Total Price		\$ 14,591.08

Terms & Conditions

This order is subject to the Standard Terms and Conditions of Sale – Xylem Americas effective on the date the order is accepted which terms are available at <u>http://www.xyleminc.com/en-us/Pages/terms-conditions-of-sale.aspx</u> and incorporated herein by reference and made a part of the agreement between the parties.

As of October 14, 2024, all orders must meet a minimum dollar value of \$1,200. Xylem reserves the right to refuse to process any order that does not meet the minimum order value requirement. Xylem will support order adjustments to meet the minimum order value threshold.

Purchase Orders: Please make purchase orders out to: Xylem Water Solutions USA, Inc.

Page 1 of 4

a xylem brand

Freight Terms		DAP - Delivered At Place 08 - Jobsite Freight Payment (Delivery Terms) bel			
Taxes: Back Charges	Stat Buy in a	State, local and other applicable taxes are not included in this quotation. Buyer shall not make purchases nor shall Buyer incur any labor that would result in a back charge to Seller without prior written consent of an authorized employee of Seller.			
Shortages:	incu jobs advi dan app	Xylem will not be responsible for apparent shipment shortages or damages incurred in shipment that are not reported within two weeks from delivery to the jobsite. Damages should be noted on the receiving slip and the truck driver advised of the damages. Please contact our office as soon as possible to report damages or shortages so that replacement items can be shipped and the appropriate claims made.			
Terms of Deli Terms of Pay	ment: 100 Xyle part	Freight Allowed % N30 after invoice date. em's payment shall not be dependent u y unless Owner denies payment due to ted to the equipment being provided by	upon Purchaser being paid by any third o reasons solely attributable to items y FLYGT.		
Schedule:		ase consult your local Flygt Branch Of ivery lead times.	fice to get fabrication and		
Validity:	Please not of submitta This quotat	is valid for thirty (30) days. the that this pricing is valid for 30 days a ls and release to fabrication by (within ion is subject to change if any changes a made that alter the scope of supply.	90 days of bid date).		

We do not supply junction boxes, disconnects, surge protection, kellum grips, piping, valves, guide bars, pressure gauges, spare parts, labor or any other equipment or installation services not specifically indicated above.

We thank you for your interest in Flygt equipment from Xylem Water Solutions USA, Inc.. and look forward to being of service to you in the near future. Please feel free to call if you have any questions or if you require assistance.

Sincerely,

Scott Adams Sales Representative Phone: 912-966-1577 Cell: 912-271-4081

Will Tomberlin Sales Representative Phone: 912-966-1577 Cell: 912-665-4300

FLÝGT

a xylem brand

Page 2 of 4

scott.adams@xylem.com Fax: 912-966-1579 will.tomberlin@xylem.com Fax:912-966-1579

.

.



٠

.

.



Xylem Water Solutions USA, Inc. Flygt Products

Customer Acceptance

This order is subject to the Standard Terms and Conditions of Sale - Xylem Americas effective on the date the order is accepted which terms are available at http://www.xyleminc.com/en-us/Pages/termsconditions-of-sale.aspx and incorporated herein by reference and made a part of the agreement between the parties.

A signed copy of this Quote is acceptable as a binding contract.

Please make purchase orders out to: Xylem Water Solutions USA, Inc. Purchase Orders:

Quote #:	R2024-SAV-0280
Customer Name:	CITY OF WAYCROSS
Job Name:	City of Waycross WWTP 3201.091-0480021 NO BRK
Total Amount:	\$ 14,591.08
(excluding freight)	

Signature:	Name: (PLEASE PRINT)
Company/Utility:	PO:
Address:	Date:
	Phone:
	Email:
	Fax:





a xylem brand

Introducing the Xylem Preventative Maintenance Agreement

Don't forget to protect your new assets

Thank you for considering Xylem for your pumping equipment needs. We appreciate the significance of your purchase decision and want to ensure you get the most out of your investment. The most cost-effective way to do this is to sign-up for a preventative maintenance agreement (PMA) that we tailor to your specific requirements and budget. A Xylem PMA offers a proven method to extend your equipment life, prevent expensive repairs and minimize unplanned failures. It's also ensures you remain in compliance with environmental, health and other government regulations – critical to maximizing operation uptime.

Our Flygt Gold PMA Includes:

- One scheduled preventative maintenance service visit with multi-point inspection, 12 months after purchase and discounted access to Xylem's rental fleet
- An additional 12-month warranty when purchased with your new or replacement Flygt pump(s)
- The option to renew annually or on a multi-year basis following the first service visit
- Priority service on repairs and field service calls

* Flat-Rate Pricing is available for new and replacement Flygt models 3069, 3085, 3102, 3127, 3153, 3171, 3202, 3301 & 3315 starting at \$500 per pump.

Multi-year PMA packages are available as well. Contact your Xylem Sales Representative today for more information.

xylen Let's Solve Water

Visit our PMA site for more info



Xylem Water Solutions USA, Inc. Flygt Products

September 30, 2024

128 A Airport Park Drive Garden City, GA 31408 Tel (912) 966-1577 Fax (912) 966-1579

CITY OF WAYCROSS PO BOX 99 WAYCROSS GA 31502-0099

Quote # R2024-SAV-0279 Project Name: City of Waycross WWTP 3201.091-0480021 repair Job Name: City of Waycross WWTP 3201.091-0480021 repair

Xylem Water Solutions USA, Inc. is pleased to provide a quote for the following Flygt equipment.

Block	:1		
Qty	Description	Unit Price	Extended Price
2	SCREW, SLOTTED M4 X 12 SS	\$ 3.44	\$ 6.88
1	SCREW,ALLEN M16 X 90 SS	\$ 76.00	\$ 76.00
1	GROMMET, CR 31ID 52OD 26L	\$ 63.20	\$ 63.20
30	CABLE, SUBCAB AWG 6/3-2-1-GC+ 31MM	\$ 48.00	\$ 1,440.00
1	PIPE, BRASS	\$ 56.80	\$ 56.80
1	RING, WEAR STATIONARY STEEL/NBR	\$ 617.60	\$ 617.60
1	PLATE, LOCKING 304	\$ 20.00	\$ 20.00
1	PIPE BEND	\$ 213.60	\$ 213.60
1	CASING, OUTER STEEL	\$ 3,947.20	\$ 3,947.20
1	BAIL, LIFTING STEEL	\$ 777.60	\$ 777.60
1	IMPELLER, C LT CODE 825 CI	\$ 6,383.20	\$ 6,383.20
1	KIT,REPAIR BASIC 3170/3201	\$ 7,272.80	\$ 7,272.80
7	LABOR, SVC FLYGT, NO TAX Z1-TP MODELS: 3000,7000,8000	\$ 165.00	\$ 1,155.00
1	ENV FEE 11-50HP TP ENVIRONMENTAL FEE	\$ 95.00	\$ 95.00
1	SHOP SUPPLIES-MEDIUM PUMPS TP MISC SUPPLIES FOR	\$ 69.00	\$ 69.00
	REPAIR		
	Total Price		\$ 22,193.88
	Freight Charge		\$ 1,201.00
	Total Price		\$ 23,394.88

Terms & Conditions

This order is subject to the Standard Terms and Conditions of Sale – Xylem Americas effective on the date the order is accepted which terms are available at <u>http://www.xyleminc.com/en-us/Pages/terms-conditions-of-sale.aspx</u> and incorporated herein by reference and made a part of the agreement between the parties.



As of October 14, 2024, all orders must meet a minimum dollar value of \$1,200. Xylem reserves the right to refuse to process any order that does not meet the minimum order value requirement. Xylem will support order adjustments to meet the minimum order value threshold.

Purchase Ord Freight Terms Taxes: Back Charges	3 DAP - Delivered At Place 08 - Jobsite (per IncoTerms 2020) See Freight Payment (Delivery Terms) below. State, local and other applicable taxes are not included in this quotation. Buyer shall not make purchases nor shall Buyer incur any labor that would result in a back charge to Seller without prior written consent of an authorized employee
Shortages:	of Seller. Xylem will not be responsible for apparent shipment shortages or damages incurred in shipment that are not reported within two weeks from delivery to the jobsite. Damages should be noted on the receiving slip and the truck driver advised of the damages. Please contact our office as soon as possible to report damages or shortages so that replacement items can be shipped and the appropriate claims made.
Terms of Deli Terms of Pay	ry: Full Freight Allowed
Schedule:	Please consult your local Flygt Branch Office to get fabrication and delivery lead times.
Validity:	his Quote is valid for thirty (30) days. lease note that this pricing is valid for 30 days and contingent upon final approval submittals and release to fabrication by (within 90 days of bid date). his quotation is subject to change if any changes to the specifications plans are made that alter the scope of supply.

We do not supply junction boxes, disconnects, surge protection, kellum grips, piping, valves, guide bars, pressure gauges, spare parts, labor or any other equipment or installation services not specifically indicated above.

We thank you for your interest in Flygt equipment from Xylem Water Solutions USA, Inc.. and look forward to being of service to you in the near future. Please feel free to call if you have any guestions or if you require assistance.

Sincerely,



المحمد الجمع فلمعاني

Scott Adams Sales Representative Phone: 912-966-1577 Cell: 912-271-4081 scott.adams@xylem.com Fax: 912-966-1579

Will Tomberlin Sales Representative Phone: 912-966-1577 Cell: 912-665-4300 will.tomberlin@xylem.com Fax:912-966-1579

•





Xylem Water Solutions USA, Inc. **Flygt Products**

Customer Acceptance

This order is subject to the Standard Terms and Conditions of Sale - Xylem Americas effective on the date the order is accepted which terms are available at http://www.xyleminc.com/en-us/Pages/termsconditions-of-sale.aspx and incorporated herein by reference and made a part of the agreement between the parties.

A signed copy of this Quote is acceptable as a binding contract.


Please make purchase orders out to: Xylem Water Solutions USA, Inc. Purchase Orders:

Quote #: Customer Name: Job Name: Total Amount: (excluding freight)	R2024-SAV-0279 CITY OF WAYCROSS City of Waycross WWTP 3201.091-0480021 repair \$ 22,193.88
---	---

Signature:	Name:(PLEASE PRINT)
Company/Utility:	PO: Date:
Address:	Phone:
	Email:
	Fax:







Introducing the Xylem Preventative Maintenance Agreement

Don't forget to protect your new assets

Thank you for considering Xylem for your pumping equipment needs. We appreciate the significance of your purchase decision and want to ensure you get the most out of your investment. The most cost-effective way to do this is to sign-up for a preventative maintenance agreement (PMA) that we tailor to your specific requirements and budget. A Xylem PMA offers a proven method to extend your equipment life, prevent expensive repairs and minimize unplanned failures. It's also ensures you remain in compliance with environmental, health and other government regulations – critical to maximizing operation uptime.

Our Flygt Gold PMA Includes:

- One scheduled preventative maintenance service visit with multi-point inspection, 12 months
 after purchase and discounted access to Xylem's rental fleet
- An additional 12-month warranty when purchased with your new or replacement Flygt pump(s)
- The option to renew annually or on a multi-year basis following the first service visit
- Priority service on repairs and field service calls

* Flat-Rate Pricing is available for new and replacement Flygt models 3069, 3085, 3102, 3127, 3153, 3171, 3202, 3301 & 3315 starting at \$500 per pump.

Multi-year PMA packages are available as well. Contact your Xylem Sales Representative today for more information.



Visit our PMA site for more info

PC==== LEIUSUD WINTP



Xylem Water Solutions USA, Inc. **Flygt Products**

128 A Airport Park Drive Garden City, GA 31408 Tel (912) 966-1577 Fax (912) 966-1579

October 1, 2024

CITY OF WAYCROSS PO BOX 99 GA 31502-0099 WAYCROSS

Quote # 2024-SAV-0471 Project Name: CITY OF WAYCROSS Job Name: WO-00309735 / WWTP

Xylem Water Solutions USA, Inc. is pleased to provide a quote for the following Flygt equipment.

3201.091-0480021

Description Qty Flygt Model NP-3202.095 12" volute Submersible pump equipped with a 460 Volt / 3 1 phase / 60 Hz 35 HP 1150 RPM motor, 619 impeller, 1 x 50 Ft. length of SUBCAB 4G10+S(2x0,5) submersible cable, FLS leakage detector, volute is prepared for Flush Valve

> \$ 44,889.46 3201.091-0480021 Price USD

Recommended Services

Qty 1	Description START UP,FLYGT,NO TAX	1-TP MODELS: 3000,7000,8000	Total Price \$ 1,655.00
		Recommended Services:	\$ 1,655.00
		Total Equipment: Freight: btotal Equipment + Freight: Recommended Services : h Recommended Services :	\$ 44,889.46 \$ 2,553.00 \$ 47,442.46 \$ 1,655.00 \$ 49,097.46

Terms & Conditions

This order is subject to the Standard Terms and Conditions of Sale - Xylem Americas effective on the date the order is accepted which terms are available at http://www.xvieminc.com/en-us/Pages/terms-

a xylem brand

Page 1 of 4

constitutions-constate aspare and incorporated herein by reference and made a part of the agreement between the parties.

As of October 14, 2024, all orders must meet a minimum dollar value of \$1,200. Xylem reserves the right to refuse to process any order that does not meet the minimum order value requirement. Xylem will support order adjustments to meet the minimum order value threshold.

Purchase Orders: Freight Terms:	Please make purchase orders out to: Xylem Water Solutions USA, Inc. 3 DAP - Delivered At Place 08 - Jobsite (per IncoTerms 2020)
Treight Termo.	See Freight Payment (Delivery Terms) below.
Taxes: Back Charges:	State, local and other applicable taxes are not included in this quotation. Buyer shall not make purchases nor shall Buyer incur any labor that would result in a back charge to Seller without prior written consent of an authorized employee of Seller.
Shortages:	Xylem will not be responsible for apparent shipment shortages or damages incurred in shipment that are not reported within two weeks from delivery to the jobsite. Damages should be noted on the receiving slip and the truck driver advised of the damages. Please contact our office as soon as possible to report damages or shortages so that replacement items can be shipped and the appropriate claims made.
Validity:	This Quote is valid for thirty (30) days.

Terms of delivery: Freight PP/Line Item

Time of delivery: Approx. 12-14 working weeks after release of order.

Terms of payment: 100% N60 after invoice date - upon acceptance of purchase order and

credit review

Please note: If this is an FM Factory certified product it must be serviced by an EX/FM Flygt manufacture trained technician through an approved Xylem Flygt repair shop to retain qualifying status of product to retain the "EX/FM" designation.

Our current delivery lead-times are forecasted estimates only due to the outbreak of the COVID-19 virus pandemic and its global effects on commerce, supply chain, and logistics. Xylem will, however, use all commercially reasonable efforts to minimize any delivery delay impacts.

Thank you for the opportunity to provide this quotation. Please contact us if there are any questions.

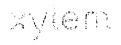
Sincerely,



Kirsten Royals Senior Customer Support Coordinator

Cell: 404-831-4726 kirsten.royals@xylem.com Fax: 770-932-4321





Xylem Water Solutions USA, Inc. Flygt Products

Customer Acceptance

This order is subject to the Standard Terms and Conditions of Sale - Xylem Americas effective on the date the order is accepted which terms are available at the way we take converting accepted which terms are available at the way we have converting accepted which terms are available at the converting accepted which terms conditions-of-sale.aspy and incorporated herein by reference and made a part of the agreement between the parties.

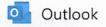
A signed copy of this Quote is acceptable as a binding contract.

Please make purchase orders out to: Xylem Water Solutions USA, Inc. Purchase Orders:

Quote #:	2024-SAV-0471		
Customer Name:	CITY OF WAYCROSS		
Job Name:	WO-00309735 / WWTP	T 1 1 A	:
Accept Equipment and Freight		Total Amount: \$ 47,442.46	
Accept Equipment, Freight and			~
Recommended Services		Total Amount: \$ 49,097.46)

Signature:	Name:
Company/Utility:	PO:
Address:	Date:
	Phone:
	Email:
	Fax:





Commission Meeting

From Marc Hawkins <mhawkins@waycrossga.gov> Date Tue 11/12/2024 9:51 AM To Jacqualine Powell <jpowell@waycrossga.gov>

2 attachments (70 KB)
 2024 Zoning Board of Appeals Board Members (April 2024 update).pdf; 2024 Board Members (Jan 2024 updated).pdf;

We need to have the commission name replacements for BOZA and Land Bank:

BOZA: Posts 5 & 6 expires 12/31/2024 5 - Doug Lee - Term Expired and fe Moved 6- Larry Lockey

Land Bank: Post 3 expires 12/31/2024 Larry Rood - Has to come off after serving 4 year term

Marc Hawkins

Community Improvement Director City of Waycross PO Drawer 99 Waycross, GA 31502 (912)287-2944, Office (912)490-2134, Direct Line (912)287-2948, Fax



Member List Waycross Board of Zoning Appeals

January 2024 Three-Year Terms

Post 1, Expiration 12/31/25

Mr. Joe Ramsey 1105 Isabella Street Waycross, GA 31501 912-337-9199, cell joeramz03@yahoo.com

Ms. Shawn Taylor 404 Spurgeon Street Waycross, GA 31501 912-614-8578, cell shawn6887@gmail.com

Mr. King Goree 411 Brunel Street Waycross, Georgia 31501 912-286-6760, cell kgoree49@gmail.com

Mr. Ronnie Shepard 807 Cherokee Circle Waycross, GA 31501 (912) 550-3756, cell ronshep1@gmail.com

Mr. Doug Lee 1303 Shawnee Dr Waycross, GA 31501 912-286-2091, cell banjodawg@icloud.com

Mr. Larry Lockey P.O. Box 677 Waycross, GA 31502 285-8011 home / 816-8581 cell larry_lockey@yahoo.com

Mr. Jim Brown 1310 Andrea Drive Waycross, GA 31501 285-7160, office / 286-2651, cell jbhvac45@gmail.com Post 2, Expiration 12/31/25

Post 3, Expiration 12/31/2026

Post 4, Expiration 12/31/2026

Post 5, Expiration 12/31/24

Post 6, Expiration 12/31/24

Post 7, Appointed annually by WWCPC; Expiration 07/01/2020

NOTE: All appointments are made by the Waycross City Commission. The exception is Post 7 who must be a city-appointed member of the Waycross-Ware County Planning Commission

Updated: April 3, 2024

Member List Waycross -Ware County Land Bank Authority

January 2024 Terms

Ms. Eunice Dixon (City)	Post 1, Expiration 12/31/2026
Ms. Katrena Felder (City)	Post 2, Expiration 12/31/2027
Mr. Larry Rood (City)	Post 3, Expiration 12/31/2024
Ms. Harriet Bowman (City)	Post 4, Expiration 12/31/2025
Mr. Timmy Lucas (County)	Post 5, Expiration 12/31/2026
Ms. Debra Giddens (County)	Post 6, Expiration 12/31/2027
Mr. Carlos Nelson (County)	Post 7, Expiration 12/31/2024

Executive Director - Marc Hawkins

NOTE: All appointments for posts 1-4 are made by the Waycross City Commission. All appointments for Post 5-7 are made by the Ware County Commission. Terms are for four years. After serving 1 full 4-year term member must be off of board for at least 1 year.

Updated: January 2024

,

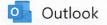
AKINS FORD DODGE 220 W. MAY STREET WINDER GA 30680 CONTACT: JESSICA FARRIBA JFARRIBA@AKINSONLINE.COM (770) 868-5221 2025 DODGE DURANGO PURSUIT ALL-WHEEL DRIVE SWC # 99999-001-SPD0000183

8-Spd Auto; Power Driver Seat/Windows/Locks/Mirrors;4-Key Fobs;Hub Caps;18X8 Black Steel Wheels;Blind Spot Detection P265/60R18 BSW On/Off Road Tires;Full Size Spare;Rear Back-up Camera;Cloth Interior;Rear Heat/AC;Keyless Entry 140 MPH Primary Cert. Speedometer;Black Vinyl Floor;Apple Car Play;Automatic Headlamps;Daytime Running Lights;

Qty	Code	Vehicle Options A	•	Total	Code		Total
6	22X	5.7L BASE VEHICLE PRICE	43,994.00	263,964.00	**	TECHNOLOGY GROUP	
	2BX	3.6L V6 24V VVT ENGINE	40,962.00	0.00		ADAPTIVE CRUISE CONTROL	
				0.00		ADVANCED BRAKE ASSIST	
6	LNF	DRIVER SIDE LED SPOT LAMP	700.00	4,200.00	•	FORWARD COLLISION WARNING	
6	CW6	DEACTIVATE REAR DOORS/WINDOWS	140.00	840.00		LANE DEPARTURE WARNING	
	GXF	ENTIRE FLEET KEYED ALIKE	450.00	0.00		RAIN SENSITIVE WIPERS	
	CKD	FLOOR CARPET W/FLOOR MATS	155.00	0.00			
	CUF	FULL LENGTH FLOOR CONSOLE	365.00	0.00	**	UCONNECT 5 NAVIGATION SYSTEM	
	CUG	POLICE FLOOR CONSOLE	1,120.00	0.00		10.1" TOUCHSCREEN DISPLAY	
	JRC	POWER LIFTGATE	470.00	0.00		1 YR TRIAL	
	LSA	SECURITY ALARM	185.00	0.00		APPLE CARPLAY	
	ADL	SKID PLATE GROUP	360.00	0.00		4G LTE WI-FI HOT SPOT	
	ADG	TECHNOLOGY GROUP **	2,900.00	0.00		GOOGLE ANDROID AUTO	
	UBN	UCONNECT 5 NAVIGATION SYSTEM **	1,000.00	0.00		SIRIUS XM SATELLITE RADIO	
	XDV	DRIVER SIDE BALLISTIC DOOR PANEL	2,900.00	0.00			
	RX8	DISPLAY INTEGRAT ENABLER MODULE	2,195.00	0.00			
	WP1	18X8.0 PAINTED ALUMINUM WHEELS	420.00	0.00			
6	A7X9	CLOTH FRONT BUCKETS W/VINYL REAR	360.00	2,160.00			
	DLR	TWO TONE PAINT - STARTING PRICE	1,250.00	0.00			
	DLRO	WEATHERTECH FLOOR MATS - 3 PIECE	396.54	0.00			
				0.00			
		REGIONAL DELIVERY FEE:					
		REGION 1	120.00	0.00			
		REGION 2	100.00	0.00			
		REGION 3	100.00	0.00			
		REGION 4	100.00	0.00			
		REGION 5	80.00	0.00			
		REGION 6	150.00	0.00			
		REGION 7	150.00	0.00			
		REGION 8	175.00	0.00			
		REGION 9	175.00	0.00			
		REGION 10	245.00	0.00			
		REGION 11	245.00	0.00			
		REGION 12	245.00	0.00			
						DELIVERY	0.00

		PAIN	T COLORS						
	NO CHARGE PAINTS Special Paints (A) Add'l \$590.05								
	PW7	BRIGHT WHITE CLEAR COAT	BLU BY YOU PEARL COAT	PBU					
6	PXJ	BLACK CLEAR COAT	MICHIGAN STATE POLICE BLUE	P79					
		Special Pain	ts (B) Add'l \$380.56						
	PAS	VAPOR GREY	RED OXIDE	PHC					
	PSE	TRIPLE NICKEL SILVER	FROSTBITE PEARL COAT	PCA					
	PRV	OCTANE RED PEARL COAT	NIGHT MOVES	PCQ					
	PDN	DESTROYER GREY CLEAR COAT							

\$263,964.00
\$7,200.00
\$0.00
\$0.00
\$0.00
\$0.00
\$271,164.00



Fw: Suggestions for Charter changes concerning the fire department

From David Eddins <deddins@waycrossga.gov>

Date Mon 10/21/2024 11:51 AM

- To Ulysses Rayford <urayford@waycrossga.gov>; Huey W. Spearman (spearmanlaw@att.net) <spearmanlaw@att.net>; Leadership Team <lteam@waycrossga.gov>
- Cc Jacqualine Powell < jpowell@waycrossga.gov>; Robin Brookins < rbrookins@waycrossga.gov>

1 attachments (88 KB)

Resolution between City of Waycross and Office of Safety Fire Commissioner.pdf;

From: David Eddins
Sent: Thursday, September 5, 2024 1:51 PM
To: Ulysses Rayford <urayford@waycrossga.gov>
Cc: Huey W. Spearman (spearmanlaw@att.net) <spearmanlaw@att.net>; Leadership Team <lteam@waycrossga.gov>
Subject: Suggestions for Charter changes concerning the fire department

Below are my recommendations for changes to the Charter concerning the fire department:

- Part 1: Subpart A: Sec.28 Municipal departments (b) change firemen to firefighters
- Part 1: Subpart A: Sec. 64 Fire department sufficient number of personnel (instead of men)
- Part 1: Subpart A: Sec. 65 Policemen's, firemen's pension.
 Does this not need to be removed? it seems to conflict with current policy.
- Part 1: Subpart A: Sec. 70 Impeachment Needs to be removed.
- Part II: Code of Ordinances: Chapter 18: Sec. 18-25 Selection of firefighters. Needs to be removed. This is addressed in the City Handbook. The commissioners should not be part of hiring firefighters.
- Part II: Code of ordinances: Chapter 18: Sec. 18-55 Appeals
 This needs to be looked at. I have attached a copy of the resolution between the City of Waycross
 and the Office of Insurance and Safety Fire Commissioner. This resolution makes the fire chief the
 Authority Having Jurisdiction. Meaning the Office of Insurance and Safety Fire Commissioner does
 not override local decisions and requirements pertaining to the items addressed in the resolution.
 We will seek their input on items of concern and have partnered with them on several occasions



OFFICE OF INSURANCE AND SAFETY FIRE COMMISSIONER

JOHN W. OXENDINE COMMISSIONER OF INSURANCE SAFETY FIRE COMMISSIONER INDUSTRIAL LOAN COMMISSIONER COMPTROLLER GENERAL

May 30, 1996

SEVENTH FLOOR, WEST TOWER FLOYD BUILDING 2 MARTIN LUTHER KING, JR., DRIVE ATLANTA, GEORGIA 30334 (404) 656-2056 TDD# (404) 656-4031

Mr. Tony Walsh Waycross Fire Department 208 Isabella Street Waycross, Georgia 31501

Re: Resolution for the City of Wavcross

Dear Mr. Walsh:

This office is in receipt of the resolution from the <u>City of</u> <u>Waycross</u> dated <u>December 5, 1995</u> signed by the <u>Mayor andouncil of</u> <u>the City of Waycross</u>. By copy of this resolution being filed with this office, the authority for the enforcement of the State's Minimum Fire Safety Standards as set forth in subsection (a) code section 25-2-12, is transferred to the <u>City of Waycross</u> effective the <u>30th</u> day of <u>January</u>, 1996.

Specifically, with respect to those buildings and structures listed in Code Section 25-2-13, except hospitals, nursing homes, ambulatory surgical centers, jails and prisons and except for those buildings and structures which are owned and operated or occupied by the state, the <u>City of Waycross</u> is now responsible for the enforcement of the State's Minimum Fire Safety Standards and accessibility standards and shall:

- (A) Conduct fire safety inspections of existing buildings and structures, and
- (B) Review plans and specifications for proposed buildings and structures, issue buildings permits when plans are approved, and conduct fire safety inspections of such buildings and structures;

THE OFFICE OF COMMISSIONER OF INSURANCE DOES NOT DISCRIMINATE ON THE BASIS OF RACE, COLOR, NATIONAL ORIGIN, SEX, RELIGION, AGE OF DISABILITY IN EMPLOYMENT OR THE PROVISION OF PROGRAMS OR SERVICES

- (C) Issue permanent and temporary certificates of occupancy; and
- (D) Investigate all cases of arson and other suspected incendiary fires.

In addition, any previous facility under the state's jurisdiction that has not been completed prior to this resolution will be forwarded to you upon completion along with a complete update report of the facility.

If this office can assist you in anyway or if you have any further questions of the codes or standards adopted by this office, please feel free to contact us at (404) 656-0697.

Sincerely, Haynet

M. Dwayne Garriss Assistant State Fire Marshal

MDG/sls

cc: All Safety Fire Personnel

such as fire investigations. I do not see where under State law that a zoning board of appeals has authority.

Please let me know if additional information is needed.

David E. Eddins, GFCC, EFO Fire Chief Waycross Fire Department 1820 Mary Street Waycross, Ga. 31503 Office: (912) 287-2937 Fax: (912) 287-2904



CITY OF WAYCROSS, GEORGIA

P. O. Drawer 99 – 417 Pendleton Street – Waycross, GA 31502 Tele (912) 287-2900 – Fax (912) 287-2946 – jpowell@waycrossga.com

2924 APPLICATION FOR NEW AND RENEWAL ALCOHOLIC BEVERAGE LICENSE

Applicant Name Apple Florida LLC - Tammy Rubenbauer

Business Name Applebee's Neighborhood Grill & Bar

Renewal applications other than E-verify affidavits are due November 15. Renewals submitted after November 15 will be scheduled for Commission meetings after December 31. The privilege to sell alcoholic beverages will cease at midnight on December 31 and will not be reinstated until the renewal

license is approved. E-verify affidavit is due by January 15th of each year. Failure to submit E-verify affidavit will result in license revocation. The applicant is required to submit renewal application in person and provide at least one secure verifiable document, as defined by the Georgia Attorney General, before the application can be processed.

Check all appropriate boxes below:

-

Type of license		New	<u>×</u> F	Renewal	Applica	nt Change	
Beverage	x	Beer	<u>×</u> \	Wine	<u>×</u> Liquor		
Method of Sale <u>></u>		× Consumption on premises		Package sales, not for consumption on premises	Private Club		
			Fee	s Beer	Wine	Liquor	
		Consumption on	premises	\$	\$212.50	\$2,500.00	
Package sales, not for consumption on p			premises \$243.75		\$175.00	\$1,587.50	
		Sale by pri	vate club	\$293.75	\$150.00	\$1,875.00	

Applications are to be made by an individual residing in Ware County with a fiduciary relationship to the business.

Date 10/29/2024			
Applicant Name Tammy Reubenbauer			
Applicant Address 2818 Evergreen Road			
	State	GA	Zip_31503
Phone 912-285-9359	Fa	x	
Applicant's relationship to business General M	anager		
		_ Date of Birth	8/29/1974
Applicant E-mail Waycross@appleamerica	an.com		
Business Name Applebee's Neighborhood	Grill & Bar		
Physical Address 1901 Memorial Drive, Wa	ycross, GA 3	1501	
Mailing Address 6200 Oak Tree Blvd. Suite	250		
City Independence	State	ОН	Zip_44131
Phone Fax			
Business Owner Apple Florida LLC		_ Property Ow	vner
Year Business Began	Operations Bu	siness Type R	estaurant - Full Service
State License # 0110045	Ta	x ID # 308952	2882



CITY OF WAYCROSS, GEORGIA P. O. Drawer 99 – 417 Pendleton Street – Waycross, GA 31502 Tele (912) 287-2900 – Fax (912) 287-2946 – jpowell a waycrossga.com

APPLICATION FOR NEW AND RENEWAL ALCOHOLIC BEVERAGE LICENSE

Applicant Name Tammy Reubenbauer - Apple Florida LLC

Business Name Applebee's Neighborhood Grill and Bar

OFFICE USE

	1	/ Date	/ Approv	ved Dis	approved
City Clerk	11/14	Bary	pour		
Code	1 ' '				
Fire					
Police	11-1	4-2024	20		
Commission			00		

EMERGENCY CONTACT INFORMATION

The information requested below is not part of the application but will enable emergency personnel to contact the person who is enlisted in case your business is damaged or someone has entered your business. Please contact 911 at (912) 287-4335 to notify them of any changes to this list. List as many contacts as you wish but at least two are required.

Business Name	Applebee's Neighborhood Grill & Bar						
Physical Addres	s 1901 Memorial Drive, Waycross, GA 31501						
Phone 912-2							
Owner's Name	Apple Florida LLC						
Physical Addres	s 6200 Oak Tree Blvd. Suite 250, Independence, OH 44131						
Phone 216-5							
Emergency Con Phone <u>302-3</u>	tact Dan Schmidt 88-4939						
Emergency Con	tact						
Phone							
Emergency Con	tac1						
Phone							

Revised August 2023

Page 5 of 8



CITY OF WAYCROSS, GEORGIA

P. O. Drawer 99 – 417 Pendleton Street – Waycross, GA 31502 Tele (912) 287-2900 – Fax (912) 287-2946 – jpowell@waycrossga.gov

2025 APPLICATION FOR NEW AND RENEWAL ALCOHOLIC BEVERAGE LICENSE

Applicant Name Mark Smart Sr

#00,2906

Business Name Walgreens #09277

Renewal applications other than E-verify affidavits are due November 15. Renewals submitted after November 15 will be scheduled for Commission meetings after December 31. The privilege to sell alcoholic beverages will cease at midnight on December 31 and will not be reinstated until the renewal

license is approved. E-verify affidavit is due by January 15th of each year. Failure to submit E-verify affidavit will result in license revocation. The applicant is required to submit renewal application in person and provide at least one secure verifiable document, as defined by the Georgia Attorney General, before the application can be processed.

Check all appropriate boxes below:

Type of license Beverage Method of Sale	<u>×</u>	New Beer Consumption on premises	×Y P	Renewal Vine Package sales, not or consumption on	Applica Liquor Private	nt Change
			I Fee	oremises 5 Beer	Wine	Liquor 418.
		Consumption on	premises	\$293.75	\$212.50	\$2,500.00
Package sales, not for consumption on pr			premises	\$243.75	\$175.00	\$1,587.50
		Sale by pri	vate club	\$293.75	\$150.00	\$1,875.00

Applications are to be made by an individual residing in Ware County with a fiduciary relationship to the business.

	ceived uniplaced of	ovoide
Applicant Name Mark A Smart, Sr		
Applicant Address 832 Dyson St	- 19 A.	
City Waycross	State GA	Zip_31503
Phone 912-338-9127	Fax 912-338-984	
Applicant's relationship to business Store	manager	
Applicant SSA	Date of Birth	9/4/62
Applicant E-mail mgr.09277@store.wa	algreens.com	
Business Name Walgreens #09277		
Physical Address 1740 Memorial Dr, W	/aycross, GA 31501	
Mailing Address PO Box 901		
City Deerfield	State IL	Zip 60015
Phone Fax847-368-6525		
Business Owner Walgreen Co.	Property Ow	ner J&P Family LLLP
Year Business Began 2006	Operations Business Type Re	
State License # 0057988	Tax ID # 36-1924	025

Page 1 of 8



CITY OF WAYCROSS, GEORGIA P. O. Drawer 99 – 417 Pendleton Street – Waycross, GA 31502 Tele (912) 287-2900 – Fax (912) 287-2946 – jpowell@waycrossga.gov

APPLICATION FOR NEW AND RENEWAL ALCOHOLIC BEVERAGE LICENSE

Applicant Name Mark A Smart Sr

Business Name Walgreens #09277

OFFICE USE

City Clerk	/ Date	Approved	Disapproved
Code	1/devy c	Apower	
Fire			
Police 11	-14-2024		
Commission		70	

EMERGENCY CONTACT INFORMATION

The information requested below is not part of the application but will enable emergency personnel to contact the person who is enlisted in case your business is damaged or someone has entered your business. Please contact 911 at (912) 287-4335 to notify them of any changes to this list. List as many contacts as you wish but at least two are required.

Business Name Walgreens #09277

Physica	al Address 1740 Memorial Dr, Waycro	oss, GA 31501
Phone	912-338-9127	

Owner's Name Walgreen Co.

Physical Address 106 Wilmot Rd, Deerfield, IL 60015

Phone 847-964-7526

Emergency Contact Walgreen Co. Central Station Phone 800-695-9904

Emergency Contact

Phone

Emergency Contact

Phone

Revised August 2024

Page 5 of 8

Wanchass		-	
P O Drawer 90	TY OF WAYCR(417 Pendleton Street -	DSS, GEORGI	A
Opportunity in every direction.	000 – Fax (912) 287-294	6 – jpowell@wayci	rossga.com
2005 APPLICATION FOR NEW AND RENEWAL			
Applicant Name LARPY LOCKEY,	COMMANDO	ER	#1654
	N POST 51		
Renewal applications other than E-verify affidavit	ts are due Novembe	er 15. Renewals	submitted after
November 15 will be scheduled for Commission m alcoholic beverages will cease at midnight on Decem	iber 31 and will not	be reinstated un	til the renewal
license is approved. E-verify affidavit is due by Jan	uary 15th of each y	year. Failure to	submit E-verify
affidavit will result in license revocation. The app in person and provide at least one secure verifiab	plicant is required	to submit rene	wal application
General, before the application can be processed.	ne document, as de	enned by the G	eorgia Attorney
Check all appropriate boxes below:			All
Type of license New χ Rene	ewal	Applicant	Change
Beverage <u>X</u> Beer <u>X</u> Wind	e .	X Liquor	
	age sales, not	× Private Ch	ıb
	onsumption on dises		1
<i>Fees</i> Consumption on premises	Beer \$293.75	Wine \$212.50	Liquor
Package sales, not for consumption on premises	\$243.75	\$175.00	\$2,500.00 \$1,587.50
Sale by private club	\$293.75	\$150.00	\$1,875.00
Applications are to be made by an individual residing in Ware	County with a fiduciary	relationship to th	e business.
Date NOVEMBER 7. 2024			
Applicant Name LARRY LOCKEY			
Applicant Address 818 SHR989WT ST	-		
City Waycross State	C-A	Zip 31	501
Phone 912-816 -8581 Fax			
Applicant's relationship to business COMMANDO	ER		
Applicant SSN	Date of Birth 🖉	4/09/195	7
Applicant E-mail larry-lockeyeyahos.	COM		
Business Name AMERICAN Legion	POST IN	C	
Physical Address 710 DOROthy St.	Wayeros	5,6A 31	501
Mailing Address V. D. BOX 1693	,		
City Wayeross State	6A		02
Phone Fax			
Business Owner Adverigan Legion POSTSI	Property Owner	Lerican Le	100 Post-S17
Year Business Began NOVEMber 15, 1948 Operations Bus			
State License # 20021319966 Tax	ID#0096	706	1

9



CITY OF WAYCROSS, GEORGIA P. O. Drawer 99 – 417 Pendleton Street – Waycross, GA 31502 Tele (912) 287-2900 – Fax (912) 287-2946 – <u>ipowell@waycrossga.com</u>

APPLICATION FOR NEW AND RENEWAL ALCOHOLIC BEVERAGE LICENSE

Applicant Name	CEMIMANDER	LHNZMY	LOCKEY	
Business Name	AMERLICAN 1-	egion Pos	ST SITINC	

OFFICE USE

Service and the service of the servi	Date	/ Approved	Disapproved
City Clerk	11/14/2024	Aponal	
Code			
Fire		-	
Police	11-14. 2014	39	
Commission		10	

EMERGENCY CONTACT INFORMATION

The information requested below is not part of the application but will enable emergency personnel to contact the person who is enlisted in case your business is damaged or someone has entered your business. Please contact 911 at (912) 287-4335 to notify them of any changes to this list. List as many contacts as you wish but at least two are required.

Physical Address 710 DOROTHY ST. Wayeross 1-4 3131
Business Name <u>AMERICAN LEGION POST SITINC</u> Physical Address <u>TIO DORDHLY ST WAYELOSS, GA 3,501</u> Phone <u>912-816-8581</u>
Owner's Name
Physical Address
Phone
Emergency Contact COMMANDER Larry LOCKEY Phone 912-816-8581
Emergency Contact VICE COMMANDER ERNEST LOCKEY SP.
Emergency Contact VICE COMMANDER ERNEST LOCKEY, SR. Phone 912-282-0808
Emergency Contact TERRI SHITHT Phone 912-281-5346

Revised October 2022

Page 6 of 7



CITY OF WAYCROSS, GEORGIA P. O. Drawer 99 – 417 Pendleton Street – Waycross, GA 31502 Tele (912) 287-2900 – Fax (912) 287-2946 – jpowell@waycrossga.gov

2025 APPLICATION FOR NEW AND RENEWAL ALCOHOLIC BEVERAGE LICENSE

Applicant Name <u>RICHARD</u> MEALISTER SMITH Business Name <u>3</u> GUYS BEVERAGE INC. DBA TWO GUYS BEVERAGE AND TOBACCO

Renewal applications other than E-verify affidavits are due November 15. Renewals submitted after November 15 will be scheduled for Commission meetings after December 31. The privilege to sell alcoholic beverages will cease at midnight on December 31 and will not be reinstated until the renewal

license is approved. E-verify affidavit is due by January 15th of each year. Failure to submit E-verify affidavit will result in license revocation. The applicant is required to submit renewal application in person and provide at least one secure verifiable document, as defined by the Georgia Attorney General, before the application can be processed.

Check all appropriate boxes below:

Type of license Beverage Method of Sale	New Beer Consumption on premises		age sales, not onsumption on	Applicar Liquor Private C	at Change Slub
		Fees	Beer	Wine	Liquor
	Consumption on	premises	\$293.75	\$212.50	\$2,500.00
Package sale:	s, not for consumption on	premises	\$243.75 ′	\$175.00 -	\$1,587.50 -
	Sale by pri	vate club	\$293.75	\$150.00	\$1,875.00

Applications are to be made by an individual residing in Ware County with a fiduciary relationship to the business.

Date <u>10 Bick</u>									
Applicant Name					2 SMIT	и			
Applicant Addre	ssQC	9 LAU	IRGL	গ					
City WAY	cross			State	GA		Zip3150)]	
Phone (9	12) 536	·2687	1	Fa	x		-		
Applicant's relat	ionship to bu	siness	MANA	OER					
Applicant SSN		N.S. Star			_ Date of Bir	thC	0.15.197	19	
Applicant E-mail	4			117479	i@Gmn	11.00	m		
Business Name_	3 Guys	Bever	ABEIL	1C. D8	A TWO 6	urs	BEVERAGE	; AND	TOBACCO
Physical Address	2100	Memo	RIAL	DR.	waycri	১১১	614 31501		
Mailing Address	2100	MEM	RIAL	DR.	WAYCE	2055			
City WA	YCRUSS			State	61A		ZipJUZ	1	
Phone Fax		<u>) 293</u>							
Business Owner	3 Guy	5 Beve	LACE	IMC.	Property C	wner T	wo ouys	INVEST	MENTS INC
Year Business B	sau	.012	Ope	erations Bu	siness Type_	RETA	IL ALCOHO	L AND	TUBACCU
State License #	0062'	コクス			x ID # 20	02160	73327		

Revised August 2024

Page 1 of 8



CITY OF WAYCROSS, GEORGIA P. O. Drawer 99 – 417 Pendleton Street – Waycross, GA 31502 Tele (912) 287-2900 – Fax (912) 287-2946 – <u>ipowell@waycrossga.gov</u>

APPLICATION FOR NEW AND RENEWAL ALCOHOLIC BEVERAGE LICENSE

Applicant Name RICHARD MCALISTER SMITH

BUSINESS Name 3 GUYS BEVERABE INC DBA TWO GUYS BEVERABE IND TOBALCO

OFFICE USE

	, Date	(Approved	Disapproved
City Clerk	11114/2024	- Howell	
Code			
Fire			
Police	11-19-2024	257	
Commission			

EMERGENCY CONTACT INFORMATION

The information requested below is not part of the application but will enable emergency personnel to contact the person who is enlisted in case your business is damaged or someone has entered your business. Please contact 911 at (912) 287-4335 to notify them of any changes to this list. List as many contacts as you wish but at least two are required.

Business Name 3 GUYS BEVERAGE INC TWU GUYS BEVERABE AND TUBACCO
Physical Address 2100 MEMORIAL DR. WAYCRUSS, 64 31501
Phone (912) 293.3023
Owner's Name ZACK FOWLER
Physical Address 3449 CYPRESS CIRCLE, WAYCRUSS, GA 31501
Phone (912) 293.4376
Emergency Contact <u>RIUHARD MCAUSTER SMITH</u> Phone <u>(912) 536 · 2687</u>
Emergency ContactCHRISTING TURNER
Phone (912) 387.6980
Emergency Contact
Phone

Revised August 2024

RESOLUTION NO.

A RESOLUTION OF THE CITY OF WAYCROSS, GEORGIA TO DECLARE AS SURPLUS CERTAIN REAL PROPERTY LOCATED ON N. AUGUSTA AVENUE CONSISTING OF 36.29 ACRES, MAP & PARCEL NUMBER 055A06 001; TO AUTHORIZE SALE OF SAID PROPERTY BY SEALED BIDS OR AUCTION TO THE HIGHEST RESPONSIBLE BIDDER; AND FOR OTHER PURPOSES.

WHEREAS, Official Code of Georgia Annotated, Section 36-37-6 authorizes a municipality to dispose of any real or personal property of such municipality to the highest responsible bidder, either by sealed bids or by auction after due notice has been given; and

WHEREAS, the City of Waycross has identified a parcel of land on N. Augusta Avenue consisting of 36.29 acres, Map & Parcel Number 055A06 001, as city-owned property as being surplus to the needs of the City and has determined it to be in the public interest to offer it for sale; and

WHEREAS, the Purchasing Department desires to offer the aforementioned surplus property for sale to the highest responsible bidder by seal bids or by auction after due notice has been given as provided by law through the City's retained realtor; and

WHEREAS, said matter having been considered.

NOW, THEREFORE, BE IT RESOLVED by the Commission of the City of Waycross that the aforementioned property, N. Augusta Avenue consisting of 36.29 acres, Map & Parcel Number 055A06 001 be and the same is hereby declared to be surplus to the needs of the City of Waycross.

BE IT FURTHER RESOLVED that the Purchasing Department is hereby authorized and directed to advertise the aforementioned property to be sold to the public either by sealed bids or by auction to the highest responsible bidder through the City's retained realtor.

BE IT FURTHER RESOLVED that the Mayor and City Clerk be authorized to sign this Resolution on behalf of the City of Waycross, and to do all the acts and things necessary in order to carry out the purposes and intent of this Resolution.

SO RESOLVED, this 19th day of November, 2024.

CITY OF WAYCROSS, GEORGIA

BY:

MICHAEL-ANGELO JAMES, Mayor

ATTEST:

JACQUALINE POWELL, City Clerk

City of Waycross

Summary of Financial Statements For Funds of the City For The Four Months Ended October 31, 2024

							_			_	
General Fund		Budget		Actual	%	Health Ins.		Budget		Actual	%
Revenue	\$	18,048,053	\$	4,590,312	25.4%	Revenue	\$	2,718,887	\$	925,714	34%
Expenditures	\$	18,048,053	\$	5,780,596	32.0%	Expenditures	\$	2,718,887	\$	696,603	25.6%
Rev. Over Exp.	\$	-	\$	(1,190,284)		Rev. Over Exp.	\$	-	\$	229,111	
			_								
Water/Sewer		Budget		Actual	%	Workers Comp.		Budget		Actual	%
Revenue	\$	7,451,100	\$	3,179,888	42.7%	Revenue	\$	1,183,560	\$	396,671	33.5%
Expenditures	\$	7,451,100	\$	2,852,63 1	38.3%	Expenditures	\$	1,183,560	\$	106,497	9%
Rev. Over Exp.	\$	-	\$	327,257		Rev. Over Exp.	\$	-	\$	290,174	
Storm Water		Budget		Actual	%	Retirement		Budget		Actual	%
Revenue	\$	761,000	\$	251,165	33.0%	Revenue	\$	1,099,648	\$	366,449	33.3%
Expenditures	\$	761,000	\$	172,206	22.6%	Expenditures	\$	1,099,348	\$	279,566	25.4%
Rev. Over Exp.	\$	-	\$	78,959		Rev. Over Exp.	\$	300	\$	86,883	
Waste Mngt.		Budget		Actual	%	Sp.LOST 2014		Budget		Actual	%
Revenue	\$	2,682,295	\$	857,054	32.0%	Revenue	\$	1,010,000	\$	5,949	0.6%
Expenditures	\$	2,682,295	\$	805,234	30.0%	Expenditures	\$	1,010,000	\$	200,537	19.9%
Rev. Over Exp.	\$	-	\$	51,820		Rev. Over Exp.	\$	-	\$	(194,588)	
Garage Fund		Budget		Actual	%	T. SPLOST 2018		Budget		Actual	%
Revenue	\$	468,447	\$	156,149	33.3%	Revenue	\$	5,000,000	\$	3,494	0.1%
Expenditures	\$	468,447	\$	165,516	35.3%	Expenditures	\$	5,000,000	\$	93,150	1.9%
Rev. Over Exp.	\$	•	\$	(9,367)		Rev. Over Exp.	\$	-	\$	(89,656)	
Hotel/Motel											
		Budget		Actual	%	R.T. SPLOST		Budget		Actual	%
Revenue	\$	Budget 596,000	\$	Actual 175,479	% 29.4%	R.T. SPLOST Revenue	\$	Budget 650,702	\$	Actual 91,687	% 14%
	\$ \$		\$ \$						\$ \$		
Revenue		596,000	•	175,479	29.4%	Revenue	\$	650,702			14%
Revenue Expenditures	\$	596,000	\$	175,479 212,159	29.4%	Revenue Expenditures	\$ \$	650,702	\$	91,687	14%
Revenue Expenditures	\$	596,000	\$	175,479 212,159	29.4%	Revenue Expenditures	\$ \$	650,702	\$	91,687	14%
Revenue Expenditures Rev. Over Exp.	\$	596,000 596,000 -	\$	175,479 212,159 (36,680)	29.4% 35.6%	Revenue Expenditures Rev. Over Exp.	\$ \$	650,702 650,702 -	\$	91,687 - 91,687	14% 0.0%
Revenue Expenditures Rev. Over Exp. Auditorium	\$	596,000 596,000 - Budget	\$ \$	175,479 212,159 (36,680) Actual	29.4% 35.6% %	Revenue Expenditures Rev. Over Exp. SPLOST 2023	\$ \$ \$	650,702 650,702 - Budget	\$	91,687 - 91,687 Actual	14% 0.0% %
Revenue Expenditures Rev. Over Exp. Auditorium Revenue	\$ \$ \$	596,000 596,000 - Budget 50,000	\$ \$ \$	175,479 212,159 (36,680) Actual 11,200	29.4% 35.6% % 22.4%	Revenue Expenditures Rev. Over Exp. SPLOST 2023 Revenue	\$ \$ \$	650,702 650,702 - Budget 3,200,000	\$ \$ \$ \$	91,687 - 91,687 Actual	14% 0.0% % 47%
Revenue Expenditures Rev. Over Exp. Auditorium Revenue Expenditures	\$ \$ \$ \$	596,000 596,000 - Budget 50,000 50,000	\$ \$ \$ \$	175,479 212,159 (36,680) Actual 11,200 31,247	29.4% 35.6% % 22.4%	Revenue Expenditures Rev. Over Exp. SPLOST 2023 Revenue Expenditures	\$ \$ \$ \$	650,702 650,702 - Budget 3,200,000 3,200,000	\$ \$ \$ \$	91,687 - 91,687 Actual 1,511,820 -	14% 0.0% % 47%
Revenue Expenditures Rev. Over Exp. Auditorium Revenue Expenditures	\$ \$ \$ \$	596,000 596,000 - Budget 50,000 50,000	\$ \$ \$ \$	175,479 212,159 (36,680) Actual 11,200 31,247	29.4% 35.6% % 22.4%	Revenue Expenditures Rev. Over Exp. SPLOST 2023 Revenue Expenditures	\$ \$ \$ \$	650,702 650,702 - Budget 3,200,000 3,200,000	\$ \$ \$ \$	91,687 - 91,687 Actual 1,511,820 -	14% 0.0% % 47%
Revenue Expenditures Rev. Over Exp. Auditorium Revenue Expenditures	\$ \$ \$ \$	596,000 596,000 - Budget 50,000 50,000	\$ \$ \$ \$	175,479 212,159 (36,680) Actual 11,200 31,247	29.4% 35.6% % 22.4%	Revenue Expenditures Rev. Over Exp. SPLOST 2023 Revenue Expenditures Rev. Over Exp.	\$ \$ \$ \$	650,702 650,702 - Budget 3,200,000 3,200,000	\$ \$ \$ \$	91,687 - 91,687 Actual 1,511,820 - 1,511,820	14% 0.0% % 47% 0.0%
Revenue Expenditures Rev. Over Exp. Auditorium Revenue Expenditures	\$ \$ \$ \$	596,000 596,000 - Budget 50,000 50,000	\$ \$ \$ \$	175,479 212,159 (36,680) Actual 11,200 31,247	29.4% 35.6% % 22.4%	Revenue Expenditures Rev. Over Exp. SPLOST 2023 Revenue Expenditures Rev. Over Exp. ARPA-3 Years	\$ \$ \$ \$ \$	650,702 650,702 - Budget 3,200,000 3,200,000 - Budget	\$ \$ \$ \$ \$	91,687 - 91,687 Actual 1,511,820 - 1,511,820 Actual	14% 0.0% % 47% 0.0%

Notes:

1) All the summaries above are for the time period indicated in the heading at the top of the page with the exception for the bottom right summary that is for the life of the ARPA budget for 3 years so far.

Rev. Over Exp. \$

.

\$ 1,744,650

2) The "Rev. Over Exp." above stands for Revenue Over Expenditures and the amount is the excess amount of revenue over expenditures. If the amount is in brackets it indicates the expenditures amount is in excess of the revenue amount.

City of Waycross Financial Report Fiscal Year 2025-- October 2024 Monthly Financial Report

Percentage 33.33%

Prepared By: HALEY RIGDON

General Fund Revenues		Budget		Received	%	Expenditures by Departments	I	Budget	F	Expended	%
City Taxes & License	- \$	14,065,335	\$	3,325,680	23.64%		\$	72,059	\$	10,928	15.2%
Alcohol Wholesale Tax	s	320,000		102,873		Commission	ŝ	149,283	s	26,174	17.5%
Permits	\$	94,150		44,915		City Elections	Ŝ	10,000	Ť		0.0%
Intragovernmental Rev	ŝ	45,000	ا ت			City Attorney	Ŝ	130,000	\$	38,420	29.6%
Cemetery Revenue	5	145,000	\$	41,360		City Auditor	\$	42,000	Ť		0.0%
Miscellaneous Revenue	s	60,000	\$	8,562		Ware County Tax Commissioner	\$	30,000			0.0%
Interest Income	\$	225,000	\$	23,434		Municipal Court Judge	\$	72,000	\$	23,635	32.8%
Police Revenue	\$	30,000	\$	17,329		City Manager	\$		\$	124,204	33.1%
Miscellaneous Fees	\$		\$	14,237		IT Operations	\$	453,150	\$	112,458	24.8%
Fines & Forfeiture Rev	\$	221,000	\$	78,065	35.32%	Finance Administration	\$	232,134	\$	80,027	34.5%
Reimbursable/Intra Fund	\$	2,801,568	\$	933,856	33.33%	Purchasing /Warehouse/City Hall	\$	235,620	\$	79,793	33.9%
						Accounting	\$	458,515	\$	146,841	32.0%
						Human Resource	\$	344,040	\$	108,946	31.7%
						Police Administrative	\$	407,845	\$	153,104	37.5%
······································						Criminal Investigation	\$	696,134	\$	206,585	29.7%
						Uniform Patrol	\$	2,826,460	\$	947,509	33.5%
						Support Service	\$	1,018,828	\$	331,315	32.5%
						Training/Personnel	\$	143,723	\$	49,610	34.5%
						SWAT (Special Operations)	\$	518,537	\$	192,512	37.1%
						Fire	\$	4,541,862	\$	1,524,503	33.6%
						Public Works Office	\$	221,908	\$	74,549	33.6%
						Highway & Streets	\$	1,791,359		536,131	29.9%
						Cemetery	\$	411,597	\$	102,957	25.0%
						Animal Control	\$	364,028	\$	116,430	32.0%
						Comm Imp - Inspections	\$	398,903	\$	112,868	28.3%
						Comm Imp - Administration	\$	190,485	\$	65,780	34.5%
						Engineering	\$	433,021	\$	128,668	29.7%
						Traffic Engineering	\$	273,614	\$	72,027	26.3%
						Public Buildings	\$	320,350	\$	122,515	38.2%
						Street Lights	\$	405,000	\$	143,003	35.3%
						Interfund Transfer	\$	265,437	\$	88,479	33.3%
						Non-Operating Contributions	\$	78,000	\$	25,238	32.4%
						Non-Operating	\$	136,600	\$	35,386	25.9%
TOTAL	S	18,048,053		\$4,590,312	25.43%	TOTAL		\$18,048,053		\$5,780,596	32.0%

Received Over/(Under) Expended

City of Waycross Financial Report Fiscal Year 2025-- October 2024 Monthly Financial Report

Percentage 33.33% Prepared By: HALEY RIGDON

Water/Sewer Fund Revenue	T	Budget		Received	%	Expenditures by Departments		Budget	1	Expended	%
Utility Service Fees	5	5,300,000	S	1,809,547		Water Plant	ŝ	3,783,119	S	1,288,558	34.19
	1 s	4,000	ŝ	5,070		Non-Operating	ŝ	3,667,981	_	1,564,073	42.69
Water Taps		9,000	s S	1.216	13,51%		•	3,007,781		1,304,073	42.07
Sewer Taps	S	9,000	3	1,210	13,3176						
Contract Extension		100.000		06.063	00 (/0)						
Reinstatement Charges	S	130,000	\$	26,853	20.66%						
Misc: Water & Sewer	S	300,000	\$	745,967	248.66%						
CIB Interest	S	100	_		0.00%						
Loads to Disposal	S	1,300,000	\$	447,866	34.45%						
Disconnect Fee	S	120,000	\$	26,573	22.14%						
Account Setup Fee	S	15,000	S	4,170	27.80%						
Collections Revenue	\$	500			0.00%						
Sewer Fees-Satilla W/S Auth	S	270,000	\$	111,822	41.42%						
Return Check Fees	S	2,500	\$	805	32.20%						
Utility Site Rental Fcc											
Fund Balance											
TOTAL	S	7,451,100	S	3,179,888	42.68%	TOTAL		\$7,451,100		\$2,852,631	38.3
	-										
Received Over/(Under) Expended			S	327,257	-						
Received Over/(Under) Expended	- <u></u>		S		96	Expanditures by Departments	1	Budget		Expended	%
Received Over/(Under) Expended Storm Water Fund Revenue	T	Budget		Received	<u>%</u> 33.41%	Expenditures by Departments Perconal Services	5	Budget 391 680 00		Expended	<u>%</u> 29.83%
Received Over/(Under) Expended Storm Water Fund Revenue Residential Fee	\$	Budget 214,000.00	\$	Received 71,508.00	33.41%	Personal Services	\$	391,680.00	s	116,857.06	29.83%
Received Over/(Under) Expended Storm Water Fund Revenue	T	Budget	\$	Received	33.41%	Personal Services Operating Expenses	S	391,680.00 177,550.00	S S	116,857.06 40,774.82	29.83% 22.97%
Received Over/(Under) Expended Storm Water Fund Revenue Residential Fee	\$	Budget 214,000.00	\$	Received 71,508.00	33.41%	Personal Services	-	391,680.00	S S	116,857.06	29.83%
Received Over/(Under) Expended Storm Water Fund Revenue Residential Fee	\$	Budget 214,000.00	\$	Received 71,508.00	33.41%	Personal Services Operating Expenses	S	391,680.00 177,550.00	S S	116,857.06 40,774.82	29.83% 22.97%
Received Over/(Under) Expended Storm Water Fund Revenue Residential Fee	\$	Budget 214,000.00	\$	Received 71,508.00	33.41%	Personal Services Operating Expenses Capital Outlay	S	391,680.00 177,550.00	\$ \$ \$	116,857.06 40,774.82	29.83% 22.97%
Received Over/(Under) Expended Storm Water Fund Revenue Residential Fee Non Residential Fee	\$ \$	Budget 214,000.00 547,000.00	\$	Received 71,508.00 179,656.77	33.41% 32.84%	Personal Services Operating Expenses Capital Outlay	S	391,680.00 177,550.00 191,770.00	\$ \$ \$	116,857.06 40,774.82 14,574.55	29.83% 22.97% 7.60%
Received Over/(Under) Expended Storm Water Fund Revenue Residential Fee Non Residential Fee TOTAL Received Over/(Under) Expended	\$ \$	Budget 214,000.00 547,000.00 761,000	\$ \$ \$	Received 71,508.00 179,656.77 251,165 78,958.34	33.41% 32.84% 33.00%	Personal Services Operating Expenses Capital Outlay TOTAL	S	391,680.00 177,550.00 191,770.00 \$761,000	\$ \$	116,857.06 40,774.82 14,574.55 \$172,206	29.83% 22.97% 7.60% 22.63
Received Over/(Under) Expended Storm Water Fund Revenue Residential Fee Non Residential Fee TOTAL Received Over/(Under) Expended Waste Management Revenue	\$ \$ \$ \$	Budget 214,000.00 547,000.00 761,000 Budget	\$ \$ \$	Received 71,508.00 179,656.77 251,165 78,958.34 Received	33.41% 32.84% 33.00%	Personal Services Operating Expenses Capital Outlay TOTAL Expenditures by Departments	\$	391,680.00 177,550.00 191,770.00 \$761,000 Budget	\$	116,857.06 40,774.82 14,574.55 \$172,206 Expended	29.83% 22.97% 7.60% 22.63 %
Received Over/(Under) Expended Storm Water Fund Revenue Residential Fee Non Residential Fee TOTAL Received Over/(Under) Expended Waste Management Revenue Residential Garbage	\$ \$ \$ \$	Budget 214,000.00 547,000.00 761,000 Budget 1,016,345	\$ \$ \$ \$	Received 71,508.00 179,656.77 251,165 78,958.34 Received 328,017	33.41% 32.84% 33.00% % 32.3%	Personal Services Operating Expenses Capital Outlay TOTAL Expenditures by Departments Garbage/Yard Trash Collections	\$ \$ 	391,680.00 177,550.00 191,770.00 \$761,000 Budget 1,528,120	\$ \$ \$	116,857.06 40,774.82 14,574.55 \$172,206 Expended 449,095	29.83% 22.97% 7.60% 22.63 22.63
Received Over/(Under) Expended Storm Water Fund Revenue Residential Fee Non Residential Fee TOTAL Received Over/(Under) Expended Waste Management Revenue Residential Garbage	\$ \$ \$ \$	Budget 214,000.00 547,000.00 761,000 Budget 1,016,345 500,300	S S S S S S	Received 71,508.00 179,656.77 251,165 78,958.34 Received	33.41% 32.84% 33.00% % 32.3% 32.4%	Personal Services Operating Expenses Capital Outlay TOTAL Expenditures by Departments Garbage/Yard Trash Collections Brown/White Goods Coll.	\$ \$ 	391,680.00 177,550.00 191,770.00 \$761,000 Budget 1,528,120 45,000	S S S	116,857.06 40,774.82 14,574.55 \$172,206 \$172,206 Expended 449,095 12,524	29.83% 22.97% 7.60% 22.63 % 22.63 % 29.4 27.8
Received Over/(Under) Expended Storm Water Fund Revenue Residential Fee Non Residential Fee TOTAL Received Over/(Under) Expended Waste Management Revenue Residential Garbage Frash Revenue	\$ \$ \$ \$	Budget 214,000.00 547,000.00 761,000 Budget 1,016,345	\$ \$ \$ \$	Received 71,508.00 179,656.77 251,165 78,958.34 Received 328,017	33.41% 32.84% 33.00% % 32.3% 32.4%	Personal Services Operating Expenses Capital Outlay TOTAL Expenditures by Departments Garbage/Yard Trash Collections	\$ \$ 	391,680.00 177,550.00 191,770.00 \$761,000 Budget 1,528,120	S S S	116,857.06 40,774.82 14,574.55 \$172,206 Expended 449,095	29.83% 22.97% 7.60% 22.63 22.63 % 29.4 29.4 27.8 30.6
Received Over/(Under) Expended Storm Water Fund Revenue Residential Fee Non Residential Fee TOTAL Received Over/(Under) Expended	S S S S S S	Budget 214,000.00 547,000.00 761,000 Budget 1,016,345 500,300	S S S S S S	Received 71,508.00 179,656.77 251,165 78,958.34 Received 328,017 161,878	33.41% 32.84% 33.00% % 32.3% 32.4% 32.3%	Personal Services Operating Expenses Capital Outlay TOTAL Expenditures by Departments Garbage/Yard Trash Collections Brown/White Goods Coll.	\$ \$ 	391,680.00 177,550.00 191,770.00 \$761,000 Budget 1,528,120 45,000	5 5 5 5 5 5 5 5 5 5 5 5 5 5 5 5 5 5 5	116,857.06 40,774.82 14,574.55 \$172,206 \$172,206 Expended 449,095 12,524	29.83% 22.97% 7.60% 22.63
Received Over/(Under) Expended Storm Water Fund Revenue Residential Fee Non Residential Fee TOTAL Received Over/(Under) Expended Waste Management Revenue Residential Garbage Trash Revenue Commercial Dumpster Fees	\$ \$ \$ \$ \$ \$ \$ \$	Budget 214,000.00 547,000.00 761,000 Budget 1,016,345 500,300 1,072,000	S S S S S S S S	Received 71,508.00 179,656.77 251,165 78,958.34 Received 328,017 161,878 346,509	33.41% 32.84% 33.00% % 32.3% 32.4% 32.3% 21.0%	Personal Services Operating Expenses Capital Outlay TOTAL Expenditures by Departments Garbage/Yard Trash Collections Brown/White Goods Coll. Dumpster Collection	\$ \$ \$ \$ \$ \$ \$	391,680.00 177,550.00 191,770.00 \$761,000 Budget 1,528,120 45,000 995,200	5 5 5 5 5 5 5 5 5 5 5 5 5 5 5 5 5 5 5	116,857.06 40,774.82 14,574.55 \$172,206 \$172,206 Expended 449,095 12,524 304,938	29.83% 22.97% 7.60% 22.63 22.63 % 29.4 27.8 30.6 37.1
Received Over/(Under) Expended Storm Water Fund Revenue Residential Fee TOTAL Received Over/(Under) Expended Waste Management Revenue Residential Garbage Trash Revenue Commercial Dumpster Fees Reinstatement Fees	S S S S S S S S	Budget 214,000.00 547,000.00 761,000 Budget 1,016,345 500,300 1,072,000 45,000	5 5 5 5 5 5 5 5	Received 71,508.00 179,656.77 251,165 78,958.34 Received 328,017 161,878 346,509 9,457	33.41% 32.84% 33.00% % 32.3% 32.4% 32.3% 21.0%	Personal Services Operating Expenses Capital Outlay TOTAL Expenditures by Departments Garbage/Yard Trash Collections Brown/White Goods Coll. Dumpster Collection Landfill Closure Non-Operating	\$ \$ 	391,680.00 177,550.00 191,770.00 \$761,000 Budget 1,528,120 45,000 995,200 18,000	5 5 5 5 5 5 5 5 5 5 5 5 5 5 5 5 5 5 5	116,857.06 40,774.82 14,574.55 \$172,206 \$172,206 Expended 449,095 12,524 304,938 6,686	29.83% 22.97% 7.60% 22.63 % 22.63 % 29.4 27.8 30.6 37.1
Received Over/(Under) Expended Storm Water Fund Revenue Residential Fee Non Residential Fee TOTAL Received Over/(Under) Expended Waste Management Revenue Residential Garbage Trash Revenue Commercial Dumpster Fees Reinstatement Fees Container Deposit	S S S S S S S S S	Budget 214,000.00 547,000.00 761,000 Budget 1,016,345 500,300 1,072,000 45,000 325	5 5 5 5 5 5 5 5 5 5 5 5 5	Received 71,508.00 179,656.77 251,165 78,958.34 Received 328,017 161,878 346,509	33.41% 32.84% 33.00% % 32.3% 32.4% 32.3% 21.0% 0.0%	Personal Services Operating Expenses Capital Outlay TOTAL Expenditures by Departments Garbage/Yard Trash Collections Brown/White Goods Coll. Dumpster Collection Landfill Closure Non-Operating	\$ \$ 	391,680.00 177,550.00 191,770.00 \$761,000 Budget 1,528,120 45,000 995,200 18,000	5 5 5 5 5 5 5 5 5 5 5 5 5 5 5 5 5 5 5	116,857.06 40,774.82 14,574.55 \$172,206 \$172,206 Expended 449,095 12,524 304,938 6,686	29.83% 22.97% 7.60% 22.63 22.63 % 29.4 29.4 27.8 30.6

Budget	Received		Expenditures	Budget	Expended	%
\$0	\$3,209	0.00%	WPD-Info Technology Exp	\$0		0.00%
	\$3,209					
Budget	Received		Expenditures	Budget	Expended	%
\$468,447	\$156,149	33.3%	Garage Fund Operations	\$468,447	\$165,516	35.3%
	-\$9,367					
	S0 Budget	SO \$3,209 \$3,209 Budget Received	\$0 \$3,209 0.00% \$3,209 Budget Received \$468,447 \$156,149 33.3%	\$0 \$3,209 0.00% WPD-Info Technology Exp \$3,209 \$3,209 Budget Received Expenditures \$468,447 \$156,149 33.3% Garage Fund Operations	S0 \$3,209 0.00% WPD-Info Technology Exp \$0 \$3,209 \$3,209 \$3,209 \$0 \$0 Budget Received Expenditures Budget \$468,447 \$156,149 33.3% Garage Fund Operations \$468,447	\$0 \$3,209 0.00% WPD-Info Technology \$0 \$0 \$3,209 \$3,209 \$3,209 \$0

City of Waycross Financial Report Fiscal Year 2025-- October 2024 Monthly Financial Report

Percentage 33.33%

Prepared By: HALEY RIGDON

Hotel/Motel Fund	Budget	Received	%	Expenditures by Departments	Budget	Expen	led	%
Hotel/Motel Tax	\$ 530,000	\$ 153,466	29.0%	Personal Services	\$ 88,014	\$ 4	4,145	50.2%
Hotel/Motel Tax via Internet	\$ 40,000	\$ 17,572	43.9%	General Operating	\$ 507,986	\$ 16	8,014	33.1%
Tourism	\$ 26,000	\$ 4,440	17.1%					
TOTAL	\$ 596,000	\$ 175,479	29.4%	ΤΟΤΑΙ	\$596,000	\$2	12,159	35.6%
Received Over/(Under) Expended		\$ (36,680)						

City of Waycross Financial Report Fiscal Year 2025 October 2024 **Monthly Financial Report** Percentage -33.33% Prepared By: HALEY RIGDON

Special Local Option Sales Tax 2014

SPLOST 2014		Budget			Expenditures by Projects		Budget	E	xpended	%	
Sales Tax Revenue	S	•				Engineering Projects			\$	29,011	
Interest Earned	\$	9,000	\$	5,949	66.10%	Heavy Equipment					
						Public Safety and Special					
Fund Balance	\$	1,001,000			0.00%	Purpose Vehicle Fleet					
Splost 2014 Revenue						DWDA Projects					
						Public Facility Imp, Demo &					
Reimb						Proper Acq	S	950,000	\$	165,104	17.4%
						Water/Sewer Rehab					
						Information Technology	T				
						Public Works Facility	1				
						City Parks Improvements	\$	60,000	\$	6,421	10.7%
TOTAL	S	1,010,000	S	5,949	0.6%	TOTAL	1	\$1,010,000	s	200,537	19.9%

Received Over/(Under) Expended

\$ (194,588)

Transportation Special Local Option Sales Tax 2018-2023

TSPLOST		Budget		leceived	%	Expenditures by Projects		Budget		spended	%	
Sales Tax Revenue						Professional Services	5	5,000,000	\$	93,150	1.9%	
Interest Earned	\$	14,300	\$	3,494	24.44%	Advertising					0.00%	
Fund Balance						Contract Services					0.00%	
Misc Revenue					·	Bank Statement Charges						
Special Purpose Tax	\$	4,985,700			0.0%							
Reserved										1		
TOTAL	S	5,000,000	\$	3,494	0.1%	TOTAL		\$5,000,000	\$	93,150	1.9%	
Received Over/(Under) Expende	ed		\$	(89,656)	······································							

Regional Transportation Special Local Option Sales Tax

TSPLOST		Budget	R	leceived	%	Expenditures by Projects	Budget	Expended	%
Sales Tax Revenue						Professional Services	\$ 607,293		0.0%
Interest Earned	5	702	\$	256	36.4%	Advertising			0.00%
Fund Balance	\$	300,000				Contract Services			0.00%
Special Purpose Tax	5	350,000	\$	91,432	26.1%	Lease Purchase	\$ 43,409		
Misc Revenue									
TOTAL	5	650,702	S	91,687	14.1%	TOTAL	\$650,702	S -	0.0%
Dessived Owerfilleday) For			-	01 697					

Received Over/(Under) Expended

\$ 91,687

City of Waycross Financial Report Fiscal Year 2025 October 2024 Monthly Financial Report Percentage =33.33% Prepared By: HALEY RIGDON

.

City Auditorium

REVENUE		Budget	F	leceived	%	EXPENDITURES		Budget	E	pended	%
Rental Income	S	37,000	S	6,250	16.9%	Personal Services	\$	12,918	s	9,320	72,1%
Cleaning Fee	5	13,000	S	4,950	38.1%	Operating Expenses	\$	37,082	\$	21,927	59.1%
Total	S	50,000	S	11,200	22.4%	Total	S	50,000	s	31,247	62.5%
Received Over/(Under) Ex	pended		\$	(20,047)							

Received Over/(Under) Expended

Health Insurance Fund

REVENUE		Budget	F	Received	%	EXPENDITURES		Budget	E	xpended	%
Interest					0.0%	Insurance Premiums	\$	2,590,887	\$	689,614	26.6%
Reserve CIB - Int					0.0%	Administrating Fees	\$	13,000	\$	2,994	23.0%
Ins - City Premium	S	2,109,906	\$	703,302	33.3%	UMR Stop/Loss Reinsurance					
Misc Revenue	Ŝ	978			0.0%	Broker Fees					
Ins - Employee Premium	\$	484,743	\$	176,009	36.3%	UMR Insurance Claims					_
Ins- Retired Premium	S	1,490	\$	1,929	129.5%	Ins- Miscellaneous	\$	25,000	\$	3,995	16.0%
Ins - City Life	\$	24,299	S	8,850.69	36.4%	Voluntary Premiums	\$	90,000			0.0%
Voluntary Premiums	S	97,471	\$	35,623	36.5%	PCORI Fee/Transition Fee					
Health Saving Account					0.0%	Health Savings Account					
Total	S	2,718,887	S	925,714	34.0%	Total	S	2,718,887	\$	696,603	25.6%
Received Over/(Under) Expen	ded		\$	229,111							

Workers Compensation Fund

REVENUE		Budget	F	Received	%	EXPENDITURES		Budget	E	xpended	%
Miscellaneous Revenue			\$	2,151	0.00%	Premiums	\$	561,572.00			0.0%
Worker's Comp Interest					0.00%	Claims	S	613,974.00	\$	75,009	12.2%
All Fund Contribution	5	1,183,560	\$	394,520	33.3%	Administrative Cost	\$	8,014.00	\$	31,488	392.9%
			<u> </u>			Reserve for Cláims					0.00%
Total	S	1,183,560	S	396,671	33.5%	Total	\$	1,183,560	S	106,497	9.0%
Received Over/(Under) Exp	ended		\$	290,174							

Retirement Fund

REVENUE		Budget	I	Received	%	EXPENDITURES		Budget	E	xpended	%
Retirement Contribution	\$	1,099,348	Ś	366,449	33.3%	Retirement Payments	S	1,099,348	\$	279,566	25.4%
Total	S	1,099,348	S	366,449	33.3%	Total	S	1,099,348	s	279,566	25.4%
Received Over/(Under) Expen	nded		\$	86,883							

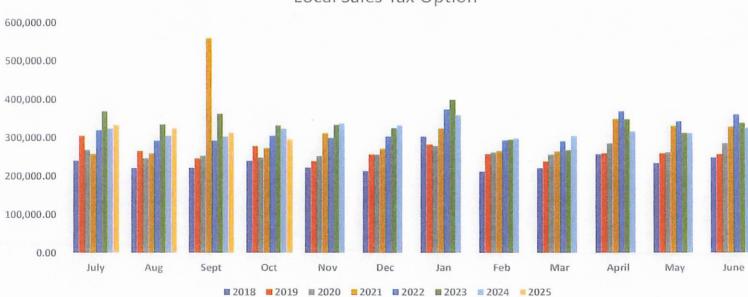
Local Option Sales Tax Report

Month	FY-18	FY-19	FY-20	FY-21	FY-22	FY-23	FY-24	FY-25
	THE REAL PROPERTY OF	Participation (
July	304,826.85	268,749.09	261,746.24	257,717.13	320,335.35	369,659.18	325,275.48	334,744.10
August	240,883.54	247,139.82	265,984.36	260,322.08	293,081.81	335,502.71	305,917.47	325,727.92
September	246,241.83	252,683.32	262,150.95	559,975.14	293,279.51	363,025.30	302,830.15	313,620.40
October	299,184.27	248,797.76	278,869.46	273,938.00	304,923.32	332,920.13	324,185.83	296,876.25
November	239,144.11	252,016.38	269,838.57	312,149.91	298,603.81	334,458.37	339,070.30	
December	257,069.33	256,515.49	283,507.22	271,287.87	303,134.71	326,214.74	333,746.44	
January	352,230.27	278,884.66	296,549.41	325,387.97	374,167.43	399,597.07	360,457.49	
February	257,762.01	262,635.45	244,766.06	266,402.21	294,069.54	294,944.51	297,956.96	
March	238,533.06	256,659.47	254,889.07	264,505.04	290,671.71	268,014.83	305,782.01	
April	260,491.65	284,885.09	295,822.25	349,586.75	369,210.63	349,045.30	316,628.75	
May	278,398.64	262,519.36	259,397.73	332,596.85	342,763.46	312,632.75	312,453.30	
June	257,015.83	285,175.30	275,906.02	329,429.25	360,734.02	339,681.11	326,615.04	
Total	3,231,781.39	3,156,661.19	3,249,427.34	3,803,298.20	3,844,975.30	4,025,696.00	3,850,919.22	1,270,968.67
Budget	3,159,314.00	3,210,000.00	3,210,001.00	3,210,002.00	3,280,000.00	3,650,000.00	4,021,106.00	4,021,106.00
Difference	72,467.39	-53,338.81	39,426.34	593,296.20	564,975.30	375,696.00	(170,186.78)	(2,750,137.33)

Budget FY-24

4,021,106.00	YTD FY-25	1,270,968.67	=	31.6%
	YTD Proj.		=	33.3%
	Difference	(Over/Under)	=	-1.7%

	2018	2019	2020	2021	2022	2023	2024	2025
July	241,194.92	304,826.85	268,749.09	257,717.13	320,335.35	369,659.18	325,275.48	334,744.10
Aug	220,816.89	265,984.36	247,139.82	260,322.08	293,081.81	335,502.71	305,917.47	325,727.92
Sept	222,253.91	246,241.83	252,683.32	559,975.14	293,279.51	363,025.30	302,830.15	313,620.40
Oct	240,373.86	278,869.46	248,797.76	273,938.00	304,923.32	332,920.13	324,185.83	296,876.25
Nov	222,995.42	239,144.11	252,016.38	312,149.91	298,603.81	334,458.37	339,070.30	1
Dec	213,507.16	257,069.33	256,515.49	271,287.87	303,134.71	326,214.74	333,746.44	-
Jan	303,168.01	282,952.27	278,884.66	325,387.97	374,167.43	399,597.07	360,457.49	-
Feb	212,212.91	257,762.01	262,635.45	266,402.21	294,069.54	294,944.51	297,956.96	CY425 C - 123
Mar	221,800.73	238,533.06	256,659.47	264,505.04	290,671.71	268,014.83	305,782.01	-
April	257,371.60	260,491.65	284,885.09	349,586.75	369,210.63	349,045.30	316,628.75	
May	234,229.09	259,397.73	262,519.36	332,596.85	342,763.46	312,632.75	312,453.30	
June	248,934.02	257015.83	285,175.30	329,429.25	360,734.02	339,681.11	326,615.04	-



Local Sales Tax Option

2023 SPLOST FY 2025

Month	Total Reve (City/Coun	a fail the share of the	City	County	Month of Sales
			ony		
July	792,24	12.05	396,121.03	396,121.03	June
August	771,89	98.70	385,949.35	385,949.35	July
September	754,76	52.42	377,381.21	377,381.21	August
October	704,73	36.46	352,368.23	352,368.23	September
November			0.00	0.00	October
December			0.00	0.00	November
January			0.00	0.00	December
February			0.00	0.00	January
March			0.00	0.00	February
April			0.00	0.00	March
May			0.00	0.00	April
June			0.00	0.00	May
Total	3,023,63	39.63	1,511,819.82	1,511,819.82	
Budget for 2023 SPLOST			3,200,000.00		
Difference			1,688,180.19		

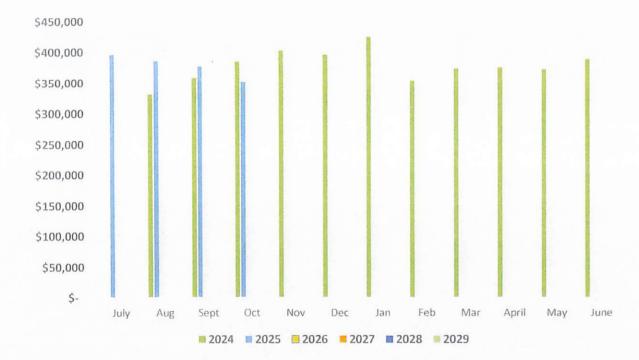
Budget FY-25

3,200,000.00

47.2%

33.3% 13.9%

	2024	1	2025	20	26	2027	202	8 2029
July		\$	396,121		1.1			Conner Profile
Aug	\$ 330,952	\$	385,949					<u>此。二、"我,</u> "在18月
Sept	\$ 358,262	\$	377,381					COLUMN TO MARK
Oct	\$ 384,687	\$	352,368					Section Secure
Nov	\$ 402,440						STROUGH I	A REPORT OF THE
Dec	\$ 395,709		1. The second			전 문 전		Station of The Area
Jan	\$ 424,351							Contraction of the second
Feb	\$ 353,775							a sublime a
Mar	\$ 373,154				1.18		Charles and	ALL THE TOP OF
April	\$ 375,504							
May	\$ 372,408	3						
June	\$ 388,129)		Lange St.	No.	Same and		State of the second second
	\$ 4,159,370	\$	1,511,820	\$.	. \$	-	\$ -	\$ -



Hote	l and M	otel Tax	Report		States The						
Revenue received October FY 25											
Month	FY-20	FY-21	FY-22	FY-23	FY-24						
July	38,186.73	27,521.01	40,478.06	43,519.85	46,442.10						
August	35,147.24	34,017.34	40,362.12	44,039.35	46,473.92						
September	38,012.20	27,930.96	35,053.03	46,186.32	41,943.45						
October	37,738.86	28,908.98	37,645.76	42,564.97	47,339.66						
November	37,722.16	23,663.84	39,684.31	47,522.17	51,092.25						
December	36,346.83	32,639.20	40,838.60	47,575.47	41,660.66						
January	31,359.51	20,584.19	33,148.36	32,665.52	35,194.41						
February	32,716.39	24,722.89	35,536.14	37,041.95	39,377.82						
March	37,497.04	31,922.28	40,313.47	43,104.46	40,416.52						
April	38,114.75	36,627.79	48,652.79	55,312.37	51,482.42						
May	20,534.18	38,973.76	50,196.39	48,712.30	51,628.68						
June	25,738.81	40,631.99	46,548.52	50,958.14	43,334.57						
TOTAL	409,114.70	368,144.23	488,457.55	539,202.87	536,386.46						
RRENT YEAR BUDGET	362,000.00	402,000.00	420,000.00	475,000.00	511,674.00						
DIFFERENCE	47,114.70	(33,855.77)	68,457.55	64,202.87	24,712.46						
Tourism Portion	163,645.88	147,257.69	195,383.02	215,681.15	214,554.58						
General Fund Portion	245,468.82	220,886.54	293,074.53	323,521.72	321,831.88						

						Fisca Mon	l Year 20 thly Fina	Financial Report 25October ncial Report =33.33%						
Revenues Budget Received Monthly % Expenditures Budget Expended										N	Ionthly	%		
Hotel/Motel Revenue	\$	530,000	\$	153,466	\$	39,590	29.0%	Personal Services	\$	88,014	\$ 44,145	\$	15,375	50.2%
						1.1.1.2.1.3		Maint/Tech Service	\$	3,000			101222	
Hotel/Motel via Internet F	\$	40,000	\$	17,572	\$	4,782.40	43.9%	Liability Insurance	\$	2,760	\$ 920	\$	230	33.3%
Fund Balance								Communication						0.0%
TOURISM	\$	26,000	\$	4,440				Advertising	\$	77,226	\$ 28,499	\$	4,677	36.9%
								Business Travel	\$	4,500				0.0%
								Business Training	\$	4,500				0.0%
								Promotional Items	\$	15,000	\$ 3,988			26.6%
								General Operating	\$	4,000	\$ 2,012			50.3%
-								Gas						
								TCT Projects	\$	40,000	\$ 25,021	\$	7,000	62.6%
		_						General Fund Reim.	\$	357,000	\$ 107,573	\$	26,623	30.1%
TOTAL		\$596,000		\$175,479	1000	\$44,372	29.4%	TOTAL		\$596,000	\$212,159		\$53,905	35.6%

City of Waycross U.S. Treasury Bills As Of October 31, 2024

-

Issue	Maturity	Yield	Amount
United States Treasury Bills	11/14/24	5.206%	717,485.23
United States Treasury Bills	12/12/24	÷ 5.192%	734,099.08
United States Treasury Bills	01/23/25	4.910%	738,532.93
Total		\$	2,190,117.24

Notes:

These funds are set aside to compliment the bank operating account that is used for normal operations of the City. The amounts above represent less than 2 months of expenses for the operating budget.

C.C. McCray City Auditorium Statement of Revenue and Expenses For The Four Months Ended October 31, 2024 (Unaudited - For Internal Use Only)

RENTAL INCOME CLEANING FEES TOTAL REVENUES	\$ 6,250.00 4,950.00	\$	11,200.00
SALARIES	8,727.50		
SOCIAL SECURITY	592.50		
PROFESSIONAL SERVICES	108.95		
REPAIRS/MAINT BLDG	286.49		
LIABILITY INSURANCE	366.68		
COMMUNICATION	46 4.75		
GENERAL OPERATING	443.28		
UTILTIES	20,256.48		
TOTAL EXPENSES		••••••	31,246.63
EXCESS OF REVENUES			
OVER EXPENSES (EXPENSES			
OVER REVENUES)		\$	(20,046.63)

•

C.C. McCray City Auditorium Rental Revenue For The Four Months EndedOctober 31, 2024 (Unaudited - For Internat Use Only)

,	· · · · · · · · · · · · · · · · · · ·	
Date	Customer	Amount
Rental Incon	ne	
07/08/24	EROS SEPULVEDA	500.00
07/24/24	PRISCILLA LEWIS - WEDDING	500.00
08/02/24	BERNALDINO CARRILLO CERRANO	250.00
08/07/24	TABITHA THOMAS	650.00
08/07/24	MONTSERRATH DIAZ	500.00
08/12/24	ABIGAIL ARREDORDO	500.00
08/13/24	EMBELLUSH CHRISTINA CALDWELL	150.00
08/14/24	SOUTH GA WOMEN'S CENTER	400.00
08/14/24	SOUTH GA WOMEN'S CENTER	150.00
08/16/24	H&A FARMS	400.00
08/16/24	H&A FARMS	150.00
09/05/24	LETICIA GONZALES	500.00
09/09/24	CHAMBER OF COMMERCE	1100.00
10/28/24	ROCKY PATEL	500.00
	Total Rental Income	\$ 6,250.00
Cleaning Fee	Revenue	
07/08/24	FANNIE LOCKEY - FLYNN CITY	350.00
	EROS SEPULVEDA	450.00
07/18/24	JOSE LUIS PEREZ	100.00
07/24/24	PRISCILLA LEWIS - WEDDING	450.00
08/07/24	TABITHA THOMAS	450.00
08/07/24	MONTSERRATH DIAZ	450.00
08/14/24	SOUTH GA WOMEN'S CENTER	450.00
08/16/24	H&A FARMS	450.00
09/09/24	CHAMBER OF COMMERCE	450.00
09/17/24	BETHESDA	400.00
09/24/24	CHELSIE CARTER	500.00
10/28/24	ROCKY PATEL	450.00
	Total Cleaning Fee Revenue	\$ 4,950.00

.

C.C. McCray City Auditorium City Auditorium Users That Do Not Pay Rent For The Four Months Ended October 31, 2024 (Unaudited - For Internal Use Only)

.

Date	Name
07/12/2024	WPD Court
07/18/2024	Job Fair
08/07/2024	Autism Awareness
08/09/2024	Arraignment
09/13/2024	WPD Court
10/11/2024	WPD Court
10/14/2024	Board of Elections Training
10/29/2024	Satilla Advocacy Sexual Assault Training

						2	014 SPLC	ST	Park Ex	per	nditures						
District	Job#	FY16	FY17	FY18	FY19		FY20		FY21		FY22	FY23	FY24	FY25	Total	Rer	6/30/25 maining Funds
1	142	\$ 4,588.04		SWAR CH	\$ 5,240.92	\$	22,677.73	\$	28,385.80	\$	6,466.32	\$ 6,811.09	\$ 3,477.83	\$ 799.29	\$ 78,447.02	\$	8,352.98
2 Bennett	143	\$ 11,537.00		\$ 1,900.00		\$	311.99	\$	4.65	\$	61,046.36	\$ 4,102.34	\$ 238.12	\$ 34.75	\$ 79,175.21	\$	7,624.79
3 Felder	144	\$ 1,858.29	\$ 5,541.99		\$ 90.90	\$	21,572.06	\$	2,250.36	\$	41,152.67	\$ 1,936.99	\$ 1,628.37	\$ 2,562.22	\$ 78,593.85	\$	8,206.15
4 Hopkins	145	\$ 3,626.68		\$ 295.00	\$ 495.08	\$	5,285.52	\$	45,110.48	\$	10,874.24	\$ 4,640.61	\$ 2,147.38	\$ 69.78	\$ 72,544.77	\$	14,255.23
5	146	and a state of the second			\$ 745.04	\$	10,595.04	\$	20,324.00	\$	40,000.00	\$ 33.24	\$ 977.60	\$ 3,713.00	\$ 76,387.92	\$	10,412.08
Total	-	\$ 21,610.01	\$ 5,541.99	\$ 2,195.00	\$ 6,571.94	\$	60,442.34	\$	96,075.29	\$	159,539.59	\$ 17,524.27	\$ 8,469.30		\$ 385,148.77	\$	48,851.23

City of Waycross Park Expenditures for District 1 For The Period Ended 10/31/24

.

-

Date	Description		Amounts	Comments
06/30/16	Year Ended 6/30/16	\$	4,588.04	
• •	Year Ended 6/30/17	•	•	
	Year Ended 6/30/18		-	
• •	Year Ended 6/30/19		5,240.92	
• •	Year Ended 6/30/20		22,677.73	
	Year Ended 6/30/21		28,385.80	
• •	Year Ended 6/30/22		6,466.32	
	7 Years Ended 6/30/22	\$	67,358.81	•
				•
09/06/22	Replace 4X4 post due to it being pulled/removed.		34.87	
09/14/22	FENCE REPAIR AT EE MOORE PARK.		3,900.00	
09/20/22	2 - 25 FT x 5 IN POLE		139.90	
09/20/22	BUILDING CONCRETE FORMS AT EE MOORE PARK.		160.86	
10/18/22	CONCRETE MIX-80# HANDI -CRETE 2500 PSI		21.56	
11/08/22	Replace damage sign light		37. 9 9	
11/08/22	CONCRETE SLAB AT EE MOORE PARK		869.75	
01/10/23	CONCRETE AT EE MOORE PARK FOR THE CHARGING STATION.		62.04	
01/19/23	Basketball goal for EE Moore Park		1,349.95	
02/07/23	Replace floor board in little green gazebo		36.04	
06/06/23	906 Tommy Kennedy Cir. EE Moore Park replacement of damage		28.48	
	Paint to match Gazebo roof to canopy at EE Moore Park		44.64	
06/20/23	REPAINTED GAZEBO AT EE MOORE PARK - DIRSTRICT 1 ORDER# 0	1	41.67	
06/20/23	Repaint Gazebo green at EE Moore Park - District 1 ORDER# 0E01		83.34	
06/30/23	Year Ended 6/30/23	_	6,811.09	
	Gazebo lights		209.76	
	Tree surgeon		1,200.00	
	Water fountain		838.02	
	Replacement of drinking fountain		157.68	
	Parts of water fountain		14.48	
	Stump grinding		300.00	
	Concrete for fountain		412.00	
	Basketball goal		172.75	
• •	Basketball net		19.88	
	Repair of water drinking fountain Lowe's		26.06	
• •	Repair of water drinking fountain Engineering Equip		9.88	
	Replaced sign light at EE Moore		37.98	
	Replace drinking fountain		73.60	
	EE Moore Park sign		5.74	
05/30/24	Year Ended 6/30/24		3,477.83	-
08/08/24	Replace bark bench damaged in storm		799.29	
	Months Ended 8/31/24		799.29	-
				-
10/31/24	Total		78,447.02	•
-				2

ı.

City of Waycross Park Expenditures for District 2 For The Period Ended 10/31/24

Date	Description	Amounts	Comments
		11 527 00	
• •	Year Ended 6/30/16	11,537.00	
•••	Year Ended 6/30/17	-	
• •	Year Ended 6/30/18	1,900.00	
	Year Ended 6/30/19	-	
	Year Ended 6/30/20	311.99	
	Year Ended 6/30/21	4.65	
	Year Ended 6/30/22	61,046.36	-
06/30/22	7 Years Ended 6/30/22	\$ 74,800.00	-
07/12/22	Replace water bubbler at Elizabeth Park	68.96	
08/09/22	CONCRETE AT WALTER THOMAS PARK	705.00	
12/13/22	MATERIAL NEEDED TO FORM UP FOR CONCRETE PAD AT	44.96	
12/27/22	PICNIC TABLE	169.00	
12/27/22	Outdoor Pedestal Drinking Fountain - For Walter/Thom	974.03	
01/10/23	BASKET BALL COURT CONCRETE AT WALTER/THOMAS P.	911.00	
02/07/23	Replace regulator Assembly for Water Fountain located	28.75	
03/07/23	Repair/replace service line for "Water Fountain" due to	15.05	
03/07/23	CONCRETE MIX / 3	16.17	
03/07/23	CORNER BRACES, NUTS, WASHERS & LOCK NUTS	52.89	
03/07/23	Installation of Overhead Service Pole for Park	791.62	
03/17/23	Picnic Table	169.00	
04/04/23	THIS WILL BE FOR THE INSTALATION OF BASKETBALL GO	28.65	
04/04/23	THIS WILL BE FOR INSTALLATION OF A BASKETBALL GOA	51.70	
04/11/23	Material used to reset panel box for Georgia Power at P	34.79	
04/30/23	FLAGS US 4X6	40.77	
06/30/23	Year Ended 6/30/23	4,102.34	-
11/12/23	Chip paint brushes	26.95	
	Replace drinking fountain part	7.59	
• •	Lairsey Plumbing	139.70	
	Replace fountain pump	51.28	
	Small tool repair	12.60	
•••	Year Ended 6/30/24	238.12	-
			_
08/31/24	Months Ended 8/31/24		-
08/31/24	Subtotal	79,140.46	-
10/29/24	US Flags	34.75	
10/31/24	Total	79,175.21	-

City of Waycross Park Expenditures for District 3 For The Period Ended 10/31/24

Date	Description	Amounts		Comments
06/30/16	Year Ended 6/30/16	\$	1,858.29	
•••	Year Ended 6/30/17		5,541.99	
• •	Year Ended 6/30/18		-	
• •	Year Ended 6/30/19		90.90	
06/30/20	Year Ended 6/30/20		21,572.06	
06/30/21	Year Ended 6/30/21		2,250.36	
06/30/22	Year Ended 6/30/22		41,152.67	
06/30/22	7 Years Ended 6/30/22	\$	72,466.27	•
03/07/23	Replace halogen bulb for Flag Pole Light in Phoenix Park		5.52	
12/29/22	ROPE NYLON 1/4"		13.41	
03/14/23	Replacement for light bulb at Park lamp light		18.95	
04/25/23	Replacement for light bulb at Park lamp light		18.95	
· 10/11/22	REPLACE MISSING PHOTO CELL AT VETERAN PARK		20.89	
04/30/23	FLAGS US 4X6		40.77	
04/30/23	FLAGS US 4X6		40.77	
12/29/22	FLAGS US 5X8		57.91	
09/20/22	Military Flags, US Flags		331.34	
09/20/22	4x6 American Flag, 4x6 Military Flag, 4x6 P.O.W Flag		333.43	
09/20/22	US/MILITARY FLAGS		430.05	
04/18/23	4X6 US/MILITARY FLAGS FOR VETERANS PARK (2 EACH)		625.00	
06/30/23	Year Ended 6/30/23		1,936.99	•
08/29/23	Repairs - Splash Pad		28.29	
	Shut off value		41.24	
08/31/23			40.77	
08/31/23	-		40.77	
• -	2 Air Force Flags		104.00	
10/10/23	Repair water leak		7.36	
10/30/23	Basketball nets		19.88	
10/30/23	Airforce flags		59.98	
01/16/24	Replace timer		114.27	
	White Star Supply Parnell Roberts Park		16.09	
06/25/24	Splash pad electric repair		30.00	
06/30/24	Acrylic for park slide		100.70	
06/30/24	Installed glass		6.06	
06/30/24	Replace and rewire fountatim		63.70	
06/30/24	Splash pad electric repair		49.34	
06/30/24	Replace outdoor fixture		846.27	
06/30/24	Replaced plumbing		59.65	-
06/30/24	Year Ended 6/30/24		1,628.37	-

07/29/24 Changed value	140.43
08/08/24 Replaced coupling on splash pad	3.84
08/08/24 Changed clasps	11.02
08/08/24 Repaced brokien pipe on fountation	1.53
08/14/24 Military Flags	21 7.92
08/27/24 Fountains Pump Repairs	985.75
08/31/24 Months Ended 8/31/24	1,360.49
08/31/24 Subtotal	77,392.12
09/23/24 Repairs for pump	168.80
10/08/24 Veterans Park Lock	15.12
10/08/24 Fountain Parts	62.06
10/08/24 Timer Box	14.99
10/08/24 Mary St Park Repair	12.80
10/28/24 Fountain Parts	858.46
10/31/24 US Flags	69.50
10/31/24 Total	78,593.85

City of Waycross Park Expenditures for District 4 For The Period Ended 10/31/24

Date	Description	Amounts	Comments
• •	Year Ended 6/30/16	\$ 3,626.68	
•••	Year Ended 6/30/17	-	
• •	Year Ended 6/30/18	295.00	
-	Year Ended 6/30/19	495.08	
	Year Ended 6/30/20	5,285.52	
	Year Ended 6/30/21	45,110.48	
• •	Year Ended 6/30/22	10,874.24	-
06/30/22	7 Years Ended 6/30/22	\$ 65,687.00	-
10/18/22	Materials for Park swing at Camilla Garden Club Park Invoice 39043	37.00	
10/18/22	Materials for Park swing at Camilla Garden Club Park Invoice 39037	93.74	
11/29/22	PLAY GROUND MULCH FOR MONROE PARK.	1,509.16	
12/13/22	PLAYGROUND IMPROVMENTS AT MONROE PARK	2,071.77	
01/10/23	WEED BARRIER 15 YRD 3 x 100 FT	22.9 9	
01/10/23	WEED BARRIER 15 YRD 3 x 100 FT	31.98	
01/10/23	CORNER BRACE, WASHERS , NUTS	43.53	
01/10/23	3 ROLLS POLY FILM 20 x 25	110.55	
03/07/23	Replace Drinking Fountain Bubbler at Monroe Park and Camellia Ga	11.62	
03/21/23	Monroe Park and Camellia Garden Club - replacement of Drinking F	139.87	
04/04/23	TREE REMOVAL AT MONROE PARK	500.00	
04/11/23	Repairs on crosswalk bridge at Monroe Park canal area.	68.40	_
06/30/23	Year Ended 6/30/23	4,640.61	-
10/10/23	Replace timer for tennis courts	82.37	
• •	Replace electrical GFCI on panel	152.56	
• •	Replace damaged boards	38.37	
12/08/23		26.95	
•••	Tennis court lights	202.13	
	Electric Repairs - Harold Ellis Smith	1,645.00	
	Year Ended 6/30/24	2,147.38	-
00/00/24	Secure Papel Roy Monroe Park	34.89	
	Secure Panel Box Monroe Park	34.89	-
08/31/24	Months Ended 8/31/24		-
08/31/24	Subtotal	72,509.88	-
09/04/24	Panel Repair	34.89	
10/31/24	Total	72,544.77	-

•

City of Waycross Park Expenditures for District 5 For The Period Ended 10/31/24

Date	Description	Amounts	Comments
06/30/16	Year Ended 6/30/16	\$-	
06/30/17	Year Ended 6/30/17	-	
06/30/18	Year Ended 6/30/18	-	
06/30/19	Year Ended 6/30/19	745.04	
06/30/20	Year Ended 6/30/20	10,595.04	, ,
06/30/21	Year Ended 6/30/21	20,324.00	١
06/30/22	Year Ended 6/30/22	40,000.00	۱
06/30/22	7 Years Ended 6/30/22	\$ 71,664.08	-
05/09/23	REPLACE DAMAGE LIGHT.	33.24	
06/30/23	Year Ended 6/30/23	33.24	
10/10/23	Repairs to park bridge	916.50	١
10/10/23	Replacement of bridget deck	61.10	1
05/08/24	10+ Months Ended 5/8/24	977.60	 !
			,
08/31/24	Months Ended 8/31/24	-	_
			_
08/31/24	Subtotal	72,674.92	
09/17/24	Dog Park Fence Replacement	3,713.00	١
			_
10/31/24	Total	76,387.92	-

DIST	Location Address	Owner	Violation (s)	Letter Sent	Date Rec	Notes
2	1400 Emerson St.	Velma J. Goetti	Unsafe Structure	10/15/2024		Sent Letter (KAT) pending demo permit 10/28/2
2	203 Samuel St.	Joseph E. Johnson	Overgrown	10/17/2024	10/24/2024	Sent Letter (KAT) Returned/unable to forward
2	202 Fireman St.	Sandra Lawson	Overgrown	10/17/2024	10/24/2024	Sent Letter (KAT)
2	610 Congress St.	3 Oaks Main Home Builders	Semi-Truck	11/1/2024		Sent Letter (KAT)
2	600 Congress St.	3 Oaks Main Home Builders	Clothes Line	11/1/2024	L. S. Ward	Sent Letter (KAT)
3	306 Drain St	Sylvester & patrick Altman	Blight	10/31/2024		Sent Letter (MM)
4	1912 Memorial Dr	1912 Memorial Drive Real Estate LLC	Fence	10/24/2024		Sent Letter (SS)
4	1310 Satilla Blvd	Elise W Bennett	Blight	10/24/2024		Sent Letter (SS)
4	1215 Cherokee Dr	Morgan McKinnon	Overgrowth	10/25/2024	10/25/2024	Citation Written (SS)
4	703 Knight Ave	JC's Appliance LLC	Blight	11/7/2024		Spoke with Owner (SS)
4	514 Oakwood Ave	Mark H Bryars	Dead Tree	11/7/2024		Sent Courtesy Letter (SS)
5	413 Thomas St	Leola Copper C/O Ora Wright	Unsafe Structure	10/9/2024	11/5/2024	Sent Letter (GW)
5	418 Beaton Lane	Wayne Allen Coleman	Unsafe Structure/Overgrown	10/23/2024		Sent Letter(GW)
5	1116 Church St	Washington Heights Realty LLC	Unsafe Structure	10/23/2024	10/31/2024	Sent Letter(GW)
5	703 Hertson Dr	Bonnell Wilson	Blight	10/24/2024		Sent Letter(GW)
5	1217 Parkway Dr	Dianna L. Smith	Blight	10/24/2024	11.5.2024	Sent Letter(GW)
5	1220 Parkway Dr	Leola ET AL Sallet	fence	10/24/2024	_	Sent Letter(GW)
5	1219 Parkway Dr	RM Dixon Prperties INC	Overgrowth	10/24/2024		Sent Letter(GW)
5	2212 Eastover Dr	John Jane George Martin	Blight	10/24/2024	10.31.2024	Sent Letter(GW)
5	213 Butler St	Jaime Addison	blight/overgrowth	10/29/2024		Sent Letter(GW)
5	333 Pineview Dr	Katerina Midelfort	UNSAFE STRUCTURE	10/29/2024		Sent Letter(GW)

	Code Ca	ses 31-60 DAY	S			
DIST	Location Address	Owner	Violation (s)	Letter Sent	Date Rec	Notes
1	907 Oak St	Nina Leggett c/o Wimberly Jerl	Overgrowth	9/11/2024	9/16/2024	Sent Letter (MC)
1	952 Oak St	Lois Walker & Maceo Johnson	Overgrowth	9/11/2024		Sent Letter (MC)
1	912 Albany Ave	Gary W Thrift	Unsafe	9/11/2024	9/16/2024	Sent Letter (MC)
1	1042 Albany Ave	Jacquinta & LT Laughinghouse	Overgrowth	9/11/2024	10/2/2024	Sent Letter (MC)
1	1044 Albany Ave	Cirilo Gayton Guzman	Overgrowth	9/11/2024	9/24/2024	Sent Letter (MC)
1	906 K St	Gloria Bethea	Unsafe	9/11/2024	9/18/2024	Sent Letter (MC)
1	904 K St	Jacob T Strickland	Overgrowth/Blight/Unsafe	9/11/2024	9/17/2024	Sent Letter (MC)
1	(WA0705 048) K St	Jesus Valdez	Overgrowth	9/11/2024		Sent Letter (MC)
1	(WA0705 032) M St	Jacquita & LT Laughinghouse	Overgrowth	9/11/2024	10/2/2024	Sent Letter (MC)
1	810 L St	Jacquinta & LT Laughinghouse	Overgrowth	9/11/2024	10/2/2024	Sent Letter (MC)
1	908 M St	Veronica Nayola Martinez	Overgrowth	9/11/2024		Sent Letter (MC)
1	1008 M St	Stacey C Paschell	Overgrowth	9/11/2024	9/23/2024	Sent Letter (MC)
1	606 Columbus St	Latasha R Berlin	Blight	9/11/2024		Sent Letter (MC)
1	1410 Bethune St	Jewel Investment Services	Overgrown	9/17/2024	9/24/2024	Sent Letter (MC)
1	1606 Buchannon St	Keith R Moore	Blight	9/17/2024		Sent Letter (MC)
1	1219 Clough St	SWE Homes GA LLC	Overgrown	9/17/2024		Sent Letter (MC)
1	1505 Martin Luther King Dr	Annie Laura Cooper	Overgrown	9/17/2024	9/21/2024	Sent Letter (MC)
1	1503 Martin Luther King Dr	Larry V Holmes II	Overgrown	9/17/2024	9/21/2024	Sent Letter (MC)
1	1317 Martin Luther King Dr	Alice Orange	Overgrown/Unsafe	9/17/2024	9/21/2024	Sent Letter (MC)
1	1101 Daniel St	Rm Dixon Properties INC	Overgrown	9/17/2024		Sent Letter (MC)
1	1210 Daniel St	Corine McClendon	Overgrown	9/17/2024		Sent Letter (MC)
1	1260 Daniel St	Ruth Viriginia Curry	Overgrown	9/17/2024		Sent Letter (MC)
1	1007 Thomas St	ET AL L Ronnie Goettic II	Overgrown/Bllight	9/17/2024	9/24/2024	Sent Letter (MC)
1	909 Thomas st	Chisolm LLC	OVergrown	9/17/2024		Sent Letter (MC)
1	858 Thomas St	Keith Sellers	Overgrown	9/17/2024	9/21/2024	Sent Letter (MC)
1	911 Pittman St	Joe L McMobley II	Overgrown	9/17/2024	9/25/2024	Sent Letter (MC)
1	1429 Thomas St	Dennis Coffie	Overgrown	9/17/2024		Sent Letter (MC)
1	1431 Thomas St	Kenneth B Jackson	Overgrown	9/17/2024		Sent Letter (MC)
1	1615 Thomas St	Cassandra Miller	Overgrown	9/17/2024		Sent Letter (MC)
1	1710 Martin Luther King Dr	Gerald Genoa Johnson	Overgrown	9/17/2024	9/21/2024	Sent Letter (MC)
1	(WA0604 042) Martin Luther King	Melvin D Roberts	Overgrown	9/17/2024		Sent Letter (MC)
1	1628 ABC Ave	2%而在近代的 的复数数数数 网络	Overgrown	9/17/2024		Sent Letter (MC)
1	1503 Bethune St	Laverne Lundy	Unsafe/Blight	10/8/2024		Sent Letter (MC)
2	815 Hurley St.	Jerry Dyal	Unsafe Structure/Blight/Overgrown	9/17/2024	9/26/2024	Sent Letter (KAT)
2	813 Hurley St.	Jerry Dyal	Unsafe Structure/Overgrown	9/17/2024	9/26/2024	Sent Letter (KAT)
2	816 Hurley St.	Samuel Bolds	Unsafe Structure/Overgrown	9/17/2024		Sent Letter (KAT)
3	1407 Elizabeth St	Martha Thompson	Blight	9/18/2024	ALL ALL COST INCOME	Sent Letter (MM)
3	909 Glenmore Ave	Minnie R Cooper	Blight	9/18/2024	TANK SALAR	Sent Letter (MM)
3	1415 Mary St	Amanda Pruitt	Overgorwn	9/19/2024		Send Letter (MM)
3	1327 Pine St	Debra Duncan	Overgorwn	9/19/2024	1 1 1 1 1 1 1 1 1 1 1 1 1 1 1 1 1 1 1	Send Letter (MM)
4	1921 Creswell St	Mary A Mathis	Overgrown/Blight	9/17/2024		Sent Letter (SS)

5	605 Hertson Dr	Lucious Hicks	Blight	9/9/2024	9/14/2024	Sent Letter(GW)
5	601 Hertson Dr	Why Knot Investments LLC	Blight	9/9/2024		Letter Sent(GW)
5	2403 Spurgeon St	Jan Spikes	Blight/Overgrowth	9/9/2024		Letter Sent(GW)
5	2401 Eastover Dr	Pleasanrt Finincial Holdings	Overgrowth	9/9/2024		Letter Sent(GW)
5	1120 Church St	Lauro Rocha	Overgrowth	9/9/2024	10/7/2024	Letter Sent(GW)
5	2219 Parkway Dr	RM Dixon	Overgrowth	9/9/2024	9/14/2024	Sent Letter (GW)
5	2711 Alice St	Karen Wandoff	Overgrowth/Blight	9/11/2024	10/23/2024	Sent Letter (GW)
5	305 Lisbon Dr	TJT Trading Company	Overgrown/Blight	9/11/2024		Sent Letter (GW)
5	2307 Eastover Dr	John Martin & George Martin	Blight	9/11/2024		Sent Letter (GW)
5	2305 Eastover Dr	Hardtime Realty Inc	Blight	9/11/2024		Sent Letter (GW)
5	703 Hertson Dr	Bonnell Wilson	Blight	9/11/2024		Sent Letter (GW)
5	2706 Alice St	Sierra McCann & Nicole Guanda	Overgrowth	9/11/2024		Sent Letter (GW)
5	612 Hertson Dr	John Martin & George Martin	Fence	9/11/2024		Sent Letter (GW)
5	301 W. Oneida St	Pauline Palmer	Unsafe/Overgrowth	9/13/2024		Sent Letter (GW)
5	2405 Alice St	Juliys Goddard	Blight	9/23/2024	10/1/2024	Sent Letter (GW)
5	413 Thomas St	Leola Copper C/O Ora Wright	blight	9/23/2024	9/26/2024	Sent Letter(GW)
5	415 Thomas St	Annie White	blight	9/23/2024	9/26/2024	Sent Letter(GW)
5	1229 parkway Dr	Shawn Roberts	fence	9/24/2024		Sent Letter(GW)
5	313 Pineview Dr	Lorac & Associates	overgrowth	9/24/2024		Sent Letter(GW)
5	2000 El Josa St	Ethel Dixon	overgrowth	9/24/2024	10/21/2024	Sent Letter(GW)
5	312 Pineview Dr	Justin Garrett	Blight	9/24/2024	10/22/2024	Sent Letter(GW)
5	323 PINEVIEW DR	Paulino D Camacaro	Unsafe Structure	9/25/2024		Sent Letter (GW)
5	312 Butler St	Brenda Guillen	Unsafe Structure	9/25/2024	10/21/2024	Sent Letter(GW)

	Code Cases	61 - 90+ DAYS				
DIST	Location Address	Owner	Violation (s)	Letter Sent	Date Rec	Notes
1	907 Effie St	Bruce Walter Simmons Jr	Overgrown	4/13/2022		Sent Letter (MC)
1	1301 Farris st	Conerstone Real Estate LLC	Overgrown/Blight	5/13/2022		Sent Letter (MC)
1	Abner (WA0604-078)	William R & Henderson	Overgrown	6/13/2022		Sent Letter (MC)
1	1507 Roosevelt St	Garret Grantham	Overgrown	6/22/2022		Sent Letter (MC)
1	1528 Roosevelt St	Mildred & George Shirey	Overgrown	6/22/2022		Sent Letter (MC)
1	Myers Ave (WA0307-322)	Aaryn Janae Wilson	Overgrown	6/22/2022		Sent Letter (MC)
1	Myers Ave (WA0308-014)	WT Woodard	Overgrown	6/22/2022	6/27/2022	Sent Letter (MC)
1	1022 Albany Ave	Anthony Ellis	Overgrown	6/30/2022	7/11/2022	Sent Letter (MC)
1	1026 Albany Ave	James M Anderson	Overgrown	6/30/2022	7/12/2022	Sent Letter (MC) Unclaimed
1	1211 Oak St	Leonard Stewart	Overgrown	6/30/2022	7/13/2022	Sent Letter (MC)
1	908 M St	Veronica Noyola Martinez	Overgrown	6/30/2022		Sent Letter (MC)
1	812 Garlington AVe	Tyrone Harris Sr	Overgrown	6/30/2022	7/12/2022	Sent LEtter (MC)
1	1027 Albany Ave	Wayne Boland	Overgrwon	6/30/2022	7/13/2022	Sent Letter (MC)
L	901 Thomas ST	Herry Est Newton	Overgrown	7/20/2022		Sent Leter (MC)
1	1641 Ossie Davis Pkwy	Jerome Herndon	Overgrown	8/1/2022		Sent Letter (MC)
1	Long Bewick St (WA0706-088)	Leroy Perry	Overgrown	8/1/2022		Sent Letter (MC)
1	1249 Long Bewick St	Thomas Graham estate c/o Lorac	Overgrown	8/1/2022	8/27/2022	Sent Letter (MC) Unclaimed
1	Long Bewick St (WA0703-209)	Karen Overstreet & walter mcdaniel	Overgrown	8/1/2022	8/6/2022	Sent Letter (MC) Unable to Forward
1	1616 Robert St	Shirley T Godie	Overgrown	8/9/2022	9/3/2022	Sent Letter (MC) Unable To Forward
1	1120 Oaks St	Albert & Ada Collins	Overgrown	8/9/2022		Sent Letter (MC)
1	Pearlie Bowden Dr (WA0703-242)	Louvenia Graham	Overgrown	8/9/2022	8/20/2022	Sent Letter (MC) Unable To Forward
1	1421 Bokum St	Richard Dixon	Inspection	8/12/2022		Needs Vacancy Inspection before water services (MC
1	604 Thomas St	Harold Smith	Overgrown	8/12/2022	8/18/2022	Sent Letter (MC) Unable To Forward
1	1418 Rockefeller St	Stacy Rivers	Overgrown	8/12/2022		Sent Letter (MC)
1	MLK Dr (WA0713-051)	Lewis Gray & June White	Overgrwon	9/7/2022		Sent Letter (MC)
1	1207 Martin Luther King Dr	Pamela Collins	Overgrown	9/7/2022		Sent Letter (MC)
1	937 Pearlie Bowden Dr	Kennth Rawls & Alfred cooper	Overgrown	9/16/2022		Sent Letter (MC)
1	801 Darling Ave.	Cheryl Kollie	Blight (Vehicle)	12/12/2022		
1	1014 Colley St.	Andrew Fluker	Blight (Vehicle)	1/18/2023	1	Sent Letter (KAT) Returnred/unabe to forward
L	837 Ossie Davis Parkway	David Mitchell	Blight	1/18/2023		Sent Letter (KAT)
L	901 Thomas St.	Harry Newton Est.	Blight/Overgrown	1/18/2023		Sent Letter (KAT)
L	1014 Colley St.	Andrew Fluker	Blight (Vehicle)	1/18/2023		Sent Letter (KAT) Returned/unable to forward
1	837 Ossie Davis Parkway	David Mitchell	Blight	1/18/2023	1/25/2023	Sent Letter (KAT)
1	901 Thomas St.	Harry Newton Est.	Blight/Overgrown	1/18/2023	Collection of	Sent Letter (KAT)
1	1533 Roosevelt St	Christopher Danford	Blight	3/20/2023	3/27/2023	Sent Letter (MC) Moved
1	905 Evans Way	Bertha Bradford/James Cooper	Overgrown	3/21/2023		Sent Letter (MC)
	937 Pearlie Bowden Dr	Kenneth Rawls/Alfred Cooper	Overgrown	3/21/2023	3/24/2023	Sent Letter (MC)
1	905 Evans Way	Bertha Bradord	Overgrown	3/21/2023		Sent Letter (MC)
1	504 Summit St	Willingham Properties LLC	Blight/Overgrown	4/27/2023	5/20/2023	Sent Letter (MC) Returned
1	1102 Thomas St	Elias Galvan	Overgrown	5/22/2023		Sent Letter (MC)
1	Patterson St (WA0711 021)	Willie Mae King	Overgrown	5/22/2023	5/30/2023	Sent letter (MC)
1	1004 Thomas st	Willie B Saddler	Overgrown	5/22/2023		Sent letter (MC)
1	K St (WA0705 048)	Frank Jones Jr	Overgrown	6/9/2023	6/15/2023	Sent Letter (MC)
1	1101 Vernon St	Leo Gardner	Overgrown	7/3/2023	7/11/2023	Sent Letter (MC)

Johnnie Fluker Isaac Bivins c/o Carlton Fluker) Bertie Bell c/o JN Williams Mary Saunders) Curtis Crooms Elizabeth Douglas 064) Guadalupe Adame Rocha Leola & Bruney Cooper Sr Mario Bueno & Crisalida Thomas Graham Estate David C Gilliam Gail S Walker 03-209) Karen Overstreet & Walker McDaniel Dixie Road Builders INC June White & Lewis Gray Vicki Rowell Natalie & Tyronne & Mark Denson Latrice Bilah & Antonio Holley Johnnie M. Fluker Evelyn Burden Et al s St Wayne McNight	Blight (Vehicle) Overgrown/Blight/Unsafe Blight Overgrown Overgrowth Blight Overgrowth/Unsafe Structure Overgrowth/Unsafe Structure Unsafe Structure Unsafe Structure Unsafe Structure Unsafe Structure Unsafe Structure	7/20/2023 7/20/2023 7/20/2023 8/14/2023 8/14/2023 8/14/2023 8/14/2023 10/16/2023 10/16/2023 10/16/2023 11/13/2024 1/3/2024 1/3/2024 1/5/2024 2/6/2024 2/12/2024 2/27/2024	8/7/2023 8/7/2023 8/23/2024 8/21/2023 9/12/2023 9/12/2023 9/11/2023 10/24/2023 Returned Returned Returned Returned	Sent Letter (MC) Sent Letter (MC) Sent Letter (MC) Sent Letter (MC) Returned Sent Letter (MC) DELIVERED Sent Letter (MC) Returned Sent Letter (MC) Returned Sent Letter (MC)
) Bertie Bell c/o JN Williams Mary Saunders) Curtis Crooms Elizabeth Douglas) Guadalupe Adame Rocha Leola & Bruney Cooper Sr Mario Bueno & Crisalida Thomas Graham Estate David C Gilliam Gail S Walker Gail S Walker 03-209) Karen Overstreet & Walker Dixie Road Builders INC June White & Lewis Gray Vicki Rowell Natalie & Tyronne & Mark Denson Latrice Bilah & Antonio Holley Johnnie M. Fluker Evelyn Burden Et al	Blight Overgrown Overgrowth Blight Overgrowthh Overgrowth Overgrowth/Unsafe Structure Unsafe Structure Unsafe Structure Unsafe Structure Unsafe Structure	7/20/2023 8/14/2023 8/14/2023 8/14/2023 10/16/2023 10/16/2023 11/13/2023 1/3/2024 1/3/2024 1/5/2024 2/6/2024 2/12/2024 2/12/2024 3/11/2024	8/23/2024 8/21/2023 8/19/2023 9/12/2023 9/11/2023 10/24/2023 Returned Returned Returned Returned 5/13/2024	Sent Letter (MC) Sent Letter (MC) Returned Sent Letter (MC) DELIVERED Sent Letter (MC) Returned Sent Letter (MC) Returned Sent Letter (MC) Sent Letter (MC)
Mary Saunders) Curtis Crooms Elizabeth Douglas 064) Guadalupe Adame Rocha Leola & Bruney Cooper Sr Mario Bueno & Crisalida Thomas Graham Estate David C Gilliam Gail S Walker 03-209) Karen Overstreet & Walker Dixie Road Builders INC June White & Lewis Gray Vicki Rowell Natalie & Tyronne & Mark Denson Latrice Bilah & Antonio Holley Johnnie M. Fluker Evelyn Burden Et al	Overgrown Overgrowth Blight Overgrowthh Overgrowth Overgrowth Overgrowth/Unsafe Structure Unsafe Structure Unsafe Structure Unsafe Structure Unsafe Structure Unsafe Structure Unsafe Structure	8/14/2023 8/14/2023 8/14/2023 8/14/2023 10/16/2023 10/16/2023 1/13/2024 1/3/2024 1/5/2024 1/5/2024 2/6/2024 2/12/2024 2/12/2024 3/11/2024	8/21/2023 8/19/2023 9/12/2023 9/11/2023 10/24/2023 Returned Returned Returned S/13/2024	Sent Letter (MC) Returned Sent Letter (MC) DELIVERED Sent Letter (MC) Returned Sent Letter (MC) Returned Sent Letter (MC) Sent Letter (MC)
) Curtis Crooms Elizabeth Douglas 064) Guadalupe Adame Rocha Leola & Bruney Cooper Sr Mario Bueno & Crisalida Thomas Graham Estate David C Gilliam Gail S Walker 03-209) Karen Overstreet & Walker McDaniel Dixie Road Builders INC June White & Lewis Gray Vicki Rowell Natalie & Tyronne & Mark Denson Latrice Bilah & Antonio Holley Johnnie M. Fluker Evelyn Burden Et al	Overgrown Overgrown Overgrown Unsafe Overgrown Overgrown Overgrowth Blight Overgrowthh Overgrowth Overgrowth Overgrowth Overgrowth Overgrowth Overgrowth Overgrowth/Unsafe Structure Unsafe Structure Unsafe Structure Unsafe Structure Unsafe Structure	8/14/2023 , 8/14/2023 8/14/2023 10/16/2023 10/16/2023 11/13/2023 1/3/2024 1/3/2024 1/5/2024 2/6/2024 2/12/2024 2/12/2024 3/11/2024	8/19/2023 9/12/2023 9/11/2023 10/24/2023 Returned Returned Returned S/13/2024	Sent Letter (MC) DELIVERED Sent Letter (MC) Returned Sent Letter (MC) Returned Sent Letter (MC) Sent Letter (MC)
Elizabeth Douglas D64) Guadalupe Adame Rocha Leola & Bruney Cooper Sr Mario Bueno & Crisalida Thomas Graham Estate David C Gilliam Gail S Walker 03-209) Karen Overstreet & Walker Dixie Road Builders INC June White & Lewis Gray Vicki Rowell Natalie & Tyronne & Mark Denson Latrice Bilah & Antonio Holley Johnnie M. Fluker Evelyn Burden Et al	Overgrown Overgrown Unsafe Overgrown Overgrown Overgrowth Blight Overgrowthh Overgrowth Overgrowth Overgrowth Overgrowth Overgrowth/Unsafe Structure Overgrowth/Unsafe Structure Unsafe Structure Unsafe Structure Unsafe Structure Unsafe Structure	, 8/14/2023 8/14/2023 10/16/2023 10/16/2023 11/13/2023 1/3/2024 1/3/2024 1/5/2024 2/6/2024 2/12/2024 2/27/2024 3/11/2024	9/12/2023 9/11/2023 10/24/2023 Returned Returned Returned S/13/2024	Sent Letter (MC) Returned Sent Letter (MC) Returned Sent Letter (MC) Sent Letter (MC)
064) Guadalupe Adame Rocha Leola & Bruney Cooper Sr Mario Bueno & Crisalida Thomas Graham Estate David C Gilliam Gail S Walker 03-209) Karen Overstreet & Walker Dixie Road Builders INC June White & Lewis Gray Vicki Rowell Natalie & Tyronne & Mark Denson Latrice Bilah & Antonio Holley Johnnie M. Fluker Evelyn Burden Et al	Overgrown Unsafe Overgrown Overgrown Overgrowth Blight Overgrowth Overgrowth Overgrowth Overgrowth Overgrowth Overgrowth Overgrowth/Unsafe Structure Unsafe Structure Unsafe Structure Unsafe Structure Unsafe Structure Unsafe Structure	8/14/2023 10/16/2023 10/16/2023 11/13/2023 1/3/2024 1/3/2024 1/5/2024 2/6/2024 2/12/2024 2/12/2024 2/27/2024 3/11/2024	9/11/2023 10/24/2023 11/24/2023 Returned Returned Returned 5/13/2024	Sent Letter (MC) Returned Sent Letter (MC) Sent Letter (MC)
Leola & Bruney Cooper Sr Mario Bueno & Crisalida Thomas Graham Estate David C Gilliam Gail S Walker 03-209) Karen Overstreet & Walker Dixie Road Builders INC June White & Lewis Gray Vicki Rowell Natalie & Tyronne & Mark Denson Latrice Bilah & Antonio Holley Johnnie M. Fluker Evelyn Burden Et al	Unsafe Overgrown Overgrown Overgrowth Blight Overgrowth Overgrowth Overgrowth Overgrowth Unsafe Structure Unsafe Structure Unsafe Structure Unsafe Structure Unsafe Structure	10/16/2023 10/16/2023 11/13/2023 1/3/2024 1/3/2024 1/5/2024 1/5/2024 2/6/2024 2/12/2024 2/12/2024 3/11/2024	10/24/2023 11/24/2023 Returned Returned Returned 5/13/2024	Sent Letter (MC) Sent Letter (MC)
Mario Bueno & Crisalida Thomas Graham Estate David C Gilliam Gail S Walker 03-209) Karen Overstreet & Walker McDaniel Dixie Road Builders INC June White & Lewis Gray Vicki Rowell Natalie & Tyronne & Mark Denson Latrice Bilah & Antonio Holley Johnnie M. Fluker Evelyn Burden Et al	Overgrown Overgrown Overgrowth Blight Overgrownth Overgrownth Overgrowth Overgrowth/Unsafe Structure Overgrowth/Unsafe Structure Unsafe Structure Unsafe Structure Unsafe Structure Unsafe Structure	10/16/2023 11/13/2023 1/3/2024 1/3/2024 1/5/2024 1/5/2024 2/6/2024 2/12/2024 2/27/2024 3/11/2024	11/24/2023 Returned Returned Returned 5/13/2024	Sent Letter (MC) Sent Letter (MC)
Thomas Graham Estate David C Gilliam Gail S Walker 03-209) Karen Overstreet & Walker Dixie Road Builders INC June White & Lewis Gray Vicki Rowell Natalie & Tyronne & Mark Denson Latrice Bilah & Antonio Holley Johnnie M. Fluker Evelyn Burden Et al	Overgrown Overgrowth Blight Overgrownth Overgrownth Overgrowth/Unsafe Structure Overgrowth/Unsafe Structure Unsafe Structure Unsafe Structure Unsafe Structure Unsafe Structure Unsafe Structure Unsafe Structure	11/13/2023 1/3/2024 1/3/2024 1/5/2024 1/5/2024 2/6/2024 2/12/2024 2/27/2024 3/11/2024	Returned Returned Returned 5/13/2024	Sent Letter (MC) Sent Letter (MC)
David C Gilliam Gail S Walker 03-209) Karen Overstreet & Walker Dixie Road Builders INC June White & Lewis Gray Vicki Rowell Natalie & Tyronne & Mark Denson Latrice Bilah & Antonio Holley Johnnie M. Fluker Evelyn Burden Et al	Overgrowth Blight Overgrownth Overgrowth Overgrowth/Unsafe Structure Overgrowth/Unsafe Structure Unsafe Structure Unsafe Structure Unsafe Structure Unsafe Structure Unsafe Structure	1/3/2024 1/3/2024 1/5/2024 1/5/2024 2/6/2024 2/12/2024 2/27/2024 3/11/2024	Returned Returned Returned 5/13/2024	Sent Letter (MC) Sent Letter (MC) Sent Letter (MC) Sent Letter (MC) Sent Letter (MC) Sent Letter (MC) Sent Letter (MC)
Gail S Walker 03-209) Karen Overstreet & Walker McDaniel Dixie Road Builders INC June White & Lewis Gray Vicki Rowell Natalie & Tyronne & Mark Denson Latrice Bilah & Antonio Holley Johnnie M. Fluker Evelyn Burden Et al	Blight Overgrownth Overgrowth/Unsafe Structure Overgrowth/Unsafe Structure Unsafe Structure Unsafe Structure Unsafe Structure Unsafe Structure Unsafe Structure	1/3/2024 1/5/2024 2/6/2024 2/12/2024 2/27/2024 3/11/2024	Returned Returned 5/13/2024	Sent Letter (MC) Sent Letter (MC) Sent Letter (MC) Sent Letter (MC) Sent Letter (MC) Sent Letter (MC)
03-209) Karen Overstreet & Walker McDaniel Dixie Road Builders INC June White & Lewis Gray Vicki Rowell Natalie & Tyronne & Mark Denson Latrice Bilah & Antonio Holley Johnnie M. Fluker Evelyn Burden Et al	Overgrownth Overgrowth Overgrowth/Unsafe Structure Overgrowth/Unsafe Structure Unsafe Structure Unsafe Structure Unsafe Structure	1/5/2024 1/5/2024 2/6/2024 2/12/2024 2/27/2024 3/11/2024	Returned	Sent Letter (MC) Sent Letter (MC) Sent Letter (MC) Sent Letter (MC) Sent Letter (MC)
03-209) McDaniel Dixie Road Builders INC June White & Lewis Gray Vicki Rowell Natalie & Tyronne & Mark Denson Latrice Bilah & Antonio Holley Johnnie M. Fluker Evelyn Burden Et al	Overgrowth Overgrowth/Unsafe Structure Overgrowth/Unsafe Structure Unsafe Structure Unsafe Structure Unsafe Structure	1/5/2024 2/6/2024 2/12/2024 2/27/2024 3/11/2024	Returned	Sent Letter (MC) Sent Letter (MC) Sent Letter (MC) Sent Letter (MC)
June White & Lewis Gray Vicki Rowell Natalie & Tyronne & Mark Denson Latrice Bilah & Antonio Holley Johnnie M. Fluker Evelyn Burden Et al	Overgrowth/Unsafe Structure Overgrowth/Unsafe Structure Unsafe Structure Unsafe Structure Unsafe Structure	2/6/2024 2/12/2024 2/27/2024 3/11/2024	Returned	Sent Letter (MC) Sent Letter (MC) Sent Letter (MC)
Vicki Rowell Natalie & Tyronne & Mark Denson Latrice Bilah & Antonio Holley Johnnie M. Fluker Evelyn Burden Et al	Overgrowth/Unsafe Structure Overgrowth/Unsafe Structure Unsafe Structure Unsafe Structure Unsafe Structure	2/12/2024 2/27/2024 3/11/2024	5/13/2024	Sent Letter (MC) Sent Letter (MC)
Vicki Rowell Natalie & Tyronne & Mark Denson Latrice Bilah & Antonio Holley Johnnie M. Fluker Evelyn Burden Et al	Overgrowth/Unsafe Structure Unsafe Structure Unsafe Structure Unsafe Structure	2/12/2024 2/27/2024 3/11/2024	5/13/2024	Sent Letter (MC) Sent Letter (MC)
Natalie & Tyronne & Mark Denson Latrice Bilah & Antonio Holley Johnnie M. Fluker Evelyn Burden Et al	Unsafe Structure Unsafe Structure Unsafe Structure	2/27/2024 3/11/2024		Sent Letter (MC)
Denson Latrice Bilah & Antonio Holley Johnnie M. Fluker Evelyn Burden Et al	Unsafe Structure Unsafe Structure	3/11/2024		· ·
Johnnie M. Fluker Evelyn Burden Et al	Unsafe Structure			Sont Lottor (MC)
Evelyn Burden Et al			3/27/2024	
	Unsafe Structure	3/11/2024	3/18/2024	Sent Letter (MC)
St Wayne McNight		3/11/2024	Returned	Sent Letter (MC)
	Overgrown	3/11/2024	Returned	Sent Letter (MC)
Kenneth B Jackson	Overgrown	3/11/2024	Unclaimed	Sent Letter (MC)
Carlton Fluker	Unsafe Structure	3/11/2024	3/18/2024	Sent Letter (MC)
Debbie S Tucker	Unsafe Structure/Overgrown	3/11/2024		Sent Letter (MC)
Ethel M Johnson	Unsafe Structure	3/11/2024	3/23/2024	Sent Letter (MC)
Cynthia M & Jesse C Staten Jr	Unsafe Structure	3/11/2024	3/27/2024	Sent Letter (MC)
ng Dr Hattie Lane c/o Gloria Lane	Unsafe Structure/Overgrown	3/11/2024	UnClaimed	Sent Letter (MC)
				Sent Letter (MC)
		<u> </u>	· · ·	Sent Letter (MC)
		4/10/2024	4/18/2024	Sent Letter (MC)
Corene Ray c/o Algertha R Perr	y Overgrown	4/17/2024	4/23/2024	Sent Letter (MC)
Barbara & Willie H Roach	Overgrown	4/17/2024		Sent Letter (MC)
Walfrido Gomez	Overgrown	4/17/2024	4/29/2024	Sent Letter (MC)
Jesus Valdez	Overgrown	4/17/2024		Sent Letter (MC)
Kenneth Rawls & Alfred Cooper	Overgrown	4/17/2024		Sent Letter (MC)
Daniel J Simon	Overgrown	4/17/2024	4/23/20204	Sent Lettter (MC)
Lauren Hill & Leonard M Hill	Overgrown	4/17/2024		Sent Letter (MC)
Anthony Eillis	Overgrown	4/17/2024	4/23/2024	Sent Letter (MC)
Joyce Elbert		4/17/2024		Sent Letter (MC)
				Sent Letter (MC)
06-088) Leroy Perry	Overgrown		4/27/2024	Sent Letter (MC)
	Debbie S Tucker Ethel M Johnson Cynthia M & Jesse C Staten Jr ng Dr Hattie Lane c/o Gloria Lane John R Et AL Martin Ailene Chancey Cassandra Miller c/o Laura Brow Corene Ray c/o Algertha R Perro Barbara & Willie H Roach Walfrido Gomez Jesus Valdez r Kenneth Rawls & Alfred Cooper r Daniel J Simon Po6-071) Goode Anthony Eillis Joyce Elbert	Carlton FlukerUnsafe StructureDebbie S TuckerUnsafe Structure/OvergrownEthel M JohnsonUnsafe StructureCynthia M & Jesse C Staten JrUnsafe StructureOph R Et AL MartinBlightAilene ChanceyOvergrownCorene Ray c/o Algertha R PerryOvergrownBarbara & Willie H RoachOvergrownJesus ValdezOvergrownrKenneth Rawls & Alfred CooperOvergrownrDaniel J SimonOvergrownCorege HillsOvergrownOphiel J SimonOvergrownCorege HillsOvergrownCorege HillsOvergrownOphiel J SimonOvergrownCorege HillsOvergrownCorege HillsOvergrownOvergrownOvergrownCorege HillsOvergrownCorege HillsOvergrownCorege HillsOvergrownCorege HillsOvergrownCorege HillsOvergrownCorege HillsOvergrownCorege HillsOvergrownCorege HillsOvergrownCorege Hiller Jr & Frances MayOvergrown	Carlton FlukerUnsafe Structure3/11/2024Debbie S TuckerUnsafe Structure/Overgrown3/11/2024Ethel M JohnsonUnsafe Structure3/11/2024Cynthia M & Jesse C Staten JrUnsafe Structure3/11/2024Ing DrHattie Lane c/o Gloria LaneUnsafe Structure/Overgrown3/11/2024John R Et AL MartinBlight3/11/2024Ailene ChanceyOvergrown3/28/2024Cassandra Miller c/o Laura BrownOvergrown4/10/2024Corene Ray c/o Algertha R PerryOvergrown4/17/2024Barbara & Willie H RoachOvergrown4/17/2024Vallfrido GomezOvergrown4/17/2024I Jesus ValdezOvergrown4/17/2024rKenneth Rawls & Alfred CooperOvergrown4/17/2024706-071)Lauren Hill & Leonard M Hill GoodeOvergrown4/17/2024206-067)Clarence Miller Jr & Frances MayOvergrown4/17/2024706-067)Clarence Miller Jr & Frances MayOvergrown4/17/2024	Carlton FlukerUnsafe Structure3/11/20243/18/2024Debbie S TuckerUnsafe Structure/Overgrown3/11/20243/23/2024Ethel M JohnsonUnsafe Structure3/11/20243/23/2024Cynthia M & Jesse C Staten JrUnsafe Structure3/11/20243/27/2024ng DrHattie Lane c/o Gloria LaneUnsafe Structure/Overgrown3/11/20243/28/2024John R Et AL MartinBlight3/11/20243/18/2024Ailene ChanceyOvergrown3/28/20244/15/2024Cassandra Miller c/o Laura BrownOvergrown4/10/20244/18/2024Corene Ray c/o Algertha R PerryOvergrown4/17/20244/23/2024Walfrido GomezOvergrown4/17/20244/29/2024Jesus ValdezOvergrown4/17/20244/29/2024rKenneth Rawls & Alfred CooperOvergrown4/17/2024rDanie J SimonOvergrown4/17/2024Anthony EillisOvergrown4/17/20244/23/2024JogodeOvergrown4/17/20244/23/2024706-067)Clarence Miller Jr & Frances MayOvergrown4/17/2024

1 805 Vernon Willis Dr 1 1120 Oak St 1 1120 Oak St 1 1211 Oak St 1 1230 Oak St 1 124 Toto St 1 914 Pearlie Bowden Dr 1 913 Pearlie Bowden Dr 1 913 Pearlie Bowden Dr 1 914 Fearlie Bowden Dr 1 914 Fearlie Bowden Dr 1 914 Fearlie Bowden Dr 1 914 Evans Way 1 914 Evans Way 1 914 Evans Way 1 913 Pearlie Bowden Dr 1 914 Evans Way 1 1304 Myers Ave 1 1305 Roosevelt St 1 1004 Oak St 1 707 Garlington Ave	Cassandra Myra Chisholim Ada & Albert Collins Leonard Stewart Michael A Harmon Sr Jaquinta L & LT Laughinghouse Clarissa Carter Clarissa Carter Clarissa Carter Lorac & Associates LLC Lorac & Associates LLC Lorac & Associates LLC David & Associates LLC Lorac & Associates LLC Lorac & Associates LLC Lorac & Associates LLC Lorac & Associates LLC David & Associates LLC	Overgrown Overgrown	14-11014		
	Ada & Albert Collins Leonard Stewart Michael A Harmon Sr Jaquinta L & LT Laughinghouse Clarissa Carter Cebra Avinger Lorac & Associates LLC Lorac & Associates LLC Lorac & Associates LLC Lorac & Associates LLC David & Tiffinay Clark Larry Wells Mamle & IVL Atkinson	Overgrown	4/1//2024		Sent Letter (MC)
	teonard Stewart Michael A Harmon Sr Jaquinta L & LT Laughinghouse Clarissa Carter Debra Avinger Lorac & Associates LLC Lorac & Associates LLC Lorac & Associates LLC David & Associates		4/17/2024	4/23/2024	Sent Letter (MC)
	Michael A Harmon Sr Jaquinta L & LT Laughinghouse Clarissa Carter Debra Avinger Lorac & Associates LLC Lorac & Associates LLC Lorac & Associates LLC David & Ass	Overgrown	4/17/2024	4/23/2024	Sent Letter (MC)
	Jaquinta L & LT Laughinghouse Clarissa Carter Debra Avinger Lorac & Associates LLC Lorac & Associates LLC Lorac & Associates LLC David & Tiffinay Clark Larry Wells Mamie & IVL Atkinson	Overgrown	4/17/2024		Sent Letter (MC)
	Clarissa Carter Debra Avinger Lorac & Associates LLC Lorac & Associates LLC Lorac & Associates LLC David & Tiffnay Clark Larry Wells Mamie & IVL Atkinson	Overgrown	4/17/2024		Sent Letter (MC)
	Debra Avinger Lorac & Associates LLC Lorac & Associates LLC Lorac & Associates LLC David & Tiffnay Clark Larry Wells Mamie & IVL Atkinson	Overgrown	5/7/2024	6/1/2024	Sent Letter (MC)
	Lorac & Associates LLC Lorac & Associates LLC Lorac & Associates LLC David & Tiffnay Clark Larry Wells Mamie & IVL Atkinson	Overgrown	5/7/2024	6/1/2024	Sent Letter (MC)
	Lorac & Associates LLC Lorac & Associates LLC David & Tiffnay Clark Larry Wells Mamie & IVL Atkinson	Overgrown	5/7/2024		Sent Letter (MC)
	Lorac & Associates LLC David & Tiffnay Clark Larry Wells Mamie & IVL Atkinson	Unsafe structure	5/7/2024	6/5/2024	Sent Letter (MC)
	David & Tiffnay Clark Larry Wells Mamie & IVL Atkinson	Overgrown	5/7/2024		Sent Letter (MC)
	Larry Wells Mamie & IVL Atkinson	Overgrown	5/7/2024	5/17/2024	Sent Letter (MC)
	Mamie & IVL Atkinson	Overgrown	5/7/2024	6/1/2024	Sent Letter (MC)
		Overgrown	5/7/2024	6/1/2024	Sent Letter (MC)
	Conerstone Real Estate LLC	Overgrown	6/4/2024		Sent Letter (MC)
	Teresa & Freddie L Andrews	Overgrown	6/4/2024		Sent Letter (MC)
	Howard Gray	Overgrown	6/4/2024		Sent Letter (MC)
,	Church of God Prophecy	Overgrown	6/4/2024		Sent Letter (MC)
1507 Roosevelt St	Garrett Granthamd	Overgrown	6/4/2024		Sent Letter (MC)
1510 Myers Ave	George H & John R Martin	Overgrown	6/4/2024		Sent Letter (MC)
Myers Ave (WA0307-322)	Janae Aaryn Wilson	Overgrown	6/4/2024		14 Day Letter Put on property (MC)
1621 Thomas St	Debbie S Tucker	Blight	6/4/2024		Sent Letter (MC)
1103 Clough St	Johnnie M Fluker	Blight	6/4/2024	6/8/2024	Sent Letter (MC)
1401 Dorris St	Wille Rut & BC Black	Blight (Shed)	6/7/2024		Sent Letter (MC)
806 Crescent St	Frances Williams	Unsafe Structure	6/21/2024		Sent Letter (MC)
1301 Hazel St	Jimmie Levern Cromartie	Unsafe Structure	6/21/2024		Sent Letter (MC)
1312 Hazel St	Clarissa Carter	Unsafe Structure	6/21/2024		Sent Letter (MC)
1502 Walter St	Deborah Kitchen Johnson	Unsafe Structure	6/21/2024		Sent Letter (MC)
1 1507 Riverside Dr	Ella Louise Washington	Overgrown/Unsafe Structure	6/21/2024		Sent Letter (MC)
905 Summit St	Janice Freeman	Overgrowth/Blight/Unsafe	7/3/2024		Sent Letter (MC)
WA0607 044 / Bay St	Isaac & Lynette Roberts	Overgrowth	7/18/2024		Sent Letter (MC)
1 821 Arnold Mckinney Dr	R M Dixon Properties INC	Blight	8/9/2024		Sent Letter (MC)
1 609 N Crawford St	Pamela Taylor Wildes	Blight	8/14/2024		Sent Letter (MC)
2 1407 Hazel st	Jana McAllister	Blight	12/15/2021		Sent Letter (SG)
2 1816 Hunter St.	Jerry E. Dyal	Unsafe Structure	1/11/2022	1/18/2022	Sent Letter (KAT)demo permit pulled
2 402 Blackwell St.	Elias Galvin	Unsafe Living Conditions	1/11/2022		Sent Letter (KAT) Permits pulled 2/18/22
2 506 Hazzard St.	Willie Maude Hamm	Blight (vehicle)	3/29/2022	4/2/2022	Sent Letter (KAT)
2 WA1909 118 (Homer St.)	Ernest A. Howeil C/o Jerry Dyal	Blight	3/31/2022	4/8/2022	Sent Letter (KAT)
2 810 Carter's Lane	Clarissa Carter	Unsafe Conditions	9/6/2022	9/16/2022	Sent Letter (KAT)
2 606 Albany Ave.	PYT LLC	Unsafe	10/5/2022	10/24/2022	Sent Letter (KAT) New Owner
2 604 Reed St.	Arlanza Lewis	Overgrown	4/4/2023		Sent Letter (KAT) Returned/unable to forward
2 520 Reed St.	Jimmy Taylor	Blight (vehicle)	5/23/2023		Sent Letter (KAT) Returned/Unable to forward
2 1405 Brad St.	Joshua Mixon	Overgrown/Blight	6/12/2023		Sent Letter (KAT) Returned/unable to forward
	Elsie M. Denton	Overgrown	6/29/2023	7/10/2023	Sent Letter (KAT)
2 545 Ossie Davis Parkway	Daniel Mitchell	Accessory Structure	7/7/2023		Sent Letter (KAT)
2 501 Gilmore St.	Gregory D. George Jr.	Overgrown	7/21/2023		Sent Letter (KAT) Returned/unable to forward

2	1102 Colley St.	The Lyons Empire	Blight	8/29/2023		Sent Letter (KAT)
2	505 Mays St.	Juliet Jones	Overgrown	9/6/2023		Sent Letter (KAT) Returned/unable to forward
2	304 Thomas St.	John Charles Williams	Overgrown/Unsafe	10/2/2023		Sent Letter (KAT) grass cut 10/25/2023
2	1010 Ossie Davis Pkwy	Curtis N. Adams Sr.	Unsafe Structure	10/5/2023		Sent Letter (KAT) Returned/Unable to forward
2	706 New St.	Bradley E. & James S. Billingslea	Boat	10/18/2023		Sent Letter (KAT) Returned/unable to forward
2	1214 Mosley St.	Calvin Barnes	Unsafe Structure	11/7/2023	11/13/2023	spoke w/ owner's daughter. owner deceased
2	407 Mays St.	Calvin Gunn C/o Mae Curtis Gunn	Unsafe Structure	12/19/2023	Returned	spoke w/owner, demo permit pending 2/23/24 (KAT)
2	817 Howe St.	Essie Hand	Unsafe Structure	2/26/2024	3/4/2024	Sent Letter (KAT)
2	702 Hicks St.	Elias Galvin	Unsafe Structure	3/4/2024	3/12/2024	Sent Letter (KAT)permit issued for repairs
2	804 Reed St.	Fred Tyre	Unsafe Structure	3/15/2024	3/23/2024	Sent Letter (KAT)
2	812 Reed St.	L.J. Home Repair LLC	Unsafe Structure	3/15/2024	4/1/2024	Sent Letter (KAT)
2	907 Daniel St.	Andrew Pitts	Blight (vehicle)	3/15/2024		Sent Letter (KAT)
2	1011 Congress St.	Donald King C/o Anjelica Wesley	Overgrown	3/19/2024		Sent Letter (KAT)
2	916 Marion St.	Harvey Strickland III	Unsafe structure	3/20/2024		Sent Letter (KAT) Returned/unable to forward
2	613 Sweat St.	Eddie & Marilyn P. Joyner	Blight	3/20/2024	3/25/2024	Sent Letter (KAT)
2	1701 Madison St.	Tony & Danny M. Jacob	Blight	4/15/2024		Sent Letter (KAT)
2	607 Congress St.	Elias Galvin	Overgrown/Unsafe Structure	4/18/2024	4/25/202	Sent Letter (KAT) grass cut
2	924 Sweat St.	Fred Tyre	Overgrown/Blight	4/18/2024	4/24/2024	Sent Letter (KAT)
2	301 Samuel St.	Kevin & Odetta Shepherd	Unsafe Structure/Overgrown	4/24/2024	5/6/2024	Sent Letter (KAT)
2	1018 Congress St.	Pecculia Burg	Unsafe Structure	5/15/2024	LOUIS ALL IN	Sent Letter (KAT) Returned/unable to forward
2	904 Highsmith St.	Mailan Hendricks	Blight/Overgrowth/Unsafe	5/30/2024	6/6/2024	Sent Letter (KAT)
2	913 Sweat St.	Agnes Copeland	Overgrown/Blight	5/31/2024	6/8/2024	Sent Letter (KAT)
2	1820 Hunter St.	Robert L. Carithers	Overgrown/Blight	6/7/2024	1.	Sent Letter (KAT) Returned/unable to forward
2	1818 Hunter St.	Robert Carithers	Overgrown/Blight	6/7/2024		Sent Letter (KAT) Returned/unable to forward
2	405 Archer St.	Spencer Stanford	Overgrown	6/7/2024	6/15/2024	Sent Letter (KAT)
2	1609 Madison St	Sheila Hilliard	Blight/Overgrown/Unsafe Structure	6/13/2024		Sent Uncertified Letter (SS)/ Extension until Sept
2	0 Madison St (WA0503-095)	Sheila Hilliard	Blight/Overgrown/Unsafe Structure	6/13/2024		Sent Uncertified Letter (SS)/ Extension until Sept
2	0 Madison St (WA0503-096)	Sheila Hilliard	Blight/Overgrown/Unsafe Structure	6/13/2024		Sent Uncertified Letter (SS)/ Extension until Sept
2	722 Marion St.	Fred H. Tyre	Overgrown/Blight	6/26/2024	7/3/2024	Sent Letter (KAT)
2	858 Thomas St.	Keith Sellers	Unsafe Structure	7/11/2024	7/23/2024	Sent Letter (KAT)
2	611 Sweat St.	Joseph Jordan	Blight	7/22/2024		Sent Letter (KAT) Returned/unable to forward
2	1248 Folks St.	Charles W. Johnson	Unsafe Living Conditions	7/30/2024	8/8/2024	Sent Letter (KAT) spoke w/owner
2	1605 Creswell St.	Eddie Robinson	Blight	8/12/2024	8/20/2024	Sent Letter (KAT) Citation issued 9/18/24
2	900 Emerson St.	Troy Thompson Jr.	Unsafe Structure	8/23/2024	9/9/2024	Sent Letter (KAT)
2	1823 Rhoda St.	Luis Gustavo Sandoval Espinosa	Blight	9/5/2024	9/25/2024	Sent Letter (KAT) extention til 10/31/24
3	1612 Hood St	Franklin Jr & Jutecia Pinckney	Overgrown	1/14/2021	1/21/2021	Sent Letter (MC); Certificate of Unsafe Recorded 05.11.202 (MC)
3	1309 Elizabeth St	LT & Jaquita C Laughinghouse	Blight	1/27/2021	3/2/2021	Sent Letter (TJM) Return to sender
3	1205 Margaret St	Fred Tyre	Unsightly/Unsafe	1/29/2021	2/4/2021	Sent Letter (TJM) Start in when court case is finished
3	1125 Georgia St	Timothy S Beverly Sr.	Unsafe	2/11/2021		Sent Letter (TJM)
3	1013 Margaret St	Willie U Powell & Donnel W	Unsafe/Blight	6/2/2021	6/8/2021	Sent Letter (MC)

3 920	10 Johanna St	Martha T Ammons	Overgrown/Unsafe	6/9/2021		Sent Letter (MC); Cert of Unsafe Structure recorded 02.16.2023 (MM)
3 71	3 Glenmore Ave	Torianna April Grant	Overgrown	9/10/2021		Sent Letter (MC) owner stated doesn't own anymore
3 16	511 Kentucky St	Anzie Mayers/issaac Studivent	Overgrown	12/8/2021	12/14/2021	Sent Letter (MC)
3 00	Cleo St WA0302-069	Ada Mae Thompson	Unsafe Structure	1/20/2022		Sent Letter (MM)
3 90	17 Gilmore St	Timmons Edward	Blight	1/21/2022		Sent Letter (MM)
3 503	3 Marion St.	Joshua Wayne Cox	Blight	2/7/2022		Sent Letter (KAT)
3 12	17 Frances St	Willie Daytona	Blight	2/7/2022		Sent Letter (MM)
3 12	8 Phillips Ave	Carol & Stephanie James	Blight	2/8/2022		Sent Letter (MM)
3 90	98 Eads St	Rocky Patel	Working w/o permits	3/9/2022	3/4/2022	Mr. Patel stopped by the office to pickup write-up (MM)
3 50	3 Owens St	Kenneth Dozier	Blight	3/24/2022	4/17/2022	Sent Letter (MM)Returned /unable to forward
3 50	1 Owens St	Williams Sarah Mae	Blight	3/24/2022	4/17/2022	Sent Letter (MM)Returned /unable to forward
3 90	95 Eads St	Douglas White	Blight	3/24/2022	4/6/2022	Sent Letter (MM)Returned /unable to forward
3 11	13 Cleo St	Willingham Properties LLC	Blight	3/24/2022	4/17/2022	Sent Letter (MM)Returned /unable to forward
3 91	1 Eads St	Fred Fowler	Overgrown	3/24/2022	4/6/2022	Sent Letter (MM)Returned /unable to forward
	034 Alpha St	RM Dixon Properties	unsafe	4/13/2022	5/7/2022	Sent letter (MM)returned unable to forward
	17 Gilmore St	Edward Timmons	Blight	4/14/2022	4/26/2022	Sent letter (MM)
	2 Glenmore Ave	Elias Galvan	Unsafe	4/28/2022	1	Sent letter (MM)
	017 Georgia St	Oglesby Billy & Ruby	Unsafe	4/28/2022	5/18/2022	Sent letter (MM)
	eo st (WA0302-069)	Ada Mae Thompson	Overgrown/Blight	5/16/2022	5/24/2022	Sent Letter (MC) Unable to Forward
	95 Gilmore St	Butcher Samiell	Blight	5/19/2022	6/4/2022	Sent Letter (MM)
	4 Gilmore St	Elery George	Blight	5/19/2022	5/28/2022	Sent Letter (MM)
	4 Gilmore st	LA T Builders LLC	Unsafe	5/19/2022	572072022	Sent Letter (MM)
	129 Isabella St	Johnatan Jordan	unsafe structure	7/11/2022		Phone call (MM)
	06 Lee Ave	Elery George	Blight/ Vehicle	7/14/2022	7/23/2022	Sent Letter (MM) Returned/unable to forward
	BO2 W S GA PKWY	Dolge Corp. Inc	Overgrown	7/14/2022	1/25/2022	Sent Letter (MM)
	Crawford St WA0403-093	Zachry A T	Overgrown	8/4/2022		Sent Letter (MM)
	1 Ethel St	Shey's Ricky	Overgrown	8/4/2022		Sent Letter (MM)
	2 Bertha St	Weich & Son Inc	Overgrown	8/4/2022		Sent Letter (MM)
	Alpha St WA0407-020A	GA Community Development Assoc	Overgrown	8/4/2022		Sent Letter (MM)
3 08	Bertha St WA0407-020	R M Dixon Properties Inc	Overgrown	8/4/2022		Sent Letter (MM)
	Crawford St WA0407-020	Tunde Howard	Overgrown	8/4/2022		Sent Letter (MM)
	10 Elizabeth St	Casey Smith	Overgrown	8/4/2022 8/23/2022	 	Sent Letter (MM)
	Isabella St	Kenneth Rozier	Blight	9/13/2022		Sent Letter (MM)
		Mae Sarah Williams	Bight	9/13/2022		Sent Letter (MM)
	01 Owens St			9/13/2022	9/19/2022	Sent Letter (MM)
		Betty Gibson	Overgrown/Blight	<u> </u>	9/19/2022	
	Myers Ave WA0307-322	Wilson Aaryn Janae	Overgrown	9/13/2022	11/15/2022	Sent Letter (MM)
	06 Isabella St	Lee Davis	Unsafe	11/9/2022	11/15/2022	Sent Letter (MM)
	22 Columbus St	RHL Exchange LLC.	Blight	11/9/2022	11/17/2022	Sent Letter (MM)
	09 Gilmore St	Raynor Lois J Henderson	Overgrown	11/9/2022	11/16/2022	Sent Letter (MM) Letter returned
	108 Rhoda St	Waters Edward & Judy	Bligth	11/9/2022	 	Sent Letter (MM)
	B10 Rhoda St	crutchfield George & Judy Waters	Overgrown	11/9/2022		Sent Letter (MM)
	4 Seaman St	Jason Overstreet	Overgrown	11/9/2022	 	Sent Letter (MM)
	7 Gilmore St	Timmons James Edward	Blight	12/14/2022	├ ───	Sent Letter (MM)
	9 Gilmore St	Raynor Lois J Henderson	Blight	12/14/2022		Sent Letter (MM)
	3 Owens St	Dozier Kenneth	Blight	12/14/2022		Sent Letter (MM)
	01 Owens St	Williams Sarah Mae	Blight	12/14/2022		Sent Letter (MM)
	022 Isabella St	Spicer Nicole	Unsafe Structure	12/14/2022		Sent Letter (MM)
3 50	3 Owens St	Dozier Kenneth	Blight	12/14/2022		Sent Letter (MM)

	1601 Florida Ave	Allen Cornelia	Dlinka	1/12/2023		Send Letter (MM)
3		Gardner Liller Mae	Blight	1/12/2023		Send Letter (MM)
-	1910 Overton Ave	-	Blight			
3	1611 Kentucky Ave	Mayers Anzie	Overgrown	1/12/2023		Send Letter (MM)
3	1701 R L McGee Dr	Lewis Morris	Blight	1/12/2023	2/9/2023	Send Letter (MM)
3	1814 Rhoda St	Jerry E Dyal	Blight	1/12/2023		Send Letter (MM)
3	1701 Overton Ave	Sirmons Ronnie Lester	Blight	1/12/2023	2/9/2023	Send Letter (MM)
3	1521 Carolina Ave	Sweat Marvin Dwayne	Blight	1/12/2023		Send Letter (MM)
3	1810 Overton Ave	Russ Catherine Elizabeth	Blight	1/12/2023	2/0/2022	Send Letter (MM)
3	1601 Florida Ave	Allen Cornelia	Blight	1/12/2023	2/9/2023	Send Letter (MM)
3	1910 Overton Ave	Gardner Liller Mae	Blight	1/12/2023	2/9/2023	Sent Letter (MM)
3	1611 Kentucky Ave	Mayers Anzie	Overgrown	1/12/2023		Send Letter (MM)
3	1814 Rhoda St	Jerry E Dyal	Blight	1/12/2023	- /- /	Send Letter (MM)
3	1521 Carolina Ave	Sweat Marvin Dwayne	Blight	1/12/2023	2/8/2023	Send Letter (MM)
3	1810 Overton Ave	Russ Catherine Elizabeth	Blight	1/12/2023		Send Letter (MM)
3	1407 Pine St	Fisher Walter F Jr	Bligth	2/2/2023		Sent Letter (MM)
3	305 Chandler St	Tyre Henry Fred	Blight	2/22/2023		Sent Letter (MM)
3	1520 Roosevelt St	Tonja Padgett	Blight	2/22/2023		Sent Letter (MM)
3	532 Plant Ave	Cozy Nest Properties LLC	Unsafe Structure	2/22/2023		Sent Letter (MM)
3	0 Isabella St	Dozier Kenneth Cooper	Blight	4/12/2023		Send Letter (MM)
3	501 Owens St	Sarah Williams	Blight	4/12/2023		Sent Letter (MM)
3	1450 Isabella St	Ward Wyatt & Carolyn Bayles	Blight	4/12/2023	4/17/2023	Send Letter (MM)
3	503 Owens St	Kenneth Dozier	Blight	4/12/2023		Sent Letter (MM)
3	623 Owens St	Joseph Mizell Jr	Blight	4/12/2023	5/1 <u>/20</u> 23	Sent Letter (MM)
3	128 Phillips Ave	James Carol	Blight	4/12/2023		Sent Letter (MM)
3	1601 Florida Ave	Allen Cornelia	unsafe	5/1/2023		Sent Letter (MM)
3	1409 Georgia St	Aldridge Deloris	Blight	5/1/2023		Sent Letter (MM)
3	1502 Delaware Ave	Sabrina Johnson	Overgrown/unsafe	6/12/2023		Send Letter (MM)
3	1217 Francis St	Weir Willie Dayton	Blight	6/12/2023		Send Letter (MM)
3	1216 Ann St	Strickland Rentals Properties	Overgrown/Blight	6/12/2023		Sent Letter (MM)
3	0 Florida Ave / WA0502-065	Reid Jacqueline	Overgrown	6/12/2023		Sent Letter (MM)
3	1125 Georgia St	The Lyons Empire LL C	Overgrown	6/16/2023		Sent Letter (MM)
3	0 Folks St. WA1106 064	Arpen Allen E	Unsafe Structure	6/23/2023		Sent Letter (MM)
3	1411 Carswell Ave	Lucas Edward JR & Andre	Overgrown	8/7/2023	8/26/2023	Sent Letter (MM)
3	405 Spurgeon St	William Carter	Blight	8/7/2023		Sent Letter (MM)
3	825 Glenmore Ave	Jerry Dial	Overgrown	8/23/2023		Sent Letter (MM)
3	829 Glenmore Ave	John Martin & Jane H. & George H.	Blight	8/24/2023		Sent Letter (MM)
3	704 Gilmore St	Elery George	Blight	8/28/2023		Sent Letter (MM)
3	909 Bertha St	Ricky Maye	Blight	8/28/2023		Sent Letter (MM)
3	806 Caswell Ave	Garcia Erik Daniel	Unsafe	10/6/2023		Sent Letter (MM)
3	608 Izlar St	Mark & Velda Guthrie	Overgrown	10/17/2023	_	Sent Letter (MM)
3	0 Cleo st WA0302-069	Ada Mae Thompson	Overgrown	10/17/2023		Sent Letter (MM)
3	610 Seaman	Larry Hughes	Boat/Blight	12/7/2023		Sent Letter (MM)
3	606 Seaman St	Hilbert Denton	Boat/Blight	12/7/2023		Sent Letter (MM)
3	602 Seaman St	Larry Hughes	Boat/Blight	12/7/2023		Sent Letter (MM)
3	1114 Carswell Ave	Larry Hughes	Boat/Blight	12/7/2023		Sent Letter (MM)
3	824 Glenmore Ave.	Jerry Dyal	Blight	12/14/2023	12/14/2023	Phone call (MM)
3	104 Phillips Avw	Jennifer Lpez	Blight	12/14/2023	12/14/2023	Phone call (MM)
3	829 Glenmore Ave.	John Martin & Charles Porter	Blight (Vehicle)	12/21/2023	12/17/2023	Sent Letter (MM)
3	820 Glenmore Ave	Derrick Reese & RM Dixon	Blight	12/21/2023		Sent Letter (MM)
3	0 Glenmore Ave	Waycross Ice co. Inc	Blight	12/21/2023		Sent Letter (MM)
		waycross ice co. mic	DIIBLIC	12/21/2023		Sent Letter (wilwi)

Sent Letter (SS)		4/12/2024	វុកនូរទេ	Ilanah B nasu2	210-4071AW \ 12 Juni6W 0)
Sent Letter (SS)		3\51\5054	(ələidəv)tdgil8\structure/Blight(vehicle)	Tony & Danny Jacob	9vA notgninksW 107	
Letter Sent (KAT) Citation issued 10/7/22	10/4/2021	1202/91/6	Blight (vehicle)	Alvin Kennedy	.9vA notgnindsbW 10E	
Phone call (MM)	R ALLEY AND	9/4/2024	thgil8	epəʌindəS snəZ	1419 Carswell Ave	
Sent Letter (MM)		8\23\2024	Bilght	Gordon Claretta	530 Nicholls St	
Sent Letter (MM)		8/1/2024	Blight	Rhanda C Williams	1211 Francis St	
Sent Letter (MM)		8/1/2024	Blight	Nakisha Wilson	1101 Margaret St	
Sent Letter (MM)		8/1/2024	9162nU	Donnel & Willie Powell	1013 Margaret St	
Sent Letter (MM)		1/11/2024	Blight	A emisl & A B LLC	1413 Carswell Ave	
Sent Letter (MM)	1 1 1 1 1 1 1 1 1 1 1 1 1 1 1 1 1 1 1	1/11/2024	tdgil8	Betty Boatright	509 Folks St	
Sent Letter (MM)		1/11/2024	overgrown	Aaron Long	211 Norwood dr	
Sent Letter (MM)		6/13/2024	overgrown	Kkara Enterprise LLC	404 N Crawford St	-
Sent Letter (MM)	194	6/13/2024	Overgrown	3 Lancers LLC	500 Tebeau St	
Sent Letter (MM)		6/13/2024	Unsafe Structure	Rodney Dillon	9vA 9romore 813 Glenmore	
Sent Letter (MM)		6/13/2024	9162nU	Thomas Killingsworth	nJ aliiteS E19	_
Sent Letter (MM)		6/13/2024	Blight	Horace Taylor	913 Kennedy Sanders Way	-
Sent Letter (MM)		e/1/2024	Unsafe Structure	Christopher Teston	1125 Georgia St	
Sent Letter (MM)		e/1/2024	fight	John Green	802 Carswell Ave	
(MM) jiziv əmoH	2/30/2024	2/30/2024	Jright Unsafe/blight	Edwin Boatright	812 Gilmore St	
(MM) jiziv 9m0H	2/30/3034	2/30/2024	efision efision	Edwin Boatright	502 Gilmore St	
(MM) tisiv emoti	2/30/2024	2/30/2024	trial	Edwin Boatright	810 Gilmore St	-
Sent Letter (MM)	10070075	2/22/2024	tdail8	Timmons Iames Edward	907 Gilmore St	-
Sent Letter (MM)		2/9/2024	Overgrown	Wanda Carters	205 Owens St	_
Sent Letter (MM)		2/0/2024	Overgrown	Donnell George	1310 Elizabeth St	-
Sent Letter (MM)		2/6/2024	Overgrown	Pruit Amanda	12 Mary St 12 Mary St	-
(MM) Tette Letter (MM)	2/11/2024	2/9/2024	Bilght	Paul Mirlene Pierre	1106 Elizabeth St	-
(MM) Setter (MM)	2/12/2024	2/9/2024	143il8 143il8	Robert Nathaniel	1212 Elizabeth St	-
	VCUC/L1/5		14gil8 14gil8			-
Sent Letter (MM) Sent Letter (MM)		\$\6\505¢	Overgrown	Munro Patrick Hugh Welch KR Inc.	1214 Elizabeth St	-
Sent Letter (MM)		t/18/505t	Unsafe	Teresa Tanner	200 Folks St	-
Sent Letter (MM)		4/18/2024 4/18/2024	eteanU	Fluker Vertdale & Larry Joimes II	617 Folks St 632 McDonald St	-
Sent letter (MM)		4/18/2024	Overgrown	yerð meilliw لادم	912 Gilmore Ave	-
Sent Letter (MM)		t/18/2024	Overgrown	eneble2 obevle2	212 Folks St	-
(MM) fiziV amoH	4/18/2024	t/18/2024	Pool	nithem ndol	202 Banks St	_
	0202/81/0		Bilght	Fred Tyre	305 Ghandler St	-
Sent Letter (MM)	+707/01/h	t/11/505t	1 31.4			
Sent Letter (MM)	4/18/2024	3/27/2024	Jugud Jugud	Cathy Rocha	12 Solution 1021	_
Sent Letter (MM)	+707/07/	3/21/2024	trigila Blight	Brown Willie & Brenda	1201 Mary St	_
Sent Letter (MM) Sent Letter (MM)	t/18/2024	3/21/2024	thgild	Kurth Joseph	1120 Jane St	
Sent Letter (MM) returned/unable forward	t/11/2024	3/21/2024	elterno	Roselyn McDowell	1333 Margaret St	-
Sent Letter (MM)	3/26/2024	3/21/2024	9162nU	Bargeron Investments	312 Pendleton St	-
Sent Letter (MM)		5/20/2024	- Unsafe	Fowler Fred	611 Eads St	-
Sent Letter (MM)		1/19/2024	Unsafe Structure	Anta Harris	1304 Alpha St	-
Sent Letter (MM)		1/19/2024	5 Blight	Pifer Hetzel	702 Gilmore St	-
Sent Letter (MM)	ALL STOL STOLEN	1/10/2024	Blight	Smith Darrell	205 N Crawford St	-
(MM) tiziv 9m0H		1/17/2024	Basketball goal	Jordan Keica Lee	1411 Elizabeth St	_
(MM) tisiv 9m0H		1/11/2024	Basketball goal	Herbert Shakunda	1416 Elizabeth St	
Sent Letter (MM)		15/51/5053	Overgrowth	Cick States	1115 Margaret St	
Sent Letter (MM)		12/21/2023	Overgrowth	Gloria King	1122 Margaret St	1

4	1811 Montgomery St	Leo Gardner	Blight/ Vehicle	6/13/2024		Sent Uncertified Letter (SS)
	1811 Montgomery St	Cathy S Wilson	Blight/ Vehicle	6/13/2024		Sent Uncertified Letter (SS)
4	509 Washington Ave	Scott Rowell	Blight/Vehicle	6/13/2024	6/27/2024	Sent Uncertified Letter (SS)/Returned/unable to forward
4	1800 Gilmore St	Arthur L Platt	Overgrown/Camper	7/16/2024	0/2//2024	Sent Uncertified Letter (SS)
4	1308 Baltimore Cir	Ryan & Tiffany Hankia	Boat	9/5/2024	10/21/2024	Sent Letter (SS)/Returned/Unable to forward
4	600 St Marys Dr	Alice H Orange	Blight	9/6/2024	10/21/2024	Sent Uncertified Letter (SS)
5	334 Pineview Dr			1/8/2024		Sent Order (ned Letter (SS)
5	213 Butler St	Franklin E Hogue	Overgrowth		1/20/2024	
5		Jaime Addison	Blight	1/11/2024	1/20/2024	Sent Letter(GW)
	1601 Morningside Dr	Juanda Crawford	Blight	1/17/2024		Sent Letter(GW)
5	1209 Church St	La' Asia E Trent	Blight	6/7/2024		Sent Letter(GW)
5	502 Quarterman St	Leola Cooper C/O Ora Wright	Blight	6/7/2024	6/14/2024	Sent Letter(GW)
5	413 Thomas St	Leola Cooper C/O Ora Wright	overgrowth/unsafe structure	6/11/2024	6/14/2024	Sent Lettter(GW)
5	1048 Grove Ave Apt a	Nancy Plourde	Blight	6/12/2024		Sent Letter(GW)
5	1215 Parkway Dr	Shenquia Birden	Blight/overgrowth	6/12/2024		Sent Letter(GW)
5	418 Beaton Ln	Wayne Coleman	Overgrown/Blight /Unsafe	7/10/2024		Sent Letter (GW)
5	1118 Church St	Clarissa Fayson	Overgrowth/blight	7/10/2024		Sent Letter (GW)
5	1209 Church St	Trent La'Asia	Overgrowth/Blight	7/11/2024		Sent Letter (GW)
5	301 W Oneida St	Pauline Palmer	overgrowth/unsafe	7/11/2024		Sent Letter (GW)
5	1412 Alice St	Brittany Mercer	overgrowth/blight	7/11/2024	7/22/2024	Sent Letter (GW)
5	217 Quarterman St	Robert & Lavina Watson	Overgrowt/blight	7/11/2024		Sent Letter (GW)
5	2212 Spurgeon St	Lewis Bennett Jr	blight	7/16/2024		Sent Letter (GW)
5	301 W Oneida St	Paula Thrift	overgrowth/unsafe	7/19/2024	7/24/2024	Sent Letter (GW)
5	1116 Church St	Washington Heights LLC	overgrowth/unsafe	7/19/2024	7/24/2024	Sent Letter (GW)
5	316 W Oneida St	Milton Peavy	ovegrowth	7/19/2024		Sent Letter (GW)
5	303 Avalon Pl	Debra Giddens	Overgrowth/blight	7/19/2024	7/24/2024	Sent Letter (GW)
5	WA2002 027 / LAKEVIEW DR	Seasons Greenscapes Inc	Blight	8/7/2024	8/12/2024	Sent Letter (GW)
5	316 Thomas St	Calvin & Cathy Copeland	Blight(Vehicle)	8/8/2024	8/12/2024	Sent Letter (GW)
5	1601 Morningside Dr	Juanda Crawford	Blight(Vehicle)	8/8/2024		Sent Letter(GW) PLUS 1 UNCERTIFIED
5	215 Quartermar St	Johnny Gillans & Carolyn Rodgers	Unsafe/Overgrowth/Blight	8/8/2024		Sent Letter (GW)
5	602 Hertson Dr	Lester Sirmons & Keith Boatwright	Blight(Vehicle)	8/13/2024	8/26/2024	Sent Letter(GW)
5	2009 El Josa St	Michael Goddard Jr	Blight	8/13/2024	8/16/2024	Sent Letter(GW)
5	303 B Avalon Place	Shedrick Porter	Overgrowth	8/26/2024		Sent Letter (GW)
5	315 Butler St	Torrence McGauley	Overgrowth	8/26/2024		Sent Letter (GW)
5	213 Butler St	Jaime Addison	Overgrowth	8/26/2024	9/5/2024	Sent Letter (GW)
5	505 Butler St	Garrett Burse	Blight	8/28/2024	8/31/2024	Sent Letter (GW)
5	412 Thomas St	Sam Sellers	Blight	8/28/2024	·	Sent Letter (GW)
5	407 Butler St	Russell Lee	Blight	8/28/2024	9/4/2024	Sent Letter (GW)
5	418 Beaton Lane	Wayne Coleman	Blight/Unsafe	8/28/2024		Sent Letter (GW)

DIST	Location Address	Owner	Violation (s)	Letter Sent	Date Rec	Notes WITH DATE SIGNED AND SUBMITTED TO ATTORNEYS
וכוס	Location Address	Owner	violation (s)	Letter Sent	Date Net	OFFICE
1	1212 Vernon St	Kemuel A Clark	Overgrown	9/30/2020	10/26/2020	Filed with city Attorney 01/13/2021 (TJM)
1	0 MLK Dr WA0713-077	Elizabeth Williams	Overgrown	8/5/2021	8/21/2020	file with attorney (MM) 12/30/2021
1	0 Daniel ST WA0713-078	Carlos Causillas	Overgrown	8/5/2021	8/21/2020	file with attorney (MM) 12/30/2021
1	1623 Thomas St	Delores Lockhart	Unsafe	10/8/2021	10/31/2021	Sent Letter (MM)unclaimed-unable to forward
1	1621 Thomas St	Debbie S Tucker	Overgrown	1/7/2022	1/13/2022	Sent Letter (MC)
1	1303 Long Bewick St	Courtney Baldwin	Overgrown	1/20/2022	1/31/2022	Sent Letter (MC) RETURNED; Filed with Attorney 6/13/2021
1	833 Long Bewick St	James A Grant	Overgrown	1/31/2022		Sent Letter (MC)Filed with Attorney 6/13/2021
1	938 Pearlie Bowden Dr	Daniel simon	Overgrown	1/31/2022	2/12/2022	Sent Letter (MC) RETURNED Filed with Attorney 6/13/2021
1	913 Pearlie Bowden Dr	Karen Bass	Overgrown	1/31/2022	3/8/2022	Sent Letter (MC) RETURNEDFiled with Attorney 6/13/2021
1	1101 Robert St	Matthew Harris	Unsafe Structure	1/31/2022		Sent Letter (MC); Sent to Magistrate Court / Mobile Home (MC)
1	934 Groover St	Carmen & Albert Toll	Unsafe Structure	2/14/2022	3/14/2022	Sent Letter (MC) Filed with Attorney 6/13/2021; Cert of Unsafe Structure recorder 02.16.2023 (MM)
1	775 Ossie Davis Pkwy	Andrew Flucker	Blight	3/1/2022	3/9/2022	Sent Letter (MC) Filed with Attorney 6/13/2021
1	997 McDonald St	Andrew Flucker	Blight	3/1/2022	3/9/2022	Sent Letter (MC) Filed with Attorney 6/13/2021
1	911 Thomas St	Delbora R Taylor	Blight	3/14/2022	3/24/2022	Sent Letter (MC) Filed with Attorney 6/13/2021
1	1724 Martin Luther King Dr	Gerald Genoa Johnson	Overgrown	3/14/2022	3/21/2022	Sent Letter (MC) RETURNED Filed with Attorney 6/13/2021
1	1320 Rosevelt St	Mark H Bryars	Blight	3/14/2022		Sent Letter (MC)Filed with Attorney 6/13/2021
1	853 Thomas St	Carlos Cortes & Juan A Coronilla	Overgrown	4/13/2022	5/5/2022	Sent Letter (MC) Filed with Attorney 6/13/2021
1	920 Evans Way	Audwin Fluker Sr	Overgrown	4/18/2022	5/11/2022	Sent Letter (MC) RETURNED Filed with Attorney 6/13/2021
1	916 Arnold McKinney Dr	Walter Bruce Simmmos Jr	Overgrown	10/4/2022		File with Attorney (MC) 5/24/2023
1	1026 Albany Ave	James Anderson	Blight	3/21/2023	3/27/2023	Filled with Attorney (MC) 11/14/2023
1	1623 Thomas St	Delores C Lockhart	Overgrown/Unsafe	4/19/2023	5/14/2023	Sent Letter (MC) RETURNED
1	1505 Martin Luther King Dr	Laura Annie Cooper	Overgrown/Blight	5/22/2023	6/16/2023	Filled with Attorney (MC) 11/14/2023
1	907 Daniel St	Andrew Pitts	Unsafe Structure	5/22/2023		Filled with Attorney (MC) 11/14/2023
1	1505 Martin Luther King Dr	Laura Annie Cooper	Overgrown/Blight	5/22/2023	6/16/2023	Sent Letter (MC) RETURNED
1	1279 Thomas St	Leola Holmes Cooper	Overgrown	5/22/2023	5/31/2023	Sent Letter (MC) RETURNED
1	1503 Martin Luther King Dr	Rosa Lott Clark	Overgrown	5/22/2023	5/30/2023	Filed with Attorney (MC)
1	1284 Ossie Davis PKWY	Leola Homes Cooper	Overgrown	6/16/2023	6/26/2023	Sent Letter (MC) RETURNED
1	1289 James St	Aggie Adamson	Overgrown	7/3/2023	8/8/2023	Filled with Attorney (MC) 11/14/2023
1	1408 Bethune St	John W Wesley	Overgrown	7/3/2023		Filled with Attorney (MC) 11/14/2023
1	WA0604 235 Vernon St	Jordan Property Management	Overgrown	7/3/2023	7/26/2023	Filed With Attorney (MC) 12/14/2023
1	1214 Vernon St	Kemuel A Clark	Overgrown	7/3/2023	7/12/2023	Filed with Attorney (MC); Unsafe Structure filed and recorded 01.04.2024; (MC) (chg \$25; AL)
1	807 Short Bewick St	Sherry Tinnyhill	Overgrown	8/14/2023	8/31/2023	Filled with Attorney (MC) 11/14/2023
1	826 Arnold McKinney Dr	Algertha Robbins	Overgrown	8/14/2023	9/17/2023	Filled with Attorney (MC) 11/14/2023
1	827 Arnold McKinney Dr	George W Brown	Overgrown	8/14/2023	8/23/2023	Filled with Attorney (MC) 11/14/2023
1	1009 Effie St	Greater Mt Zion AME Church	Overgrown/Unsafe	8/14/2023	8/18/2023	Filled with Attorney (MC) 11/14/2023
1	904 Jones St	Mamie & Theordore Andrews	Overgrown	8/14/2023	9/12/2023	Filled with Attorney (MC) 11/14/2023
1	902 K St	Natasha Pearson	Overgrown	8/21/2023	5/12/2025	Filed with Attorney (MC) 11/14/2023
1	1258 Long Bewick St	Juanita Tyson	Overgrown	8/21/2023	9/12/2023	Filled with Attorney (MC) 11/14/2023
1	1027 Roberts	Gwendolyn Anderson Virgil	Overgrown	8/21/2023	9/12/2023	Filed With Attorney (MC) 12/14/2023; Unsafe Structure filed and recorded 01.04.2024; (MC) (chg \$25; AL)
1	912 K St	Charlie Carter	Overgrown	8/21/2023	9/5/2023	Filled with Attorney (MC) 12/14/2023
1	971 G St	McKeon Rodgers	Overgrown/Unsafe	10/16/2023	51512025	Filed With Attorney (MC) 12/14/2023
1	1008 Ossie Davis Pkwy	Alfreda F Adams Cobb	Unsafe	10/16/2023		Filled with Attorney (MC) 12/14/2023
1	1425 Ossie Davis Pkwy	Hardik Patel	Overgrown/Unsafe	10/16/2023	10/21/2023	Filed with attorney (MC)
1	1255 Long Bewick St	Charlie Mae Morris	Overgrown	11/13/2023	10/21/2023	Filed With Attorney (MC) 12/14/2023
1	1418 Rockefeller Street	HEYWARD GOODWIN	Unsafe Structure	11/13/2023		Filed with WCSC - 04.24.2019 (MM); 2ND COPY OF FILE SEND TO AT
				and the second se		09.11.2019; Court Date October 2, 2019

951.63 Lited with city strugt Lited with city strugt Litty 2020 0. MX CP, WOOT3-DFS Letts Hanceld Dergrown Field with city strugt Litty 2020 1324.0013-076 Letts Hanceld Dergrown Si ki 2021 Si ki 2021 1324.0013-076 Letts Hanceld Dergrown Si ki 2021 Si ki 2021 1324.0013-076 Letts Hanceld Dergrown Dergrown Si ki 2021 1324.0013-076 Letts Hanceld Dergrown Si ki 2021 Si ki 2021 1324.0013 Monten Kanceld Dergrown Dergrown Si ki 2021 1314.0013-016 Dergrown Dergrown Si ki 2022 Di 11472 1324.0014 Dergrown Dergrown Si ki 2022 Di 1147202 1314.0014-0144 Dergrown Dergrown Di 2142022 Di 2142022 1314.0014 Dergrown Dergrown Di 2142022 Di 2142022 1314.0014 Dergrown Dergrown Di 2142022 Di 2142022 1314.0014 Dergrown Di 2142022 Di 2142022 <		914 Arnold Mckinney	Horace welch	Overgrown/Blight	Filed With City Attny		Filed with Attorny 11/27/2020
1000 Dimiler Control 213/2021 1124 Dimiler Nemery Green 213/2021 1232 Dimiler Not Witten & Matter Not Witten 213/2021 133 Filteriams Not Witten & Matter Not Witten 213/20201 133 Filteriams Not Witten & Matter Not Witten 213/20201 133 Filteriams Not Witten & Matter Not Witten 213/20201 133 Filteriams Not Witten & Matter Not Witten 213/20201 133 Filteriams Not Witten & Matter Not Witten 213/20201 133 Filteriams Not Witten Not Witten 213/20201 133 Fil	-	951 G St	Joseph Jordan	Overgrown	Filed with city attny	11/27/2020	Filed with Attorney (MC) 11/27/2020
1006 Daniel st Kennehy George Overgrown 21/3/2020 1322 Daniel st Malone Maudean Unsile Sucture 3/3/3/2020 1322 Daniel st Malone Maudean Desgrown 3/3/3/2020 955 Cubs St Lok Walker & Maceo princon Desgrown 9/3/2/2020 3/14/2020 911 Ereman St. Downer St Walser St. Downer St Walser St. 10/12/20200 10/12/20200 911 Ereman St. Downer St Walser St. Downer St Walser St. 10/12/20200 10/12/20200 911 Ereman St. Downer St. Downer St. Downer St. 10/12/20200 10/12/20200 911 Ereman St. Downer St. Downer St. Downer St. 10/12/20200 10/12/20200 912 Ereman St. Downer St. Downer St. Downer St. 10/12/2020 10/12/2020 912 Ereman St. Downer St. Downer St. Downer St. Downer St. 10/12/2020 10/12/2020 912 Ereman St. Downer St. Downer St. Downer St. Downer St. 10/12/2020 10/12/2020 912 Erenan St. Downer St.	-	0 MLK Dr / WA0713-076	Jetta Financial LLC	Overgrown		2/18/2021	9/29/2021 (MM)
13.24 Daniel St. Matter Macto Inform Unsile Sucture 3/14/000 51.24 Daniel St. Ink Walfer Auco Infrom Dergrowin 3/14/2014 3/14/2014 52.00.51 UXCTIFUCM NTMST Disele Succure 3/14/2014 3/11/2011 50.56 Douglaw Mint Douglaw Mint Disele Succure 3/14/2014 3/11/2010 51.57 Douglaw Mint Douglaw Mint Douglaw Mint Disele Succure 3/14/2014 3/11/2010 51.31.67 Douglaw Mint Douglaw Mint Douglaw Mint Disele Succure 3/14/2014 3/11/2010 51.31.76 Mont Elline Douglaw Mint Disele Succure 3/22/2020 10/11/2020 51.31.76 Mont Elline Douglaw Mint Mont Elline 10/12/2020 10/12/2020 51.31.76 Mont Elline Disele Succure Dis22/2020 10/12/2020 10/12/2020 51.31.76 Mont Elline Disele Succure Dis22/2020 10/12/2020 10/12/2020 51.76 Disele Succure Dis22/2020 Dis22/2020 10/12/2020 10/12/2020<	1	1008 Daniel st	Kennedy George	Overgrown		2/18/2021	9/29/2021 (MM)
Stor Code St Low Maller & Maceo Infration Deergework Stor Code St Stor Code Stor Code St Stor Code St	-	1324 Daniel St	Malone Maudean	Unsafe Stucture		3/18/2020	9/29/2021 (MM); Unsafe Structure filed and recorded 06.02.2022; (MM) (chg 525; A1); Pending Renewal of Final Permit: - 6months; Only per the Judge/After Jan28th if not Up To Code, City to Received Demo Order (IMM); Judge Extend Jan28th if not Up To Code, City to Received Demo Order (IMM); Judge Extend Demonstration 2012 37032 for a refutional 6 months.
0 Monter St. WOOTER OLIN FILIST Unsafe/ Elect. 21/2/2014 21/2/2010 109 Monter St. Douglas Whiter Unsafe/ Elect. 200/2010 201/2/2010 201/2/2010 311 Ferentis St. Douglas Whiter Overgrown 925/2/2010 101/2/2020 101/2/2020 311 Ferentis St. Monter St. Douglas Whiter Overgrown 925/2/2010 101/2/2020 101/2/2020 311 Ferentis St. Monter St. Jonestice 0.2026/2010 101/2/2020 101/2/2020 311 Ferentis St. Monter St. Jonestice 0.0728/0020 101/2/2020 101/2/2020 311 Ferentis St. Monter St. Jonestice Monter St. Jonestice Monter St. J01/2/2021 101/2/2020 312 Ferentis St. Dominique Inform Electrice JJJ2/2022 JJJ2/2022 J1/8/2022 313 Ferentis St. Dominique Inform Electrice JJJ2/2022 J1/8/2022 JJJ2/2022 313 Ferencis St. Dominique Inform Electrice JJJ2/2022 JJJ2/2022 JJJ2/2022 313 Ferencis St. Dominique Inform<		952 Oaks St	Lois Walker & Maceo Johnson	Overgrown/Blight			Filed with Attorney (MC)
705 905 EdnSt Box/Titler ILUY F Unsel Exturcture 21/2/2020 21/12/2020 911 EdnS S Fred Fowler Overgrown 92/5/2020 10/12/2020 911 EdnS S Fred Fowler Overgrown 92/5/2020 10/12/2020 911 EdnS S Fred Fowler Overgrown 92/5/2020 10/12/2020 911 EdnS S JORDAN OSEPH Overgrown 92/5/2020 10/12/2020 912 EdnS S JORDAN OSEPH Overgrown 10/26/2020 10/12/2020 912 Freinan S JORDAN OSEPH Overgrown 10/26/2020 10/12/2020 912 Mercide Ave Rinth WY LEWKET Bight 71/12/2022 8/19/2021 912 Mercide Ave Reintel Bight Dvergrown 10/12/2020 1/12/2022 912 Mercide Ave Reintel Bight Dvergrown 1/12/2022 1/12/2022 912 Mercide Ave Reintel Bight Dvergrown 1/12/2022 1/12/2022 912 Mercide Ave Reintel Bight Dvergrown 1/12/2022 1/12/2022 912 Mercide Ave Reintel Bight	2	0 Marion St WA1905-023	WOOTEN OLIN TRUST	Unsafe/ Elect	10/1/2014		File is with City Attorney
955 Gab St Douglas White Overgrown 975 / 2020 10/12/2020 311 Freemans Merry Bine Reach Overgrown 915 5457 10/12/2020 10/12/2020 311 Freemans Inter Forman Overgrown 01/26/2020 10/12/2020 10/12/2020 311 Freemans Internation Prema King Overgrown 01/26/2020 10/12/2020 312 Faders Jonande Overgrown 01/26/2021 10/12/2020 10/12/2020 312 Faders Jonande Overgrown Overgrown 10/26/2021 10/12/2020 312 Faders Binder Six Richard J Berny LEWIS II & SHIRLEY F Bigh/Unsafe/unsafe	2	708 Homer St	BOATRIGHT BILLY F	Unsafe Structure	2/10/2017	2/17/2017	2/8/2019
911 Edits St. First Fonder Overgrown 9912 Edits St. 10/22/2020 10/22/2020 317 Firemen St. Errent St. Errent St. Distribution St. Distribution St. 10/22/2020 10/22/2020 317 Firemen St. Errent St. Distribution St. Distribution St. 10/22/2020 10/22/2020 317 Firemen St. Errent St. Distribution St. Distribution St. 10/22/2020 10/22/2020 312 Firemen St. Errent AL Instruct Errent St. Distribution St. Distribution St. 10/22/2021 10/22/2021 132 Breasted Am Errent AL Instructure Distribution St. Distribution St. 10/22/2021 10/22/2021 132 Breasted Am Distribution St. Distribution St. Distribution St. 10/22/2021 10/22/2021 132 Breasted Am Distribution St. Distribution St. Distribution St. 10/22/2021 10/22/2021 132 Breasted Am Distribution St. Distribution St. Distribution St. 10/22/2021 11/12/2022 11/12/2022 132 Breasted Am Distribution St. Distribution St.	2	905 Eads St	Douglas White	Overgrown	9/25/2020	10/12/2020	File with City Attorney 6/4/2021 (KAT)
311 Filterians 1: Moly Edite foach Dergrown 1970/2020 311 Filterians 1: Moly Edite foach Dergrown 1970/2020 813 Filterians 1: DRDAN JOSEH Unsafe 1970/2020 813 Edd S1 DRDAN JOSEH Bigh/Unsafe/Unft 1378/2020 814 Edd S1 DRDAN JOSEH Bigh/Unsafe/Unft 137/2022 913 Matters S: Dominique Hightover Bigh/Unsafe 137/2022 113 Wolfers S: Bengum Derry Distribution 137/2022 11/15/2022 113 Wolfers S: Rehard J Bergman Jr Dergrowm Dight 11/12/2022 11/15/2022 113 Wolfers S: Rehard J Bergman Jr Dergrowm Dight 11/12/2022 12/15/2022 113 Wolfers S: Rehard J Bergman Jr Dergrowm Dight 11/12/2022 12/15/2022 113 Wolfers S: Rehard J Bergman Jr Dergrowm Dight 1/11/2022 12/15/2022 113 Wolfers S: Rehard J Bergman Jr Dergrowm Dight 1/11/2022 1/11/2022 113 Wolfers S: Rehard J Bergman Jr Dergrowm Dight 1/11/2022 1/11/2022 </td <td>2</td> <td>911 Eads St</td> <td>Fred Fowler</td> <td>Overgrown</td> <td>9/25/2020</td> <td>10/12/2020</td> <td>File with City Attorney 6/4/2021 (KAT)</td>	2	911 Eads St	Fred Fowler	Overgrown	9/25/2020	10/12/2020	File with City Attorney 6/4/2021 (KAT)
3J. T Freman Immark trigg Overgrown 197/20200 197/20200 613 Str. (00AbN USER) Unsile 12/12/2021 12/12/2021 12/12/2021 802 Gargerss Str.Tict NIM L EWS Experiment 12/12/2021 12/12/2021 12/12/2022 1303 Waters St. Deminite Mittory Derigrown 13/12/2021 13/12/2022 13/12/2022 1303 Waters St. Deminite Mittory Deminite Mittory 13/12/2022 13/12/2022 13/12/2022 1303 Waters St. Deminite Mittory Deminite Mittory Deminite Mittory 13/12/2022 13/12/2022 1303 Water St. Deminite Mittory Big/M Derigrown 13/12/2022 13/12/2022 1303 Water St. Deminite Mittory Derigrown 13/12/2022 13/12/2022 13/12/2022 1303 Water St. Deminite Mittory Derigrown Derigrown 13/12/2022 13/12/2022 1304 Mater St. Deminite Mittory Derigrown 13/12/2022 13/12/2022 13/12/2022 1304 Mater St. Deminit Mittory Dericy Cominite Mittory	2	311 Fireman St.	Molly Elaine Roach	Overgrown	10/20/2020		With city attorney (1/11/21) KAT
G3 Eads St DORAN JOSEPH Unsafe Junk 10/3/20/200 10/3/20/200 1302 Congress St Richard Jagmann ir Diegronn (Jagmann ir 0/3/3/2011 8/10/2021 1302 Congress St Richard Jagmann ir Diegronn (Jagmann ir 0/3/3/2021 8/10/2021 1302 Matters St Benim Cherry Bight Diegronn 1/3/2022 8/10/2021 1303 Walters St Ronne Miller Bight Diegronn 1/3/2022 1/3/2022 1303 Walters St Ronne Miller Bight/Oregronn 1/3/2022 1/3/2022 1/3/2022 1303 Walters St Terry & Lower St Divergrown DisplayLoug 1/3/2022 1/3/2022 1301 Walters St Terry & Lower St Divergrown DisplayLoug 1/3/2022 1/3/2022 1301 Walters St Terry & Lower St Divergrown DisplayLoug 1/3/2022 1/3/2022 1301 Walters St Terry & Lower St Divergrown DisplayLoug 1/3/2022 1/3/2022 1301 Walters St Terry & Lower St Divergrown DisplayLoug 1/3/2022 1/3/20	~	317 Fireman	Jermae King	Overgrown	10/20/2020		With city attorney (1/11/21) KAT
B02 Gengres St. SYATEN IMMY LEWS III & SHIRLY F Bigh/Unsafe/unit 12/16/2020 12/16/2021 12/	~	623 Eads St	JORDAN JOSEPH	Unsafe	10/28/2020		File with City Attorney 3/16/2021 (TJM); Unsafe Structure 03.18.2021 recorded
1302 Reverside Ave Rehard I Begrann Ir Overgrown/Bight 1/4/2021 0/4/2021 1312 Watters St. Denimour Cherry Derigent Derigent 0/4/2021 0/2/2021 1319 Watters St. Denimour Cherry Derigent Derigent Derigent 0/2/2022 1/13/2022	~	802 Congress St	STATEN JIMMY LEWIS III & SHIRLEY F	Blight/unsafe/unfit	12/18/2020		1/5/2021 (TJM)
911 Martini St. Benjamin Cherry Bight Bi	2	1302 Riverside Ave	Richard J Bergmann Jr	Overgrown/Blight	7/14/2021		File with Attorney (MC) 11/1/2021
113 Walters St. Domingue Hightower Overgrown 10/21/2023 10/26/2021 10/26/2021 133 Walters St. Romue Miles Bight 11/12/2022 11/	~	917 Marion St.	Benjamin Cherry	Blight	8/9/2021	8/10/2021	File w/City Attorney 7/28/2022 (KAT)
1303 Wolder St. Route Mules Bight 1/1/2022 1/1/2022 1/1/2022 1813 Hunter St. Robert Carthers Bight 1/1/1/2022 1/1/2022 1/1/2022 1813 Hunter St. Robert Carthers Bight 1/1/1/2022 1/1/1/2022 1/1/1/2022 120 Yung Hous Terry & Loretta Baughenbaugh Unselfe Structure 2/1/1/2022 1/1/1/2022 1/1/1/2022 120 Yung Hous Terry & Loretta Baughenbaugh Unselfe Structure 2/1/1/2022 1/1/1/2022 1/1/1/2022 120 Yung Hous Intervine Bight/Overgrown 3/1/1/2022 1/1/1/2022 1/1/1/2022 120 Yung Houldon St. Intervine Domenom Mule Bight/Overgrown 3/1/1/2022 1/1/1/2022 120 Yung Houldon St. Intervine Domenom Mule Bight/Overgrown 3/1/1/2022 Returned 120 Yung Houldon St. Intervine Domenom Mule Bight/Overgrown 3/1/1/2022 Returned 120 Yung Hould St. Intervine Domenom Mule Bight/Overgrown 3/1/1/2022 Returned 120 Yung Hould St. <	2	119 Walters St	Dominique Hightower	Overgrown	10/21/2021	10/26/2021	Sent Letter (MC) RETURNED Filed with Attorney 6/13/2021
1313 Hondo St., 1313 Hondo St., 1445 Rode St., 1281 Montel St., 1281 Montel St., 1281 Montel St., 1281 Montel St., 1281 Montel St., 1280	~	1303 Wadley St.	Ronnie Miles	Blight	1/3/2022		File w/ City Attorney 7/28/2022 (KAT)
1818 Hunter St. Robert Carriters Bight Dist. 111/12022 1/111/12022	~	1819 Rhoda St.	Jerry E. Dyal	Unsafe Structure	1/11/2022	1/18/2022	File w/City Attorney 7/28/2022 (KAT)
1817 Rhoda St. Timothy S. Beverly Overgrown/Bight 1/11/2022 returned 120 Moda St. Terry A. Lowers Tark Unsafe Structure 2/14/2022 2/22/2022 120 Moda St. Terry A. Lowers Tark Unsafe Structure 2/14/2022 1/15/2022 1/15/2022 130 Moda St. Terry A. Lowers Tark Display Miscon 3/14/2022 1/15/2022 1/15/2022 1301 Moda St. Courting Bight/Overgrowin 3/14/2022 3/14/2022 4/12/2022 1301 Moda St. Contrad Maria Newton Overgrowin 3/14/2022 4/12/2022 201 Matzard St. Contrad Maria Newton Overgrowin 3/14/2022 4/12/2022 201 Matzard St. Contrad Maria Newton Overgrowin 3/14/2022 4/12/2022 201 Matzard St. Contrad Maria Newton Overgrowin 3/14/2022 4/12/2022 201 Matzard St. Finitis Structure 3/14/2022 4/12/2022 201 Matzard St. Finitis Structure 3/14/2022 4/12/2022 201 Matzard St. Finitis Structure 3/14/2022 <td>~</td> <td>1818 Hunter St.</td> <td>Robert Carithers</td> <td>Blight</td> <td>1/11/2022</td> <td>1/18/2022</td> <td>File w/ City Attorney 7/28/2022 (KAT)</td>	~	1818 Hunter St.	Robert Carithers	Blight	1/11/2022	1/18/2022	File w/ City Attorney 7/28/2022 (KAT)
220 Virgil St. Chery IA. Jowers Et Al Unsafe Structure 213/17022 213/17022 213/17022 213/17022 121/12022 121/12022 121/12022 121/12022 121/12022 121/12022 121/12022 121/12022 121/12022 121/12022 121/12022 121/12022 121/12022 121/12022 121/12022 121/12022 121/12022 121/12022 121/12022	~	1817 Rhoda St.	Timothy S. Beverly	Overgrown/Blight	1/11/2022	returned	File w/ City Attorney 7/28/2022 (KAT)
JASH Mood St. Terry & Lorenta Daraghenbaugh Unstate Structure 27/3/2022 Title Search JASH Mod St. Dohn Malison St. Dohn Malison St. Dohn Malison St. Dohn Malison St. Jash Malison St. Ja	~	720 Virgil St.	Cheryl A. Jowers Et Al	Unsafe Structure	2/14/2022	2/22/2022	File w/ City Attorney 7/28/2022 (KAT)
1000 Bard St.Dation MittonBigh/Uvergrown2/23/2022Itile-sarch1306 Washington Area.Alan Garny M. JacobBigh/Uvergrown3/9/20223/15/2022Alan St.1306 Washington Area.Tory & Darny M. JacobBigh/Uvergrown3/9/20223/15/2022Alan St.1301 Byrd St.Crystal Maria NewtonOvergrown3/14/2022ReturnedWashington Area.Expr. K.Crystal Maria NewtonOvergrown3/14/2022Al12/20221301 Byrd St.Crystal Maria NewtonOvergrown3/14/2022Al12/20221201 Hazard St.)Crystal Maria NewtonDoregrown3/14/2022Al12/20221201 Hazard St.ExpressionBigh/Urbergrown3/14/20224/21/20221201 Washington Area.Bigh/Urbergrown4/12/20224/21/20221201 Huley St.Louise R. SimmorsUnsafe/Bight/Overgrown4/12/20224/21/20221301 Bhoda St.Louise R. SimmorsUnsafe/Bight/Overgrown4/12/20225/3/20221301 Bhoda St.Louise R. SimmorsUnsafe/Bight Voergrown4/12/20225/3/20221301 Bhoda St.Louise R. SimmorsUnsafe/Bight Voergrown6/19/20225/3/20221301 Bhoda St.Louise R. SimmorsUnsafe/Bight5/21/20225/3/20221301 Bhoda St.IntalektisUnsafe/Bight5/21/20225/3/20221301 Bhoda St.IntalektisUnsafe/Bight5/21/20225/3/20221301 Bhoda St.IntalektisUnsafe/Bight5/21/20225/3/20221301 Bhod	~	1604 Hood St.	Terry & Loretta Daughenbaugh	Unsafe Structure	2/15/2022	Title Search	File w/ City Attorney //28/2022 (KAT)
1301 Bytrd Str. Date Fault BigRU/Overgrown 3/9/2022 3/15/2022 3/15/2022 1101 Madisnington Ave. Tony & Damy M. Jacob BigRU/Overgrown 3/9/3022 3/15/2022 3/15/2022 1201 Bytrd St. Countrey Baldwin Overgrown 3/14/2022 Returned 1201 Bytrd St. Countrey Baldwin Overgrown 3/14/2022 8/12/2022 201 Bytrd St. Countrey Baldwin Overgrown 1/12/2022 4/12/2022 202 Bytrd St. Louise K. Simmons Unsafe/Bight/Unsafe/Overgrown 4/12/2022 4/12/2022 203 Hurley St. Flaucet Unsafe/Bight/Unsafe/Overgrown 4/12/2022 5/12/2022 218 Hurley St. Flaucet A antonio Unsafe/Overgrown 8/12/2022 5/12/2022 218 Hurley St. Elabeth Jones (conthy Waters Overgrown	~ ,	1405 Brad St.		Bilght/Overgrown	7/02/27/27	little search	
1301. Medissim Current Simulation Dergrowen Simulation Simulation <td>~</td> <td>1305 Washington Ave.</td> <td>Alan G. Paul</td> <td>Blight/Uvergrown</td> <td>3/8/2022</td> <td>CCOC/ 31/ C</td> <td>File W/ Uty Attorney //28/2022 (KAT)</td>	~	1305 Washington Ave.	Alan G. Paul	Blight/Uvergrown	3/8/2022	CCOC/ 31/ C	File W/ Uty Attorney //28/2022 (KAT)
Wat311 07:1Wat31 07:1Keturned207 Hazard St.Crystal Maria NewtonOvergrown3/14/2022Returned207 Hazard St.Crystal Maria NewtonOvergrown3/14/2022Returned207 Hazard St.Crystal Maria NewtonOvergrown3/14/2022Returned207 Hazard St.Cather IndesBight/Vinsfe/Overgrown3/14/20224/12/202270500: 400 Rhoda St.Cather IndesBight/Vinsfe/Overgrown4/7/20224/12/2022715 Williams St.Louse K. SismonsUnsafe/Bight/Overgrown4/7/20221/14 search715 Williams St.Louse K. SismonsUnsafe/Bight/Overgrown4/7/20225/13/2022715 Williams St.George Grutchfield & Judy WatersOvergrown8/17/20225/13/2022715 Williams St.Jatolio C. WashingtonOvergrown8/12/20228/13/2022715 Williams St.Jatolio C. WashingtonUnsafe/Bight/Overgrown8/12/20228/13/2022715 Williams St.Jatolio C. WashingtonOvergrown8/12/20228/13/2022715 Williams St.Jatolio C. WashingtonOvergrown8/12/20228/13/2022715 Williams St.Jatolio RhodaS/21/20228/13/20228/13/2022715 Williams St.Jatolio C. WashingtonS/12/20228/13/20228/13/2022715 Williams St.Jones St.Joregrown8/12/20228/13/20228/13/2022715 Williams St.Jones St.Joregrown8/12/20228/13/20228/13/2022715 Williams St.Jones St. </td <td>~</td> <td>1 201 Burd St</td> <td>Fully & Latiny INI. Jacob Courtney Baldwin</td> <td>Digit/Overgrown</td> <td>2202/01/E</td> <td>at 10 2022 Returned</td> <td>File w/ City Attorney 7/28/2022 (MAT)</td>	~	1 201 Burd St	Fully & Latiny INI. Jacob Courtney Baldwin	Digit/Overgrown	2202/01/E	at 10 2022 Returned	File w/ City Attorney 7/28/2022 (MAT)
207 Harzard St. Cyrstal Maria Newton Overgrown 3/14/2022 Returned 710 Washington Ave. Roy E. Hicks Bight 3/30/2022 4/12/2022 A/12/2022 710 Washington Ave. Roy E. Hicks Bight/Uventicle 3/30/2022 4/12/2022 4/12/2022 60 Scotz Ost (Rhocia St.) Karthien Rat. Herrin Bight/Uventicle 4/17/2022 1/16 search 60 Scotz Ost (Rhocia St.) Karthien St. Louse R. Simmons Unsafe/Bilght/Overgrown 4/17/2022 7/18/2022 713 Hurley St. Frances T. Hawkins Overgrown 4/27/2022 7/18/2022 130 Rhold St. Gator Cushtifield J. Judy Waters Overgrown 4/27/2022 7/18/2022 130 Rhold St. Eitabeth Jones (tenant) Bight/Overgrown 4/27/2022 7/18/2022 130 Rhold St. Itabeth Jones (tenant) Bight/Overgrown 4/27/2022 7/18/2022 130 Rhold St. Itabeth Jones (tenant) Bilght/Overgrown 5/27/2022 7/18/2022 130 Rhold St. Itabeth Jones (tenant) Bilght/Overgrown 8/12/2022 7/18/2022	~	WA1811 027 (Hazzard St.)	Crystal Maria Newton	Overgrown	3/14/2022	Returned	File w/ City Attorney 7/28/2022 (KAT)
710 Washington Ave. Roy E. Hicks Bight Verhicle) 3/30/2022 4/2/2022 4/2/2022 0705C02-004 (Rhoda St.) Catherine Russ Bight Verhicle) 4/6/7022 4/2/2022 4/2/2022 156 State St. Loutee Rts. Duitee Rts. Display 4/6/7022 4/12/2022 4/12/2022 156 State St. Loutee Rts. Duitee Rts. Duitee Rts. S12/7022 4/32/2022 4/32/2022 1810 Rhoda St. Frances T. Hawkins Overgrown/Bight 4/27/2022 5/3/2022 7/3/2022 1810 Rhoda St. Antonio C. Washington Overgrown/Bight 5/27/2022 7/12/2022 7/12/2022 1810 Rhoda St. Antonio C. Washington Overgrown 5/27/2022 7/12/2022 7/12/2022 1709 Hood St. Inter St. Inters Structure 7/12/2022 7/13/2022 7/13/2022 1810 Rhoda St. Inters Rternard S/27/2022 8/13/2022 7/13/2022 1300 Rhoda St. Inters Rternard S/27/2022 8/13/2022 7/13/2022 1300 Rhoda St. Inters Rternard S/12	~	207 Hazzard St.	Cyrstal Maria Newton	Overgrown	3/14/2022	Returned	File w/ City Attorney 7/28/2022 (KAT)
Orocos-Ood (Rhoda St.) Catherine Russ Bight (vehicle) 4/6/2022 4/18/2022 4/18/2022 600 Senate St. Myrtis inter Herrin Bight/Unsafe/Overgrown 4/17/2022 1/12/022 1/18/2022 100 Senate St. Frances Ti Hawins Overgrown 4/17/2022 5/31/2022 5/31/2022 124 Hurley St. Frances Ti Hawins Overgrown 5/27/2022 5/31/2022 5/31/2022 1209 Hood St. George Crutchfield & Judy Waters Overgrown 5/27/2022 5/31/2022 5/31/2022 1209 Hood St. George Crutchfield & Judy Waters Overgrown 5/27/2022 7/18/2022 7/18/2022 1209 Hood St. Jonas Williams Overgrown 6/22/2022 7/18/2022 7/18/2022 1209 Hood St. Jonas Williams Overgrown 6/23/2022 7/18/2022 7/18/2022 1209 Hood St. Intendore & Arnie Mae Adams Overgrown 8/12/2022 8/13/2022 8/13/2022 1200 Hood St. Intendore & Arnie Mae Adams Overgrown 8/12/2022 8/13/2022 8/13/2022 1200 Hoot St.	2	710 Washington Ave.	Roy E. Hicks	Blight	3/30/2022	4/2/2022	File w/City Attorney 8/22/2022 (KAT)
600 Senate St.Myrtis Iner HerrinBight/Unsafe/Overgrown4/7/2022Title search513 Williams St.Iouise R. SimmonsUnsafe/Olight/Overgrown4/7/2022Title search724 Hurley St.Frances T. HawkinsUnsafe/Olight/Overgrown5/27/2022Title search1709 Hood St.George Curtchfield & Judy WatersOvergrown/Bilght5/27/2022S/3/20221709 Hood St.Antonio C. WashingtonOvergrown/Bilght5/27/20227/8/20221809 Rhoda St.Elitabeth Jones (tenant)Bilght/Overgrown6/29/20227/8/20221809 Rhoda St.Istabeth Jones (tenant)Bilght/Overgrown8/1/20227/8/20221809 Rhoda St.Istabeth Jones (tenant)Bilght/Overgrown8/1/20227/8/20221809 Rhoda St.Jones WilliamsOvergrown8/1/20227/18/20221800 Rhods St.Inteodore (tenant)Bilght/Overgrown8/1/20227/18/20221800 Rhods St.FD Iones St.Overgrown8/1/20227/18/20227/18/2022181 Metron Ave.Jones St.Overgrown8/1/20229/16/20229/16/20221709 Hood St.FD Iones St.Overgrown9/16/20229/16/20229/16/20221709 Hood St.FD Iones St.Overgrown9/16/20229/16/20229/16/20221709 Hood St.FD Iones St.Overgrown9/16/20229/16/20229/16/20221709 Hood St.FD Iones St.Overgrown9/16/20229/16/20229/16/20221709 Hood St.FD Iones St.Overgr	2	070C02-004 (Rhoda St.)	Catherine Russ	Blight (vehicle)	4/6/2022	4/18/2022	File w/City Attorney 8/22/2022 (KAT)
515 Williams St.Louise R. SimmonsUnsafe/Bilght/Overgrown4/27/2022Title search724 Hurley St.Frances T. HawkinsOvergrown/Bilght4/27/20225/3/20225/3/20221309 Hood St.George Crutchiled & Judy WatersOvergrown/Bilght5/27/20225/3/20225/3/20221709 Hood St.Elitabeth Jornes (tenant)Bilght/Overgrown5/27/20227/8/20227/8/20221209 Hood St.Itabeth Jornes (tenant)Unsafe Structure5/27/20227/8/20227/8/20221209 Hood St.Jones WilliamsOvergrown6/29/20227/18/20227/18/20221209 Blockell St.Jones WilliamsOvergrown8/1/20228/13/20228/13/20221209 Blockwell St.Jones WilliamsOvergrown8/1/20228/13/20228/13/20221208 Glass St.Theodore & Annie Mae AdamsOvergrown8/1/20228/13/20228/13/20221308 Glass St.Theodore & Annie Mae AdamsOvergrown8/1/20228/13/20228/13/20221308 Glass St.Theodore & Annie Mae AdamsOvergrown8/1/20228/13/20228/13/20221308 Glass St.F D Jones St., C/O Fred Jones Jr.Overgrown8/1/20229/16/20229/16/20221/12/20221709 Hood St.F D Jones St., C/O Fred Jones Jr.Overgrown8/1/20229/16/20229/22/20221/12/20221709 Hood St.F D Jones St., C/O Fred Jones Jr.Overgrown9/16/20229/16/20221/12/20221/12/20221709 Hood St.F D Jones St., C/O Fred	~	609 Senate St.	Myrtls Inez Herrin	Blight/Unsafe/Overgrown	4/7/2022	Title search	File w/ City Attorney 7/28/2022 (KAT)
T24 Hurley St. Frances T. Hawkins Overgrown/Blight 4/21/2022 5/3/2022 5/3/2022 1810 Rhoda St. George Crutchfield & Judy Waters Overgrown 5/27/2022 5/3/2022 5/3/2022 1810 Rhoda St. Elitabeht C. Washington Overgrown 5/27/2022 7/8/2022 7/8/2022 1870 Hood St. Elitabeht C. Washington Overgrown 6/2/2022 7/8/2022 7/8/2022 1870 Blackwell St. Jonas Williams Overgrown 8/1/2022 7/18/2022 8/1/3/2022 100 Blackwell St. Inteodore & Annie Mae Adams Overgrown 8/1/2022 8/1/3/2022 8/1/3/2022 100 Blackwell St. Inteodore & Annie Mae Overgrown 8/1/2022 8/1/3/2022 8/1/3/2022 101 Blackwell St. Inteodore & Annie Mae Overgrown 8/1/2022 8/1/3/2022 8/1/3/2022 101 Blackwell St. Inteodore & Annie Mae Overgrown 8/1/2022 8/1/3/2022 9/1/3/2022 102 Blackwell St. FD Jones Sr. Overgrown 8/1/2022 8/1/3/2022 9/1/3/2022 1740 Ods St.	~	515 Williams St.	Louise R. Simmons	Unsafe/Blight/Overgrown	4/27/2022	Title search	File w/ City Attorney 7/28/2022 (KAT)
1810 Rhoda St. George Crutchfield & Judy Waters Overgrown 5/21/2022 Returned 1709 Hood St. Antonio C. Washington Overgrown 5/27/2022 Returned 1709 Hood St. Elitabeh lones (tenant) Bigh/Voergrown 5/27/2022 7/8/2022 1709 Hood St. Intanio St. Insafe Structure 7/12/2022 7/8/2022 170 Blackwell St. Jonas Williams Overgrown 8/1/2022 8/13/2022 308 Glass St. Theodore & Annie Mae Adams Overgrown 8/1/2022 8/13/2022 308 Glass St. Theodore & Annie Mae Overgrown 8/1/2022 8/13/2022 308 Glass St. Theodore & Annie Mae Adams Overgrown 8/1/2022 8/13/2022 308 Glass St. FD Jones Sr., C/o Fred Jones Jr. Overgrown 9/16/2022 9/15/2022 7149 Oak St. FD Jones Sr., C/o Fred Jones Jr. Overgrown 9/16/2022 9/15/2022 7190 Hood St. Gerafdinn Alvarez & Alexa Vergas Bilght 1/9/2023 7/12/2022 701 hurler St. Gerafdinn Black Ray Balley Overgrown 9/16/202	~	724 Hurley St.	Frances T. Hawkins	Overgrown/Blight	4/27/2022	5/3/2022	File w/City Attorney 8/23/2022 (KAT)
I 1709 Hood St. Antonio C. Washington Overgrown/Blight 5/21/2022 Returned 1809 Rhodd St. Elizabeth Jones (tenant) Bilght/Overgrown 6/29/2022 7/8/2022 7/8/2022 1809 Rhodd St. Elizabeth Jones (tenant) Bilght/Overgrown 8/1/2022 7/18/2022 7/18/2022 100 Blackwall St. Jones Williams Overgrown 8/1/2022 8/13/2022 7/18/2022 308 Glass St. Theodore & Annie Mae Adams Overgrown 8/1/2022 8/13/2022 8/13/2022 308 Glass St. Jack C. Rogers Overgrown 8/1/2022 8/13/2022 8/13/2022 308 Glass St. FD Jones Sr., C/o Fred Jones Jr. Overgrown 8/1/2022 9/16/2022 9/16/2022 749 Gak St. FD Jones Sr., C/o Fred Jones Jr. Overgrown 9/16/2022 9/16/2022 9/16/2022 710 Houd St. FD Jones Sr., C/o Fred Jones Jr. Overgrown 9/16/2022 9/16/2022 9/16/2022 710 Houd St. FD Jones Sr., C/o Fred Jones Jr. Overgrown 9/16/2022 9/15/2022 9/16/2022 710 Houd St.	~	1810 Rhoda St.	George Crutchfield & Judy Waters	Overgrown	5/27/2022		File w/City Attorney 8/23/2022 (KAT)
1809 Rhoda St. Elitabeth Jones (tenant) Bilght/Overgrown 6/29/2022 7/8/2022 727 Pittman St. Jose & Bertha Garcia Unsafe Structure 8/1/2022 8/13/2022 713 Pittman St. Jose & Bertha Garcia Unsafe Structure 8/1/2022 8/13/2022 10 Blackwell St. Inendor Backwell St. Deservantilians 8/1/2022 8/13/2022 308 Glass L. Back C Rogers Overgrown 8/1/2022 8/13/2022 10 Morton Ave. Jack C Rogers Overgrown 8/1/2022 9/16/2022 749 Oak St. F D Jones Sr., C/o Fred Jones Jr. Overgrown 9/16/2022 9/22/2022 775 Oak St. F D Jones Sr., C/o Fred Jones Jr. Overgrown 9/16/2022 9/22/2022 7100 Hood St. F D Jones Sr., C/o Fred Jones Jr. Overgrown 9/16/2022 9/22/2022 7100 Hood St. F D Jones Sr., C/o Fred Jones Jr. Overgrown 9/16/2023 9/22/2022 7100 Houd St. F D Jones Sr., C/o Fred Jones Jr. Overgrown 9/16/2023 9/16/2023 7100 Houd St. Gearadian Avarez & Alexa Vergas Blig	~	1709 Hood St.	Antonio C. Washington	Overgrown/Blight	5/27/2022	Returned	File w/ City Attorney 5/23/2023 (KAT)
N2/ Fittman St. Jose & Berna Garcia Unstre structure N11/2022 N14/2022 070 Blackwell St. Jonas Williams Uonser Williams 8/13/2022 8/13/2022 307 Blackwell St. Theoas Williams Jose & Annie Mae Adams Overgrown 8/13/2022 8/13/2022 308 Glas St. Jack C. Rogers Overgrown 8/12/2022 8/13/2022 8/13/2022 749 Gar St. FD Jones Sr., C/o Fred Jones Jr. Overgrown 8/15/2022 9/16/2022 9/16/2022 755 Gak St. FD Jones Sr., C/o Fred Jones Jr. Overgrown 9/16/2022 9/16/2022 9/12/2023 775 Gak St. FD Jones Sr., C/o Fred Jones Jr. Overgrown 9/16/2022 9/16/2022 9/16/2022 775 Gak St. FD Jones Sr., C/o Fred Jones Jr. Overgrown 9/16/2023 9/16/2023 9/16/2023 7100 Hould St. Gearadiant Alvarez & Alexa Vergas Blight 1/19/2023 Returned 304 Archer St. Mayne S. Poller Jr. Overgrown 9/16/2023 S11/2023 S11/2023 313 Archer St. Jarcher St. Jarcher St.	~ ~	1809 Rhoda St.	Elizabeth Jones (tenant)	Blight/Overgrown	6/29/2022	7/8/2022	File w/ City Attorney 5/23/2023 (KAT)
Not Determent Joines Winterna 3000 Glak St. Theore Winterna 3010 Fight Morton Ave. Jack C. Rogers 614 Morton Ave. Jack C. Rogers 004 Morton Ave. P. D Jones Sr., C/o Fred Jones Jr. 1750 Oak St. F. D Jones Sr., C/o Fred Jones Jr. 1750 Oak St. F. D Jones Sr., C/o Fred Jones Jr. 1700 Hood St. Gearaful Averae & Alexa Vergas 1703 Hood St. Gearaful Averae & Alexa Vergas 304 Archer St. Wayne S. Poller Jr. 317 Archer St. Jarny Ponder C/o Carol Johnson 1816 Hunter St. Jarnet Aver. 1816 Hunter St. Jarnet Aver. 1202 Washington Ave. Richard Stevenson C/o Alan Dyal 1202 Washington Ave. Richard Stevenson C/o Alan Dyal	~ ~	/2/ Pittman St.	Jose & Bertha Garcia	Unsate Structure	7707/71//	202/81//	File W/ Cliv, Attorney, 1/13/23 (KAT)
614 Morton Ave. Jack C. Rogers Overgrown 8/25/2022 P VA0803-006 (Oak St.) F D Jones Sr., C/o Fred Jones Jr. Overgrown 9/16/2022 9/22/2022 749 Oak St. F D Jones Sr., C/o Fred Jones Jr. Overgrown 9/16/2022 9/22/2022 755 Oak St. F D Jones Sr., C/o Fred Jones Jr. Overgrown 9/16/2022 9/22/2022 775 Oak St. F D Jones Sr., C/o Fred Jones Jr. Overgrown 9/16/2022 9/22/2022 775 Oak St. F D Jones Sr., C/o Fred Jones Jr. Overgrown 9/16/2023 9/22/2023 7100 Hood St. GearaldInma Hvarez & Alexa Vergas Blight 1/9/2023 Returned 304 Archer St. Wayne S. Poller Jr. Overgrown 4/17/2023 Returned 317 Archer St. Jarcher St. Jarcher St. Jarcher St. 4/17/2023 S/30/2023 1126 Hunter St. Jarcher St. Jarcher St. S/30/2023 S/30/2023 1202 Washington Ave. Richard Stevenson C/o Alan Dyal Overgrown S/10/2023 S/30/2023	• ~	308 Glace St	Theodore & Annie Mae Adams	Overgrown	8/1/2022		File with City Attorney 1/27/23 (KAT)
WA0803-006 (Dak St.) F D Jones Sr., C/o Fred Jones Jr. Overgrown 9/16/2022 9/22/2022 749 Oak St. F D Jones Sr., C/o Fred Jones Jr. Overgrown 9/16/2022 9/22/2022 755 Oak St. F D Jones Sr., C/o Fred Jones Jr. Overgrown 9/16/2022 9/22/2022 755 Oak St. F D Jones Sr., C/o Fred Jones Jr. Overgrown 9/16/2022 9/22/2022 700 Houd St. Geraldinn Alvarez & Alexa Vergas Blight 1/9/2023 8/22/2023 701 Hurley St. Gabriel Smith & Mary Bailey Blight 2/24/2023 Returned 304 Archer St. Wayne S. Poller Jr. Overgrown 4/17/2023 Returned 317 Archer St. Jimmy Ponder C/o Carol Johnson Overgrown 4/17/2023 S/115/2023 1316 Hunter St. Jerry E. Dyal Overgrown 5/10/2023 S/115/2023 1202 Washington Ave. Richard Stevenson C/o Alan Dyal Overgrown/Blight 5/10/2023 5/30/2023	-	614 Morton Ave.	Jack C. Rogers	Overgrown	8/25/2022		File w/ City Attorney 5/23/2023 (KAT)
749 Oak St. F D Jones Sr., C/o Fred Jones Jr. Overgrown 9/16/2022 9/22/2022 755 Oak St. F D Jones Sr., C/o Fred Jones Jr. Overgrown 9/16/2022 9/22/2022 755 Oak St. F D Jones Sr., C/o Fred Jones Jr. Overgrown 9/16/2022 9/22/2022 1709 Hood St. Geraldinn Alvarez & Alexa Vergas Blight 1/9/2023 P/22/2023 701 Hurley St. Gabriel Smith & Mary Bailey Blight 2/24/2023 Returned 304 Archer St. Wayne S. Poller Jr. Overgrown 4/17/2023 Returned 317 Archer St. Jimmy Ponder C/o Carol Johnson Overgrown 4/17/2023 Sfutned 1316 Hunter St. Jerry E. Dyal Overgrown 5/10/2023 Sfutned 1202 Washington Ave. Richard Stevenson C/o Alan Dyal Overgrown/Blight 5/10/2023 5/30/2023	7	WA0803-006 (Oak St.)	F D Jones Sr., C/o Fred Jones Jr.	Overgrown	9/16/2022		File with City Attorney 1/27/23 (KAT)
755 Oak St. F D Jones Sr., C/o Fred Jones Jr. Overgrown 9/16/2022 P 1709 Hood St. Geraldinn Alvarez & Alexa Vergas Blight 1/9/2023 P 701 Hurley St. Gabriel Smith & Mary Bailey Blight 2/24/2023 Returned 304 Archer St. Wayne S. Poller Jr. Overgrown 0/11/2023 Returned 317 Archer St. Jimmy Ponder C/o Carol Johnson Overgrown 4/17/2023 Returned 1316 Hunter St. Jerry E. Dyal Blight 5/4/2023 S/15/2023 1202 Washington Ave. Richard Stevenson C/o Alan Dyal Overgrown/Blight 5/10/2023 5/30/2023	~	749 Oak St.	F D Jones Sr., C/o Fred Jones Jr.	Overgrown	9/16/2022	9/22/2022	File with City Attorney 1/27/23 (KAT)
1709 Hood St. Geraldinn Alvarez & Alexa Vergas Blight 1/9/2023 Poil 701 Hurley St. Gabriel Smith & Mary Bailey Blight 2/24/2023 Returned 304 Archer St. Wayne S. Poller Jr. Overgrown 0vergrown 4/17/2023 Returned 317 Archer St. Jimmy Ponder C/o Carol Johnson Overgrown 4/17/2023 Returned 1316 Hunter St. Jerry E. Dyal Blight 5/4/2023 S/15/2023 1202 Washington Ave. Richard Stevenson C/o Alan Dyal Overgrown/Blight 5/10/2023 5/30/2023	2	755 Oak St.	F D Jones Sr., C/o Fred Jones Jr.	Overgrown	9/16/2022		File with City Attorney 1/27/23 (KAT)
701 Hurley St. Gabriel Smith & Mary Bailey Blight 2/24/2023 Returned 304 Archer St. Wayne S. Poller Jr. Overgrown 4/17/2023 Returned 317 Archer St. Jimmy Ponder C/o Carol Johnson Overgrown 4/17/2023 Returned 11816 Hunter St. Jerry E. Dyal Blight 5/4/2023 5/15/2023 1202 Washington Ave. Richard Stevenson C/o Alan Dyal Overgrown/Blight 5/10/2023 5/30/2023	2	1709 Hood St.	Geraldinn Alvarez & Alexa Vergas	Blight	1/9/2023		File w/ City Attorney 5/23/2023 (KAT)
304 Archer St. Wayne S. Poller Jr. Overgrown 4/17/2023 Returned 317 Archer St. Jimmy Ponder C/o Carol Johnson Overgrown 4/17/2023 Returned 11816 Hunter St. Jerry E. Dyal Bilght 5/4/2023 5/15/2023 1202 Washington Ave. Richard Stevenson C/o Alan Dyal Overgrown/Bilght 5/10/2023 5/30/2023	7	701 Hurley St.	Gabriel Smith & Mary Balley	Blight	2/24/2023		File w/ City Attorney 5/23/2023 (KAT)
317 Archer St. Jimmy Ponder C/o Carol Johnson Overgrown 4/17/2023 Returned 1816 Hunter St. Jerry E. Dyal Blight 5/4/2023 5/15/2023 1202 Washington Ave. Richard Stevenson C/o Alan Dyal Overgrown/Blight 5/10/2023 5/30/2023	~	304 Archer St.	Wayne S. Poller Jr.	Overgrown	4/17/2023	Returned	File w/City Attorney 10/17/2023 (KAT)
181.6 Hunter St. Jerry E. Dyal Blight 5/4/2023 5/12/2023 1202 Washington Ave. Richard Stevenson C/o Alan Dyal Overgrown/Blight 5/10/2023 5/30/2023	~	317 Archer St.	Jimmy Ponder C/o Carol Johnson	Overgrown	4/17/2023	Returned	File w/City Attorney 10/17/2023 (KAT)
1202 Washington Ave. Hichard Stevenson C/o Alan Dyal Overgrown/Bilight 5/10/2023 5/30/2023	~	1816 Hunter St.	Jerry E. Dyal	Blight	5/4/2023	5/15/2023	File w/City Attorney 2/6/2024 (KAT)
	~	1202 Washington Ave.	Richard Stevenson C/o Alan Dyal	Overgrown/Blight	5/10/2023	5/30/2023	File w/City Attorney 8/8/2023 (KAT)

Onderion Structures Statute Statute Statute Statute Statute 1960 Medicion St. Statute Statute Statute Statute Statute Statute 1960 Medicion St. Statute Sta	2	302 Washington Ave.	Kimberly Ann Miravette	Overgrown/Blight	5/10/2023		File w/City Attorney 8/8/2023 (KAT)
Instruction Instruction <thinstruction< th=""> <thinstruction< th=""></thinstruction<></thinstruction<>	2	0 Madison St WA0503-096	Sheila Hilliard	Blight/ overgrown	5/18/2023	6/5/2023	File w/ City Attoryney (SS)
1969 Medition St. State Hilleric Bight/ Voregrown 5/31/203 6/5/2033 1359 Montles. Name Hat ure While Overgrown/Bight/Unside 5/31/203 6/5/2033 1359 Montles. Name Hat ure While Overgrown/Bight/Unside 5/31/2033 8/21/2033 8/21/2033 1359 Montles. Mann Hat Lenn Concert Unside Structure 5/31/2033 8/21/2033 8/21/2033 137 Watter St. Mann Lenn Concert Unside Structure 1/01/2023 8/21/2033 8/21/2033 137 Watter St. Innet Lenn Concert Unside Structure 1/01/2023 8/21/2033 8/21/2033 137 Watter St. Dem Wann Lenn Concert Unside Structure 1/01/2023 8/21/2033 8/21/2033 137 Watter St. Dem Kann Lenn Concert Unside Structure 1/01/2023 8/21/2033 8/21/2033 132 Andre Structure Distructure Distructure 1/01/2023 9/2/2024 9/2/2024 132 Andre Structure Distructure Distructure 1/12/2023 9/2/2024 9/2/2024 132 Mutter St. Dem Kenn Linne <td< td=""><td>~</td><td>0 Madison St WA0503-095</td><td>Sheila Hilliard</td><td>Blight/ overgrown</td><td>5/18/2023</td><td>6/5/2023</td><td>File w/ City Attoryney (SS)</td></td<>	~	0 Madison St WA0503-095	Sheila Hilliard	Blight/ overgrown	5/18/2023	6/5/2023	File w/ City Attoryney (SS)
45 Thomas St. Anne Mate Lee White Overgrown/Bight/Unacide 5/31/2033 Returned 205 Arberts Returned 5/31/2033 Returned 5/31/2033 Returned 205 Arberts Bern Thiman Dirent St. Unsafe Structure 5/31/2033 8/32/2003 205 Arberts Bern Tells Bern Tables Unsafe Structure 5/31/2033 8/32/2003 217 Hunters Bern Tells Bern Tells Bern Tells 8/31/2033 8/32/2003 217 Hunters Bern Tells Bern Tells Bern Tells 8/32/2003 8/32/2003 217 Hunters Bern Tells Bern Tells Bern Tells 8/32/2003 8/32/2003 217 Hunters Deregrown Table Unsafe Structure 3/4/2004 8/32/2003 217 Hunters Deregrown Table Unsafe Structure 3/4/2004 9/4/2004 217 Hunters Eerror Unsafe Structure 3/4/2004 9/4/2004 217 Hunters Eerror Unsafe Structure 3/4/2004 9/4/2004 218 Arberts Eerror Unsafe Structu	2	1609 Madison St	Sheila Hilliard	Blight/ overgrown	5/18/2023	6/5/2023	File w/ City Attoryney (SS)
1609 Hood St. Nerver Tri Thanh Thao Overgrown 6/17003 Returned 213 Aufryd St. Returned Unsafe Structure 6/17003 8/22/2033 8/22/2033 213 Aufryd St. Returned Unsafe Structure 8/17/2033 8/22/2033 8/22/2033 212 Arrold St. Returned Unsafe Structure 12/12/2033 8/22/2033 8/22/2033 212 Arrold St. Returned Unsafe Structure 12/12/2033 8/22/2033 8/22/2033 212 Arrold St. Returned Unsafe Structure 12/12/2033 8/22/2033 8/22/2033 212 Arrold St. Returned Unsafe Structure 12/12/2033 8/22/2033 8/22/2033 212 Arrold St. Returned Unsafe Structure 12/12/2033 12/12/2033 12/12/2033 212 Arrold St. Returned Unsafe Structure 12/12/2033 12/12/2033 12/12/2033 212 Arrold St. Returned Unsafe Structure 12/12/2033 12/12/2033 12/12/2033 212 Arrold St. Returned Unsafe Structure 12/12/2033 <	2	415 Thomas St.	Annie Mae Lee White	Overgrown/Blight/Unsafe	5/31/2023		Filed with City Attorney 9/6/2023 (KAT); UNSAFE STRUCTURE RECORD
1309 FORD %L Registering Normality	•				c 1-1 (2000	-	
203 203 203 203 203 203 203 121 Willer St. Rette finder Unsafe/Bilder 8/17/2023 8/72/2023 8/72/2023 122 Molter St. Annie Laura Cooper Unsafe/Bilder 1/21/2/2023 8/72/2023 8/72/2023 127 Molter St. Annie Laura Cooper Unsafe/Bilder 1/21/2/2023 8/72/2023 8/72/2023 127 Molter St. Bounde St. Down St. 1/21/2/2023 8/72/2023 8/72/2023 123 Annie Laura Cooper Unsafe/Bilder 1/21/2/2023 8/72/2023 8/72/2023 123 Annie Laura Cooper Unsafe/Bilder Unsafe/Bilder 1/21/2/2023 8/72/2023 123 Annie Annie St. Downes St. Downes St. Unsafe/Bilder 1/21/2/2023 8/72/2024 1235 Advector Unsafe/Bilder Unsafe/Bilder 1/21/2/2023 8/72/2024 1235 Bilder Unsafe/Bilder Unsafe/Bilder 1/21/2/2023 8/72/2024 1235 Bilder	~	1609 Hood St.	Nguyen Ini Ihanh Ihao	Uvergrown	6///2023	Keturned	File w/City Attorney 10/1// 2023 (KAI)
Bit Member St. Time Name Time Name Science Science <thscience< th=""> 10201 <td< td=""><td>~</td><td>209 Archer St.</td><td>Katie Marshall</td><td>Unsafe Structure</td><td>6/21/2023</td><td></td><td>Hile w/City Attorney 8/8/ 2025 (KAT)</td></td<></thscience<>	~	209 Archer St.	Katie Marshall	Unsafe Structure	6/21/2023		Hile w/City Attorney 8/8/ 2025 (KAT)
121 2011/2003 3/3/2000 917 Franci Matter Str. Marter Str.	~	813 Hurley St.	Jerry E. Dyal	Unsafe/Blight	8/17/2023	8/22/2023	File w/City Attorney 2/6/2024 (KAT)
901 TZB. Armonal SI. Implies Structure 12/13/2023 3/23/2020 911 Folds SI. Enry Meor Desit Dergeown/Bight 3/23/2021 3/23/2021 912 Folds SI. Sound Kenon Fist Dergeown/Bight 5/2021 3/23/2021 912 Folds SI. Sound & Obeonh Green Dergeown/Bight 5/2021 3/23/2021 912 Folds SI. Sound & Obeonh Green Unsafe Structure 3/4/2024 5/2/2023 913 Folds SI. Forty Bight Unsafe Structure 3/4/2024 5/1/2024 913 Forty Bight Unsafe Structure 3/4/2024 5/1/2024 5/1/2024 913 Forty Bight Unsafe Structure 3/4/2024 5/1/2024 5/1/2024 913 Folds Unsafe Structure 3/4/2024 5/1/2024 5/1/2024 913 Folds Unsafe Structure 3/4/2024 5/1/2024 5/1/2024 914 Extended Unsafe Structure 3/4/2024 5/1/2024 5/1/2024 913 Extended	~	127 Walters St.	Annie Laura Cooper	Unsafe Structure	10/11/2023		File w/City Attorney 2/6/2024 (KAI)
901 Thomas St Hurry Newton Est Big/Min 373/2001 903 Thomas St Hurry Newton Est David Scorgia Housing 55/2001 915 Thomas St David Scorgia Housing David Scorgia Housing 55/2001 915 Thomas St Tori M. Blouch Unsafe Structure 3/4/2003 55/2003 711 Willemes St. Tori M. Blouch Unsafe Structure 3/4/2004 55/2003 915 Thomas St. Ferry Bellinny St. Unsafe Structure 3/4/2004 5/2/2003 915 Alter St. Ferry Bellinny St. Unsafe Structure 3/4/2004 5/2/2003 912 Alter St. Ferry Bellinny St. Unsafe Structure 3/4/2004 9/1/1/2013 912 Alter St. Ferry Bellinny St. Unsafe Structure 3/4/2004 9/1/1/2013 912 Alter St. Ferry Bellinne Structure 1/4/2004 1/1/1/2013 1/1/1/2013 912 Alter St. Ferry Bellinne Structure 1/4/2004 1/1/1/2013 1/1/1/2013 912 Alter St. Ferry Bellinne Structure 1/4/2004 1/1/1/2013 1/1/1/2013 912 Alter St. Ferr	7	725 Arnold McKinney Dr.	Mary Lee Taylor	Unsafe Structure	12/15/2023		File w/City Attorney 2/6/2024 (KAT)
B17 Folds Deregrown/Bight In/12/2023 In/	~	901 Thomas St	Harry Newton Est	Blight		3/23/2020	9/29/2021 (MM)
Of Pendlegast is Solversity S	~	817 Folks St		Overgrown/Blight		10/12/2017	
130 System System <thsystem< th=""> <thsystem< th=""></thsystem<></thsystem<>	2	405 Pendergast st	Southwest Georgia Housing			5/5/2021	Filed with City Attorney 6/10/2021 (MC)
B11 Mulliams St. Tot Mulliams St. Author Mulliam St. Author Mulliam St. Author Mulliam	2	409 Pendergast st	David & Deborah Green			5/5/2021	Filed with City Attorney 6/10/2021 (MC)
Bit Howe St. Ruth Jones Unsale Structure 11/11/2023 12/4/2023 85 OAKS Perry Relianty Hours Confine Robertson Unsale Structure 1/10/2024 5/12/2024 325 Archer St. Perry Relianty Hours Confine Robertson Unsale Structure 2/29/2024 6/11/2024 320 Archer St. Ferry Relianty Hours St. Unsale Structure 2/29/2024 6/11/2024 320 Archer St. Johnnie M, Fluker Unsale Structure 2/29/2024 6/11/2024 201 Matters St. Johnnie M, Fluker Unsale Structure 3/4/2024 3/13/2024 201 Matters St. Johnnie M, Fluker Unsale Structure 3/4/2024 3/13/2024 201 Matter St. Watters St. Johnnie M, Fluker Unsale Structure 3/12/2024 201 Matter St. Watters St. Unsale Structure 3/12/2024 3/12/2024 201 Matter St. Watters St. Unsale Structure 3/12/2024 3/12/2024 201 Matter St. Watters Structure 3/12/2024 3/12/2024 3/12/2024 201 Matter St. Structure	2	711 Williams St.	Tani M. Blount	Unsafe Structure	3/4/2024	Returned	File w/City Attorney 9/10/2024; CUB recorded 09.18.2024 (AL)
Best Oak St. Gewine & Caroline Robertson Unsale Structure 4/16/2024 Returned 202 Structist Immy L Hitter Unsale Structure 5/20/2024 Returned 202 Structist Evo Loner Sr. F. D. Joner Sr. Structure 5/20/2024 Returned 749 Oak St. F. D. Joner Sr. Decree King, Ruby & Ora Comawoy Unsale Structure 5/20/2024 S/21/2024 749 Oak St. Evo Loner Sr. Decree King, Ruby & Ora Comawoy Unsale Structure 3/1/2024 5/21/2024 1203 Assembly St. Greepe King, Ruby & Ora Comawoy Unsale Structure 3/1/2024 3/1/2024 3/1/2024 1203 Assembly St. Greepe King, Ruby & Ora Comawoy Unsale Structure 3/1/2024 3/1/2024 3/1/2024 1501 Mostered St. Unsale Structure J/1/2017 J/1/2017 J/1/2017 1514 Modison St. Structure J/1/2024 3/1/2024 3/1/2024 3/1/2024 1514 Modison St. Aleme Chanery Unsale Structure J/1/2021 J/1/2017 J/1/2017 1514 Modison St Structure J/1/2024 <td>2</td> <td>617 Howe St.</td> <td>Rutha Jones</td> <td>Unsafe Structure</td> <td>11/21/2023</td> <td>12/4/2023</td> <td>File w/City Attorney 9/10/2024; CUB recorded 09.18.2024 (AL)</td>	2	617 Howe St.	Rutha Jones	Unsafe Structure	11/21/2023	12/4/2023	File w/City Attorney 9/10/2024; CUB recorded 09.18.2024 (AL)
325 Archer St. Perry Bellanw Sr. Unsafe Structure 2/29/2024 Returned 1002 Lee Ave. Jimm L Hott Unsafe Structure 5/70/2024 6/71/2024 6/71/2024 102 Lee Ave. Jimm L Hott Unsafe Structure 5/70/7024 6/71/2024 6/71/2024 102 Lee Ave. Jumm St. George King, Ruly & Ora Conaway Unsafe Structure 5/70/7024 6/1/2024 201 Walters St. Elecorge King, Ruly & Ora Conaway Unsafe Structure 3/4/2024 5/13/2024 201 Walters St. Elecorge King, Ruly & Ora Conaway Unsafe Structure 3/4/2024 5/13/2024 201 Walters St. Elecorge King, Leuken Unsafe Structure 3/4/2024 3/13/2024 201 Walters St. Elecorde King, Leuken Unsafe Structure 3/4/2024 3/13/2024 201 Walters St. Elecorde King, Marken Unsafe Structure 3/4/2024 3/13/2024 201 Monters St. Algenor St. Elecorde King, Marken 2/2/2020 2/13/2020 201 Monters St. Algenor St. Insafe Structure 2/2/2/2020 2/13/2020	2	645 Oak St.	Gervin & Caroline Robertson	Unsafe Structure	4/10/2024		File w/City Attorney 9/10/2024; CUB recorded 09.18.2024 (AL)
1002 Lee Ave Ilimmy L. Hintt. Unsafe Structure 4/16/2024 Returned 789 Oak Xt. F. D. Jonnes St. F. D. Jonnes St. 5/29/2024 5/7/2024 5/7/2024 5/7/2024 93 Danei St. George King, Ruby & Ora Conaway Overgrown/Unsafe Structure 5/7/2024 5/7/2024 5/7/2024 93 Assembly St. George King, Ruby & Ora Conaway Unsafe Structure 3/4/2024 3/12/2024 130 Assembly St. George Vinder Unsafe Structure 3/4/2024 3/12/2024 1310 Rousevell St. Ellas Galvin Unsafe Structure 3/4/2024 3/12/2024 1516 Huddion St. Sara Nicole Hutchinson Unsafe Structure 3/4/2024 3/12/2020 1510 Rousevell St. Allapcros J & Vanessa James Overgrown 7/12/2017 7/17/2017 1204 Gion St. Enserb Jonne St. Overgrown/Unsafe Structure 3/3/2020 7/17/2017 1204 Gion St. Enserb Jonne St. Overgrown 1/3/2020 7/17/2017 1204 Gion St. Enserb Jonne St. Overgrown/Bilght 7/17/2017 7/17/2017 1	2	325 Archer St.	Perry Bellamy Sr.	Unsafe Structure	2/29/2024	Returned	File w/City Attorney 9/10/2024; CUB recorded 09.18.2024 (AL)
749 Oak St. F. D. Lones St. Unsafe Structure 5/20/2024 5/32/2024 992 Brunel St. George King, Ruby & Ora Conaway Overgrown/Unsafe Structure 6/7/2024 6/7/2024 6/7/2024 201 Walter St. Dehnie M. Filker Unsafe Structure 3/4/2024 3/12/2024 201 Walter St. Eles Gehn Unsafe Structure 3/4/2024 3/12/2024 203 Meines St. Eles Gehn Unsafe Structure 3/4/2024 3/12/2024 204 Malicon St. Eles Gehn Unsafe Structure 3/4/2024 3/12/2024 204 Malicon St. Balter Geneergo Unsafe Structure 3/4/2024 3/12/2024 205 Gelis St. Eles Gehn Unsafe Structure 3/4/2024 3/12/2024 204 Graveel Rance Overgrown 7/13/2017 7/17/2017 7/17/2017 205 Gelis St. Eles Gehnelop Unsafe Structure 3/2/2020 3/2/2020 205 Gelis St. Isternade Structure 0/2/2020 3/2/2021 Returned 206 Gis St. Isternade Structure 0/2/20200 3/2/2021 Returned	7	1022 Lee Ave.	Jimmy L. Hiott	Unsafe/Blight/Overgrown	4/16/2024	Returned	File w/City Attorney 9/10/2024; CUB recorded 09.18.2024 (AL)
920 Brunel St. George King, Ruby & Cia Conaway Overgrown/Unsafe Structure 6/17/20.4 6/17/20.4 201 Walters St. Johnnie M, Huker Unsafe Structure 3/4/2024 3/4/2024 3/13/2024 201 Walters St. Johnnie M, Huker Unsafe Structure 3/4/2024 3/12/2024 3/12/2024 1203 Assembly St. Bies Gelwich Unsafe Structure 3/4/2024 3/12/2024 3/12/2024 150 Rousevelt St Meine Chancey Overgrown/Bilght 7/11/2017 7/17/2017 7/17/2017 1510 Rousevelt St Allene Chancey Overgrown/Bilght 7/17/2017 7/17/2017 1510 Rousevelt St Allene Chancey Overgrown/Bilght 7/17/2017 7/17/2017 1510 Rousevelt St Allene Chancey Overgrown/Bilght 7/17/2017 7/17/2017 1510 Rousevelt St Johnnes Asses James Overgrown 7/17/2017 7/17/2017 1510 Rousevelt St Johnnes Asses James Overgrown 7/17/2017 7/17/2017 1510 Rousevelt St Johnnes Asses James Overgrown 7/17/2021 7/17/2021 7/17/2021<	2	749 Oak St.	F. D. Jones Sr.	Unsafe Structure	5/20/2024	5/29/2024	File w/City Attorney 9/10/2024; CUB recorded 09.18.2024 (AL)
201 Walters St. Domme M. Fluker Unsafe Structure 3/4/2024 3/12/2024 1303 Assembly St. Gregory Clark Unsafe Structure 3/4/2024 3/12/2024 706 Hick St. Ellas Gahin Unsafe Structure 3/4/2024 3/12/2024 1310 Assembly St. Gregory Clark Unsafe Structure 3/4/2024 3/12/2024 1310 Rousevell St. Ellare Gahin Unsafe Structure 3/4/2024 3/12/2024 1510 Rousevell St. Allenen Chanson Unsafe Structure 0/11/1/2013 7/17/2017 1510 Rousevell St. Allenen Chanson Unsafe Structure / Overgrown 0/12/2020 0/17/2017 1510 Falk St Inter Shadodr Saldana Overgrown 0/12/2020 1/17/2017 1510 Falk St Inter Shadodr Saldana Overgrown 1/17/2012 1/17/2012 1206 Llar St Inter Shadodr Saldana Overgrown 0/12/2020 1/17/2012 1206 Llar St Inter Shadodr Saldana Overgrown 0/12/2020 1/17/2012 1206 Llar St Inter Shadodr Saldana Overgrown 1/17/2012 1/17/	2	992 Brunel St.	George King, Ruby & Ora Conaway	Overgrown/Unsafe Structure	6/7/2024	6/17/2024	File w/City Attorney 9/10/2024; CUB recorded 09.18.2024 (AL)
201 Walters St. Dommle M. Fluker Unsafe Structure 3/4/2024 3/3/2024 201 Walters St. Greeny Glark Unsafe Structure 3/4/2024 3/3/2024 206 Hick St. Elea of Mach Unsafe Structure 3/4/2024 3/12/2024 1516 Elizabeth St. Waycross Area Redevelop Unsafe Structure 3/4/2024 3/12/2024 1516 Elizabeth St. Behaver Ave. Oboro036 Alphoros Lancey 0 3/4/2024 3/12/2020 1516 Haddions Sara Nicel Ancey Overgrown/glight 7/9/2020 3/12/2020 3/12/2020 1516 Addions Alphoros & Vanessa James Overgrown 0/16/16 9/28/2020 3/12/2020 1204 Carswell Ave. Apphoros & Vanessa James Overgrown 1/9/2020 3/12/2020 1204 Carswell Ave. Apphoros & Vanessa James Overgrown 1/9/2020 3/12/2020 1204 Carswell Ave. Apphoros & Vanessa James Overgrown 1/9/2020 1/12/2021 1204 Carswell Ave. Apphoros & Vanessa James Overgrown 1/12/10/17 1/12/2021 1/12/2021 <tr< td=""><td></td><td></td><td></td><td></td><td></td><td></td><td></td></tr<>							
1030 Assembly St. Gregory Clark Unsafe Structure 1/4/2024 1/20/2024 1050 Assembly St. Waycross Area Redevelop Unsafe Structure 3/12/7024 3/12/7024 156 Hiabeth St. Waycross Area Redevelop Overgrown/Blight 7/11/2017 7/11/2017 151 Moosserelt St. Waycross Area Redevelop Overgrown/Blight 7/11/2017 7/11/2017 151 Modison st Sara Nicole Hutchinson Unsafe Structure 0/11/2013 7/11/2017 151 Modison st Sara Nicole Hutchinson Unsafe Structure 0/11/20120 3/11/2020 151 Modison st Sara Nicole Hutchinson Unsafe Structure 0/11/20120 3/11/2020 151 Delus st Ioseph Jordan Overgrown/Blight/Overgrown 9/21/2020 7/11/2017 52 Eads St Ioseph Jordan Overgrown 2/21/2021 Returned 52 Eads St Ioseph Jordan Unsafe 1/11/20120 7/11/2012 53 Eads St Ioseph Jordan Overgrown 2/21/2021 1/21/2021 53 Eads St Ioseph Jordan Unsafe 2/21/2021 2/	2	201 Walters St.	Johnnie M. Fluker	Unsafe Structure	3/4/2024	3/18/2024	File w/City Attorney 9/10/2024; CUB recorded 09.18.2024 (AL)
706 Hicke St. Ellas Gahin Unsale Structure 3/4/2024 3/12/2024 516 Ellaseht St. Allene Corres Area Redevelop Unsale Structure 1/11/2013 1/11/2013 1/11/2013 1514 Madison st Sara Nicole Hutchinson Unsale Structure / Overgrown 1/9/2020 1/11/2013 1/11/2013 1514 Madison st Sara Nicole Hutchinson Unsale Structure / Overgrown 1/9/2020 1/11/2013 1/11/2013 1516 Modison st Sara Nicole Hutchinson Unsale Structure / Overgrown 9/21/2020 1/11/2013 1/11/2013 1204 Carswell Ave. Alphorno & Vanessa James Overgrown 0/0 9/21/2020 1/11/2013 1/11/2013 1206 Cals st Elnar Stordor Saldana Overgrown 0/0 9/21/2021 Returned 505 talar St. Charles & Amy Rowland Unsale 1/11/2013 1/11/2013 1/11/2013 506 talar St. Charles & Amy Rowland Structure/Blight/Overgrown 2/22/2021 Returned 1208 talar St. Charles & Amy Rowland Unsale 1/12/2021 7/12/2021 505 talar St.	~	1203 Assembly St.	Gregory Clark	Unsafe Structure	1/4/2024	1/20/2024	File w/Clty Attorney 10/17/2024 (KAT)
S16 Elitabeth St. Waycross Area Redevelop 1/11/2013 1/11/2017 1/11/2017 1510 Rocevelt St Allene Chancey Vanessa James Overgrown 1/11/2017 1/11/2017 1/11/2017 1510 Rocevelt St Allene Chancey Unserversity Alphonso 1.8 Vanessa James Overgrown 1/11/2017 1/11/2017 1/11/2017 150 Felks St Einar Salvador Saldana Overgrown Unserversity 9/28/2020 1/11/2017 1/11/2017 1204 Gravell Avec. Einar Salvador Saldana Overgrown Unserversity 9/28/2020 1/11/2017 1204 Gravell Avec. Einar Salvador Saldana Overgrown 0/10/2020 1/11/2017 1/11/2017 505 Felks St Loseph Jordan Structure/Bight/Overgrown 1/11/2012 Returned 506 Izlar St Doseph Jordan Structure/Bight/Overgrown 1/11/2012 Returned 1208 Mary St Shirley Benson Overgrown 1/11/2021 Returned 1208 Izlar St Sole Izlar St Dovergrown 1/11/2021 Returned 1208 Izlar St Sole Izlar St<	7	706 Hicks St.	Elias Galvin	Unsafe Structure	3/4/2024	3/12/2024	File w/City Attorney 10/17/2024
1510 Roosevelt St Allene Chancey Overgrown/Bilght 7/17/2017 7/17/2017 7/17/2017 1614 Maclison st Sara Nicole Hutchinson Unsafe Structure / Overgrown 7/9/2020 7/17/2017 7/17/2017 1614 Maclison st Sara Nicole Hutchinson Unsafe Structure / Overgrown 8/27/2020 7/17/2017 1614 Maclison st Sara Nicole Hutchinson Uvergrown 9/2/3/2020 7/17/2017 7/17/2017 1615 St Einar Splandev Saldana Overgrown 2/22/2021 Returned 1510 Folk St Iosenbl Jordan Overgrown 2/22/2021 Returned 506 Izlar St Iosenbl Jordan Overgrown 2/22/2021 Returned 506 Izlar St Iosenbl Jordan Overgrown 2/22/2021 Returned 508 Izlar St Iosenbl Jordan Structure/Bilght/Overgrown 3/72/2021 Returned 508 Izlar St Charles & Amy Rowland Structure/Bilght/Overgrown 3/72/2021 Returned 508 Izlar St Shirley Benson Overgrown/Bilght 7/72/2021 7/2/2021 7/2/2021 1001	m	516 Elizabeth St.	Waycross Area Redevelop		1/11/2013		File is with City Attorney
161 Madison st Sara Nicole Hutchinson Unsafe Structure / Overgrown 7/9/2020 1204 Garswell Ave. Aphonso & Vanessa James Overgrown 9/28/2020 1204 Garswell Ave. Aphonso & Vanessa James Overgrown 9/28/2020 510 Folks St Iam Salvador Saldana Overgrown 9/28/2020 623 Eads St Ioseph Jordan Overgrown 8/27/2020 624 Eads Structure/Bight/Overgrown 8/27/2021 Returned 506 Italer St Charles & Amy Rowland Structure/Bight/Overgrown 5/3/2021 Returned 1208 Mary St Shirley Benson Overgrown/Bight 7/2/2021 Returned 1202 Itale Mark Structure/Bight/Overgrown 5/3/2021 Returned 1203 Itale Mark Rutus Firth Overgrown/Bight 7/2/2021	-	1510 Roosevelt St	Ailene Chancey	Overgrown/Blight	7/17/2017	7/17/2017	7/28/2017
Delaware Ave: 0700-003E Alphonso J & Vanessa James Overgrown 8/27/2020 Alphonso 1204 Garswell Ave. Alphonso & Vanessa James Overgrown 9/28/2020 P/28/2020 510 Folks St Einar Salvador Saldana Overgrown 10/10/2020 P/28/2020 510 Folks St Einar Salvador Saldana Overgrown 10/10/2020 P/28/2020 506 Izlar St Joseph Jordan Unsafe 4/3/2021 Returned 506 Izlar St Charles & Amy Rowland Unsafe 4/3/2021 Returned 1208 Mary St Shirley Benson Overgrown/Unsafe 5/3/2021 Returned 1208 Mary St Rufus P Thirft Overgrown/Unsafe 5/3/2021 Returned 1208 Mary St Rufus P Thirft Overgrown/Unsafe 5/3/2021 Returned 1208 Mary St Rufus P Thirft Overgrown/Unsafe 5/3/2021 Returned 1208 Mary St Rufus P Thirft Overgrown/Unsafe 7/8/2021 7/2/2021 7/2/2021 1208 Mary St Rufus P Thirft Overgrown/Unsafe 7/8/2021 Returned	m	1614 Madison st	Sara Nicole Hutchinson	Unsafe Structure / Overgrown	7/9/2020		File is with City Attorney(MC) 11/14/2011, 07/09/2020 and 11/04/2020
I 204 Garswell Ave. Alphono & Vanessa James Overgrown/Bilght 9/28/2020 510 Folks St Einar Salvador Saldana Overgrown 10/10/2020 Returned 506 Izlar St Joseph Jordan Overgrown 2/22/2021 Returned 506 Izlar St Joseph Jordan Overgrown 3/3/2021 Returned 506 Izlar St Charles & Amy Rowland Unsafe 4/3/2021 Returned 506 Izlar St Charles & Amy Rowland Unsafe 5/3/2021 Returned 508 Izlar St Charles & Amy Rowland Unsafe 5/3/2021 Returned 1208 Mary St Shirley Benson Overgrown/Bilght 5/3/2021 Returned 801 Johanna St Rutus F Thirt Overgrown/Bilght 7/2/2021 7/2/3/2011 801 Johanna St Rutus F Thirt Overgrown/Bilght 7/2/2021 7/2/3/2011 801 Johanna St Rutus F Thirt Overgrown/Bilght 7/2/2021 7/2/3/2011 81 Bell Thomas Unselee Overgrown/Bilght 7/2/2021 8/16/2021 81 Bellennote Ave Oregrown/	٣	Delaware Ave: 0700-003F	Alnhonso I & Vanessa James	Overgrown	8/27/2020		Sent Letter (MC) File with Attorney 11/11/21
S10 Folks St. Einar Salvador Saldana Overgrown 10/10/2020 Returned 623 Eads St. Joseph Jordan Overgrown 2/22/2021 Returned 506 Izlar St. Joseph Jordan Overgrown 2/22/2021 Returned 506 Izlar St. Charles & Amy Rowland Unsafe 5/3/2021 Returned 506 Izlar St. Shirley Benson Overgrown/Unsafe 5/3/2021 Returned 801 Johanna St. Rufus P Thirft Overgrown/Blight 7/8/2021 Returned 801 Johanna St. Rufus P Thirft Overgrown/Blight 7/8/2021 Returned 801 Johanna St. Rufus P Thirft Overgrown/Blight 7/8/2021 Returned 801 Johanna St. Rufus P Thirft Overgrown/Blight 7/8/2021 Returned 801 Johanna St. Rufus P Thirft Overgrown/Blight 7/8/2021 Returned 801 Johanna St. Rufus P Thirft Overgrown/Blight 7/8/2021 7/2/2021 813 Returned Jose Bell Thomas Overgrown 8/12/2021 8/16/2021 813 Returned </td <td></td> <td>1204 Carswell Ave</td> <td>Alphonzo & Vanessa James</td> <td>Overerown/Blieht</td> <td>9/28/2020</td> <td></td> <td>File is with City Attorney</td>		1204 Carswell Ave	Alphonzo & Vanessa James	Overerown/Blieht	9/28/2020		File is with City Attorney
623 Eads StJoseph JordanOvergrown2/22/2021Returned506 izlar StCharles & Amy RowlandUnsafe4/3/2021Returned506 izlar StCharles & Amy RowlandUnsafe4/3/2021Returned506 izlar StCharles & Amy RowlandUnsafe5/3/2021Returned1208 Mary StShirley BensonOvergrown/Unsafe5/3/2021Returned1208 Lohanna StRufus P ThirftOvergrown/Unsafe5/3/20217/2/2021801 Johanna StRufus P ThirftOvergrown/Blight7/2/20217/2/2021813 Glenmore AveU Home Repair LLCOvergrown/Blight7/2/20217/2/2021831 Glenmore AveOzie Bell ThomasOvergrown8/24/20218/16/20211001 Lee AveOzie Bell ThomasOvergrown8/24/20218/16/2021150 RL McGeeMary J & Eddie H WeathersOvergrown8/24/20219/24/2021150 RL McGee DrMary J & Eddie H WeathersOvergrown8/24/20219/27/20211350 RL McGee DrMary StLura WilliamsOvergrown8/24/20219/27/20211350 RL McGee DrMary StLura WilliamsOvergrown8/24/20219/27/20211350 RL McGee DrDeloris Evon AldridgeUnsaf	, m	510 Folks St	Einar Salvador Saldana	Overgrown	10/10/2020		Filed with attornev (MC) 7/15/2021
Sold izlar St. Charles & Amy Rowland Unsafe 4/3/2021 Returned 506 izlar St Charles & Amy Rowland Unsafe 4/3/2021 Returned 1208 Mary St Shirley Benson Soregrown/Unsafe 5/3/2021 Returned 1208 Mary St Shirley Benson Overgrown/Unsafe 5/3/2021 Returned 1208 Mary St Shirley Benson Overgrown/Unsafe 5/3/2021 Returned 801 Johanna St Rufus P Thirft Overgrown/Blight 7/2/2021 Returned 801 Johanna St Zeus Eden Sepulveda Overgrown/Blight 7/2/2021 Returned 801 Johanna St Zeus Eden Sepulveda Overgrown Sizd/2021 Returned 801 Johanna St Returned 7/2/2021 8/16/2021 7/23/2021 801 Johanna St Dovergrown Bight 7/2/2021 8/16/2021 801 Johanna St May J & Eddie H Weathers Overgrown 8/24/2021 8/16/2021 1300 Lee Ave JISJ R McGee Dr May J & Eddie H Weathers Overgrown 8/24/2021 9/27/2021	-	623 Eads St	Joseph Jordan	Overgrown	2/22/2021		Sent Letter (MC) court demolish
SoG izlar St Charles & Amy Rowland Unsate 1208 Mary St Shirley Benson Structure/Blight/Overgrown 5/3/2021 returned 1208 Mary St Shirley Benson Overgrown/Unsafe 5/3/2021 returned 1208 Mary St Shirley Benson Overgrown/Unsafe 5/3/2021 Returned 801 Johanna St Rufus P Thirft Overgrown/Blight 7/2/2021 Returned 801 Johanna St Zeus Eden Sepulveda Overgrown/Blight 7/2/2021 Returned 801 Johanna St LU Home Repair LLC Overgrown/Blight 7/2/2021 Returned 801 Johanna St Eduit Homas Overgrown Blight 7/2/2021 Returned 801 Johanna St Rtword Overgrown Blight 7/2/2021 Returned 801 Johanna St Rtword Overgrown Blight 7/2/2021 Returned 801 Johanna St Rtword Overgrown Blight 7/2/2021 Returned 1305 Littleton St Effield H Weathers Overgrown B/2/2021 S/1/2021 S/1/2021					4/3/2021	Returned	File With City Attorney (MC) 12/30/21; Certificate of Unsafe Recorded
1208 Mary St S/3/2021 returned 1208 Mary St Shirley Benson Overgrown/Unsafe 5/3/2021 returned 801 Johanna St Rufus P Thirft Overgrown/Blight 5/3/2021 Returned 801 Johanna St Rufus P Thirft Overgrown/Blight 7/2/2021 7/2/2021 81 Glemmore Ave U Home Repair LLC Overgrown/Blight 7/2/2021 7/2/2021 831 Glemmore Ave U Home Repair LLC Overgrown/Blight 7/2/2021 Returned 1001 Lee Ave Oate Bell Thomas Overgrown 8/12/2021 Returned 1500 Lee Ave Oate Bell Thomas Overgrown 8/2/2021 Returned 1501 Lee Ave Date After H Weathers Overgrown 8/2/2021 8/2/2021 1500 Lee Ave Mary J & Eddie H Weathers Overgrown 8/2/2021 Returned 1500 Littleton St Mary J & Eddie H Weathers Overgrown 8/2/2021 9/2//2021 1510 R L McGee Mary J & Eddie H Weathers Overgrown 8/2/2021 9/2//2021 1315 NL McGee Mary J & Eddie H Weathers Overgrown 8/2/2021 9/2//2021 1310 R L McGee Mary J & Eddie H Weathers Overgrown 8/2/2021 9/2//2021 1310 R L McGee Mary V & Brothe	m	506 Izlar St	Charles & Amy Rowland	Unsafe Structure/Blight/Overgrown			1.04.2022 +525 (AL)
1208 Mary St Shirley Benson Overgrown/Unsafe 801 Johanna St Rufus P Thirft Overgrown/Blight 6/26/2021 Returned 801 Johanna St Rufus P Thirft Overgrown/Blight 6/26/2021 Returned 801 Johanna St LU Home Repair LLC Overgrown/Blight 7/3/2021 7/3/3021 831 Glemmore Ave U Home Repair LLC Overgrown/Blight 7/3/2021 7/3/3021 1000 Lee Ave U Home Repair LLC Overgrown 8/12/2021 8/16/2021 1001 Lee Ave U Home Repair LLC Overgrown 8/24/2021 8/16/2021 1505 Littleton St Elma J Powell Overgrown 8/24/2021 8/24/2021 8/21/2021 1505 Littleton St Mary J & Eddie H Weathers Overgrown 8/24/2021 9/27/2021 9/27/2021 1510 R LMcGee Mary J & Eddie H Weathers Overgrown 8/24/2021 9/27/2021 9/27/2021 1510 R LMcGee Mary J & Eddie H Weathers Overgrown 8/24/2021 9/27/2021 9/27/2021 1505 Littleton St Les Eddie H Weathers Overgrown 8/24/2021 9/27/2021 9/27/2021 1500 Littleton St Les Eddie H Weathers Overgrown 8/24/2021 9/27/2021 9/27/2021 1510 R L Mc					5/3/2021	returned	File With Attorney (MC) 11/1/2021; unsafe structure filed and recorded
B0J Johama StRufus P ThirftOvergrown/Blight6/26/2021Returned80J Johama StRufus P ThirftOvergrown/Blight7/2/20217/23/2021813 Glemmore AveU Home Repair LLCOvergrown/Blight7/2/20217/23/2021813 Glemmore AveU Home Repair LLCOvergrown/Blight7/2/20217/23/20211001 Lee AveOzie Bell ThomasOvergrown8/12/20218/16/20218/16/20211001 Lee AveOzie Bell ThomasOvergrown8/12/20218/16/20218/16/20211505 Littleton StEima J PowellOvergrown8/24/20218/12/20218/16/20211505 Littleton StEima J PowellOvergrown8/24/20218/12/20218/12/20211505 Littleton StEima J PowellOvergrown8/24/20219/27/202111510 RI. McGeeMary J & Eddie H WeathersOvergrown8/24/20219/27/20219/27/20211510 RI. McGeeMary J & Eddie H WeathersOvergrown8/24/20219/27/20219/27/20211315 Mary StLeo St (WA0302-069)Ada Mae ThompsonOvergrown8/24/20219/27/20219/27/20211305 Mary StLisa D LeeUnsafe structureUnsafe structure1/07/20211/11/20221/11/20221409 Georgia StDeloris Evon AldridgeUnsafe structure1/27/20211/11/20221/11/20221409 Georgia StDeloris Evon AldridgeBight/Camper1/2021/20211/11/20221/11/20221409 Georgia StDeloris Evon AldridgeBight/Cam	m	1208 Mary St	Shirley Benson	Overgrown/Unsafe			10.26.2021 (chg \$25; AL) ; PENDING FINAL ORDER REGARDING
B0J Johanna St Rufus P Thirft Overgrown/Bilght 6/26/2021 Returned 418 Ethel St Zeus Eden Sepulveda Overgrown/Bilght 7/21/2021 7/33/0021 418 Ethel St Zeus Eden Sepulveda Overgrown/Bilght 7/21/2021 7/33/0021 1001 Lee Ave U Home Repair LLC Overgrown/Bilght 7/21/2021 8/12/2021 7/33/0021 10001 Lee Ave U Home Repair LLC Overgrown 8/12/2021 8/12/2021 8/16/2021 1001 Lee Ave Overgrown 8/12/2021 8/12/2021 8/12/2021 8/16/2021 1505 Uttleton St Etma J Powell Overgrown 8/12/2021 8/12/2021 8/16/2021 1505 Uttleton St Mary J & Eddie H Weathers Overgrown 8/24/2021 Returned 1 1510 R1 McGee Mary J & Eddie H Weathers Overgrown 8/24/2021 8/2/2021 9/2/2021 1350 Mary St Laura Williams Overgrown 8/24/2021 9/2/2021 9/2/2021 1355 Mary St Laura Williams Overgrown 8/24/2021 9/2/2021 9/2/2021							OWNERS BANKRUPTCY CASE (MC)
418 Ethel St. Zeus Eden Sepulveda Overgrown/Blight 7/2/2021 7/23/2021 831 Glemmore Ave U Home Repair LLC Overgrown/Blight 7/2/2021 7/23/2021 1001 Lee Ave U Home Repair LLC Overgrown/Blight 7/8/2021 Returned 1001 Lee Ave U Home Repair LLC Overgrown 8/12/2021 Returned 1001 Lee Ave Uotol Lee Ave Overgrown 8/12/2021 Returned 1500 Littlefons C Mary J & Eddie H Weathers Overgrown 8/24/2021 Returned 1500 Littlefons C Mary J & Eddie H Weathers Overgrown 8/24/2021 Returned 1510 RL McGee Mary J & Eddie H Weathers Overgrown 8/24/2021 Returned 1530 Ary St Laura Williams Overgrown 8/24/2021 9/2/2021 9/2/2021 907 Mary St Lisa D Lee Unsafe structure 10/22/2021 1/1/1002 1/1/1002 907 Mary St Lisa D Lee Unsafe structure 1/2/2021 1/1/1/2021 1/1/1/2021	m	801 Johanna St	Rufus P Thirft	Overgrown/Blight	6/26/2021	Returned	File With City Attorney (MC) 12/30/21
B31 Glemmore Ave U Home Repair LLC Overgrown/Blight 7/8/2021 Returned 1001 Lee Ave Ozie Bell Thomas Overgrown 8/12/2021 8/16/2021 1001 Lee Ave Ozie Bell Thomas Overgrown 8/12/2021 8/16/2021 1001 Lee Ave Ozie Bell Thomas Overgrown 8/12/2021 8/16/2021 1050 RL McGee Mary J & Eddie H Weathers Overgrown 8/24/2021 Returned 1510 RL McGee Dr Mary J & Eddie H Weathers Overgrown 8/24/2021 9/27/2021 1510 RL McGee Dr Mary J & Eddie H Weathers Overgrown 8/24/2021 9/27/2021 1310 RL McGee Dr Mary J & Eddie H Weathers Overgrown 8/24/2021 9/27/2021 1335 Mary St Laura Williams Overgrown 8/24/2021 9/27/2021 9/27/2021 907 Mary st Lisa D Lee Unsafe structure 10/22/2021 1/11/2022 1/11/2022 1409 Georgia St Delorin Econ Aldridge Bight/Camper 10/22/2021 1/11/2022 1/11/2022	m	418 Ethel St	Zeus Eden Sepulveda	Overgrown/Blight	7/2/2021	7/23/2021	Sent Letter (MC)RETURNED Filed with Attorney 6/13/2021
1001 Lee Ave Oate Bell Thomas Overgrown 8/15/2021 8/15/2021 Cleo (Wr0302-069) Ada Mae Thompson Overgrown 8/15/2021 Returned 1505 Littleton St Elma J Powel Overgrown 8/24/2021 Returned 1505 Rittleton St Elma J Powel Overgrown 8/24/2021 Returned 1505 Rittleton St Elma J Powel Overgrown 8/24/2021 Returned 1510 Rittleton St Mary J & Eddie H Weathers Overgrown 8/24/2021 9/27/2021 1510 Rittleton St Mary J & Eddie H Weathers Overgrown 8/24/2021 9/27/2021 1335 Mary St Laura Williams Overgrown 8/24/2021 9/27/2021 9/27/2021 907 Mary St Laura Williams Overgrown 8/24/2021 9/21/2021 1/11/2021 1409 Georgia St Laura Williams Unsafe structure 10/22/2021 1/11/2022 1409 Georgia St Delonis Evon Aldridge Highl/Camper 10/22/2021 1/11/2022	-	831 Glenmore Ave	LI Home Repair LLC	Overgrown/Blight	7/8/2021	Returned	File with Attorney (MC) 11/1/2021
Cleo (WA0302-069) Ada Mae Thompson Overgrown 8/24/2021 Returned 1505 Littleton St Elma J Powel 8/24/2021 Returned 8/24/2021 Returned 1501 Rt McGee Dr Mary J & Eddie H Weathers Overgrown 8/24/2021 8/21/2021 Returned 1510 Rt McGee Dr Mary J & Eddie H Weathers Overgrown 8/24/2021 9/27/2021 8/27/2021 1510 Rt McGee Dr Mary J & Eddie H Weathers Overgrown 8/24/2021 9/27/2021 9/27/2021 1335 Mary St Laura Williams Overgrown 8/24/2021 9/27/2021 9/27/2021 9/27/2021 1/27/2021 1335 Mary St Laura Williams Overgrown 8/24/2021 9/26/2021 9/27/2021 9/27/2021 9/27/2021 1/11/2022 1335 Mary St Laura Williams Overgrown 8/24/2021 9/26/2021 9/2/2021 9/2/2021 9/2/2021 1/2/2021 1/11/2022 1409 Georgia St Deloris Evon Aldridge Bight/Camper 10/22/2021 1/11/2022 1/11/2022 1/11/2022 1/11/2022 1/11/2022<	m	1001 Lee Ave	Ozie Bell I homas	Uvergrown	8/12/2021	8/16/2021	File with Attorney (ML) 5/24/2023
1505 Littleton St Eima J Powell Overgrown 8/24/2021 Returned 1510 RL McGee Mary J & Eddie H Weathers Overgrown 8/24/2021 Returned 1510 RL McGee Mary J & Eddie H Weathers Overgrown 8/24/2021 9/21/2021 1510 RL McGee Mary J & Eddie H Weathers Overgrown 8/24/2021 9/21/2021 1530 RL McGee Mary J & Eddie H Weathers Overgrown 8/24/2021 9/21/2021 1335 Mary St Laura Williams Overgrown 8/24/2021 9/21/2021 907 Mary st Lisa D Lee Unsafe structure 10/22/2021 10/28/2021 1409 Georgia St Deloris Evon Aldridge Bilght/Camper 10/22/2021 1/11/2022	m	Cleo (WA0302-069)	Ada Mae Thompson	Overgrown	8/24/2021	Returned	File with Attorney (MC) 11/1/2021
I5J0 RL McGee Mary J & Eddie H Weathers Overgrown 8/24/2021 Returned 15J0 RL McGee Dr Mary J & Eddie H Weathers Overgrown 8/24/2021 9/21/2021 15J0 R L McGee Dr Mary J & Eddie H Weathers Overgrown 8/24/2021 9/21/2021 1305 Mary St Laura Williams Overgrown 8/24/2021 9/21/2021 907 Mary St Laura Williams Unsafe structure 10/22/2021 10/28/2021 1400 Georgia St Deloris Evon Aldridge Bilght/Camper 12/17/2021 1/11/2022	-	1505 Littleton St	Elma J Powell	Overgrown	8/24/2021	Keturned	File With Attorney (MC) 11/1/2021
15JU K L McGee Ur Mary J & Eddie H Weatners Uvergrown 8/24/2021 9/2//2021 Cleo St (WA0302-069) Ada Mae Thompson Overgrown 8/24/2021 9/2//2021 1335 Mary St Laura Williams Overgrown 8/24/2021 9/2//2021 907 Mary st Llus D Lee Unsafe structure 10/22/2021 10/28/2021 1400 Georgia St Deloris Evon Aldridge Bight/Camper 12/17/2021 1/11/2022	m (1510 RL McGee	Mary J & Eddie H Weathers	Overgrown	8/24/2021	Returned	File With Attorney (MC) 11/1/2021
Less Numerous and Internation Overgrown Overg	~ ~	1510 KL MCGEE UT	Mary J & Edgie H Weatners Ada Maa Thomnson	Overgrown	8/24/2021 8/24/2021	1202/12/6	Sent Letter (MC/RETURNEU/ filed with attorney
907 Mary st Lisa D Lee Unsafe structure 10/22/2021 10/22/2021 1409 Gargia St Deloris Evon Aldridge Blight/Camper 12/17/2021 1/11/2022	- ~	1335 Mary St		Overgrown	1202/22/0	returned	File With City Attorney (MC) 12/30/21
1409 Georgia St Deloris Evon Aldridge Blight/Camper 12/17/2021 1/11/2022		907 Marv st	Lisa D Lee	Unsafe structure	10/22/2021	10/28/2021	Sent Letter (MC): CUB recorded 04.17.2023 (MC)
		1409 Georgia St	Deloris Evon Aldridge	Blight/Camper	12/17/2021	1/11/2022	File with Attorney (MC) 5/24/2023
ISTS Ware St. In and Clarke III and Clarke III Structure I 37377077 I 37377077	, «	515 Mare St	David Clarke	I Insafa Structure	CCOC/EC/E	1/20/12/2	File w/ city attorney 3/28/2024 (MM)

					10/11/2019	File is with City Attorney (MM); CUSB filed and recorded 10/10/2019
3	1804 Hood St	Todd James & Sharon Benton	Overgrown	FILED WITH CITY ATTNY	11/27/2020	Filed With Attorney (MC) 11/27/2020
3	805 Johanna St	Ruby L & Billy Oglesby	Overgrown	Filed With City Attny		filed with attorney (MC)
3	110 Banks St	Rebekah Beck	Overgrown	Filed with city attny	11/27/2020	Filed with Attorney (MC) 11/27/2020
3	619 Owens St	Vivian A Stafford	Overgrown	Filed with city attny	11/27/2020	Filed with Attorney (MC) 11/27/2020; Unsafe structure filed and recorded 03.28.2023 (chg \$25; AL)
3	1301 Brunel St	Jimmy L Chandler	Overgrown	Filed with city attny	3/23/2020	filed with attorney(MC) 3/23/2020
3	825 Arnold Mckinney Dr		Overgrown	Filed with city attny	3/23/2020	filed with attorney(MC) 3/23/2020
3	1502 FLORIDA AVE	Idris Johnson	Overgrown	Filed with city attny	1/28/2021	filed with attorney(MC) 1/28/2021
3	1218 Jane St	Willingham Properties LLC	Overgrown		5/3/2021	Filed with City Attorney 6/10/2021 (MC); unsafe structure filed and recorded 07.20.2021 (chg \$25; AL)
3	617 Seaman St	Gregory Givens ET AL & Princlor	Overgrown		5/12/2021	Filed with City Attorney 6/10/2021 (MC)
3	1308 Brunel St	David C White	Overgrown		5/27/2021	Filed with City Attorney 6/10/2021 (MC)
3	1040 Alpha St	Janet Hayes	Overgrown		6/2/2021	Filed with City Attorney 6/10/2021 (MC)
3	924 Arnold Mckinney Dr	Leonard E Stewart	Blight / Unsafe Structure		A CONTRACTOR	filed with attorney(MC)
4	2102 Memorial Dr. Lot 16	ANDREWS RONALD	Unsafe Structure/Blight	6/17/2020	Returned	With City Attorney 4/30/2021 (KAT)
4	1916 Creswell St	Dora Bullard	Overgrown	2/22/2022	3/7/2022	File with City Attorney 2/8/2023 (SS)
4	1102 St Mary Dr.	Gregory & Theresa Martin	Overgrown	4/25/2022	5/24/2022	File with City Attorney 2/8/2023 (SS)
4	1907 Gilmore St	Jessica Lynn Sturges	Overgrown/Blight	5/16/2023	6/14/2023	Sent Letter (SS)/ Returned/ Unable to forward
4	1406 Tupelo Dr	J.W. Goddard	Overgrowth/Blight	10/6/2023	11/8/2023	Sent Letter (SS)/Returned/Unable to Forward
4	601 St Catherines Dr	Donna Stephens	Unsafe Structure/Blight/Overgrowth	5/22/2024	6/27/2024	File w/City Attorney 6/21/2024; Certificate of Unsafe Building Recorded 08.21.2024 (SS)
5	334 Pineview Dr.	HOGUE FRANKLIN	Vegetation	10/23/2012		File is with City Attorney
5	323 Pineview Dr.	Paulino Carmacaro	Overgrown	6/29/2021	Returned	File with City Attorney (KAT) 9/2/2021
5	309 Thomas St.	James F. Shupp & John Williams	Overgrown	8/26/2022		File w/ City Attorney 5/23/2023 (KAT)
5	1047 Grove St.	John Williams & James F. Shupp	Overgrown	8/26/2022		File w/ City Attorney 5/23/2023 (KAT)
5	1001 Grove St.	John Williams & James F. Shupp	Overgrown	8/26/2022		File w/ City Attorney 5/23/2023 (KAT)
5	304 Thomas St.	John Charles Williams	Overgrown/Unsafe	8/26/2022		File w/City Attorney 9/13/2023 (KAT)
5	302 Ossie Davis Parkway	John Williams & James F. Shupp	Overgrown/Unsafe	8/26/2022		File w/City Attorney 9/13/2023 (KAT)

	COURT DATE : 09/12/2023		PER MR. SPEARMAN'	<u>S OFFICE</u>		
2	902 Highsmith St.	Isaac Ferrell	Unsafe/Overgrown	7/26/2022		Certified Unsafe Structure Recorded 11.08.2013 (mm); File w/ City Attorney 1/13/23 (KAT); Approved for Demo 10.20.2023; CODE receive recorded Judges Final Orders 12.18.2023
3	910 Eads St / 910 Kennedy L Sanders Way	Audabon Hill Sr	Unsafe	8/30/2021		File with Attorney (MC) 5/24/2023; ; Certified Unsafe Structure Recorded 06.01.2023; Approved for Demo 10.20.2023; CODE receive recorded Judges Final Orders 12.18.2023
2	752 Oak St.	David Mitchell C/o Micheal Mitchell	Overgrown/Unsafe	9/16/2022	9/21/2022	File w/ City Attorney 1/13/23 (KAT); ; Denied in Court/ Judgement to Defendant - 6 month extension to bring up to code
	COURT DATE :		PER MR. SPEARMAN	<u>S OFFICE</u>		
	03/14/2024					
1	809 Short Bewick St	Ollie Mae Carter	Overgrown	8/14/2023	9/11/2023	Sent Letter (MC) Returned; Sent to PW for Demo 07.01.2024 (AL)
1	1641 Ossie Davis Pkwy	Jerrome Herndon	Overgrown/Unsafe	10/16/2023	10/23/2023	Sent Letter (MC) Returned
2	812 Blackwell st	JOHNSON JOHNAL	Blight /Unsafe	8/24/2020	9/16/2020	Filed with city attorney 1/14/2021 (TJM); CUSB filed and recorded 01/14/2021
2	807 Sweat St.	Christine J. Davis	unsafe structure	6/29/2022	7/22/2022	File w/ City Attorney 1/13/23 (KAT) Unsafe Structure Recorded 1/19/2
2	907 Lee Ave.	Ethel L. Dixon	Unsafe Structure/Blight	7/3/2023	7/19/2023	File w/City Attorney 10/17/2023 (KAT); Recorded CUB 11.19.2023 (AL) Sent to PW for Demo 07.23.2024 (AL)
2	1010 Nunn St.	Abraham Davis Jr.	Unsafe/Overgrown	7/24/2023		File w/city Attorney 9/13/2023 (KAT) Unsafe Structure Recorded 9/1/21
2	44 Browns Alley	Shanna Kidd	Unsafe/Overgrown	8/3/2023	8/10/2023	Filed with City Attorney 9/6/2023 (KAT); UNSAFE STRUCTURE RECORD FEE \$25 (AL) 09.15.2023; Sent to PW for Demo 07.23.2024 (AL)
2	52 Browns Alley	Cassandra Howard	Unsafe/Blight/Overgrown	8/3/2023		Filed with City Attorney 9/6/2023 (KAT); UNSAFE STRUCTURE RECORD FEE \$25 (AL) 09.15.2023; Sent to PW for Demo 07.23.2024 (AL)
2	1711 Gibbs St.	Shuwan Goodman	Unsafe/Overgrown	8/4/2023		Filed with City Attorney 9/6/2023 (KAT); UNSAFE STRUCTURE RECORD FEE \$25 (AL) 09.15.2023
2	718 Marion St.	Gregory D. George Jr.	Unsafe/Overgrown	8/8/2023	8/18/2023	Filed with City Attorney 9/6/2023 (KAT) Unsafe Structure Recorded 11/22/23; Sent to PW for Demo 07.23.2024 (AL) ; Sent to PW for Demo 07.23.2024 (AL)
2	900 Pittman St.	Strickland Rental Properties	Unsafe Structure	8/29/2023	9/8/2023	File w/City Attorney 10/17/2023 (KAT)Unsafe Structure Recorded 10/27/23
3	1107 Isabella St	Lynn Danny	Unsafe Structure	6/12/2023		Sent letter (MM); Sent to PW for Demo 07.23.2024 (AL)
3	807 Elizabeth St	Greg Lewis	Unsafe Structure	8/22/2023	Section 1	Sent Letter (MM)
3	1502 Delaware Ave	Sabrina Johnson	Overgrown		5/10/2021	Filed with City Attorney 6/10/2021 (MC); Sent to PW for Demo 07.23.2024 (AL)
4	201 Pennsylvania Ave	Kenneth R Taylor Jr	Unsafe Structure	6/12/2023	6/21/2023	File w/ City Attorney (SS); Unsafe Structure Recorded 07.26.2023/Condemned Sign attatched 10/30; Sent to PW for Demo 07.23.2024 (AL)
5	1217 Church St.	Willie Ruth Black	Unsafe/Blight	5/17/2022	6/13/2022	File w/ City Attorney 7/28/2022 (KAT) Unsafe Structrue Recorded 11/22/23; Sent to PW for Demo 07.23.2024 (AL)

	COURT DATE : 09/05/2024		PER MR. SPEARMAN	'S OFFICE		
1	1204 Albany Ave	Karen McDaniel Family Trust	Overgrown/Unsafe	2/17/2022		Sent Letter (MC)Filed with Attorney 6/13/2021
1	1060 Ossie Davis Pkwy	Pentecostal Deliverance Center	Unsafe	10/16/2023		Filed With Attorney (MC) 12/14/2023; Unsafe Structure filed and recorded 01.04.2024; (MC) (chg \$25; AL)
1	1304 Ossie Davis Pkwy	Audwin Fluker	Unsafe/Unfit Structure	10/16/2023	10/23/2023	Filed with attorney (MC)
2	714 Homer St.	Gavin Matthew Burse	Unsafe	12/28/2021		Sent Letter (KAT) Returned/unable to forward; Certificate of Unsafe Recorded \$25 - 04.22.2022 (AL)
2	720 Homer St.	Mabel Belinda Roberts	Unsafe/Overgrown	12/28/2022	title search	Sent Letter (KAT) Returned/unable to forward; Certificate of Unsafe Recorded \$25 - 04.22.2022 (AL)
2	724 Oak St.	Constance Richardson	Unsafe Structure	12/15/2023	CLASS POR	File w/City Attorney 2/6/2024 (KAT)
3	515 Ware St	David Clarke	Unsafe Structure	3/23/2022	3/31/2022	File w/ city attorney 3/28/2024 (MM)
3	806 Carswell Ave	Garland Wesley	Unsafe	5/19/2022	5/27/2022	Sent Letter (MM)
3	810 Carswell Ave	John P Green	Unsafe	10/6/2023		Sent Letter (MM)
3	804 Jane St	Burhan Alaeddin	Unsafe	10/6/2023		File w/ city attorney 3/28/2024 (MM)
3	806 Jane St	Robert Boatright	Unsafe	10/6/2023		File w/ city attorney 3/28/2024 (MM)
4	1519 Marion St	Angela Woodard	Unsafe Structure	2/11/2022	3/15/2022	File with City Attorney 2/8/2023 (SG)/Condemned Sign attatched 3/10
4	1902 Osceola Ave	Perfect Access Property Inc	Unsafe Structure	9/15/2023		Sent Letter (SS)/Condemned Sign attached 2/12/ ; Certificate of Unsafe Recorded \$25 - 10.19.2023 (AL)
4	1803 Prescott St	Ray E Roberts	Unsafe Structure	12/12/2023		Sent Letter (SS)/Condemed Sign attached 2/12

	RESOL	VED CASES							
DIST	Location Address	Owner	Violation (s)	Letter Sent	Resolved Date	CODE OFFICER NOTES/ INFO			
1	893 G St	Jerry Hamilton	Blight	8/9/2024	8/17/2024	Sent Letter (MC)			
1	1118 Martin Luther King Dr	Clarissa Carter	Overgrown	8/26/2024	9/7/2024	Sent Letter (MC)			
1	918 Evans Way	Mamie & LV I Atkinson	Overgrowth	9/11/2024	9/16/224	Sent Letter (MC)			
1	(WA0703 199) M St	Greg Burse Properties	Overgrowth	9/11/2024	9/18/2024	Sent Letter (MC)			
1	822 Arnold McKinney Dr	Greg Burse Properties	Overgrowth	9/11/2024	9/16/2024	Sent Letter (MC)			
1	1330 Long Bewick St	Loretta S Paschall	Overgrown	9/11/2024	9/16/2024	Sent Letter (MC)			
1	(WA0703 200) M St	Karen Overstreet & Walter McDan	Overgrowth	9/11/2024	9/16/2024	Sent Letter (MC)			
1	1502 Vernon St	LESED Enterprises LLC	Blight	9/17/2024	9/25/2024	Sent Letter (MC)			
1	1101 Clough St	Pamela H & Floyd Pheonix	OVergrown	9/17/2024	9/21/2024	Sent Letter (MC)			
1	1408 Bethune St	Cecilia Daou	Overgrown	9/17/2024	9/21/2024	Sent Letter (MC)			
1	1105 Clough St	Johnnie M Flucker	Overgrown	9/17/2024	9/21/2024	Sent Letter (MC)			
2	808 Morton Ave.	Toll Properties LLC	Overgrown	8/23/2024	9/10/2024	Grass cut (KAT)			
2	1248 Folks St.	Charles W. Johnson	Blight	9/4/2024	9/13/2024	Items removed (KAT)			
2	1507 Lee Ave.	Kathy & David Williams	Overgrown	9/4/2024	9/17/2024	Grass cut (KAT)			
2	706 Hicks St.	Elias Galvin	Blight	9/4/2024	10/15/2024	Items removed (KAT)			
2	702 Hicks St.	Elias Galvin	Blight	9/4/2024	10/15/2024	Items Removed (KAT)			
2	200 Walters St.	Gervin Robertson Sr.	Blight	9/4/2024	108/2024	Items removed (KAT)			
2	712 House St.	3 Oaks Main Home Builders	Overgrown	9/5/2024	9/10/2024	Grass cut (KAT)			
2	706 House St.	3 Oaks Main Home Builders	Blight	9/5/2024	9/11/2024	Items Removed (KAT)			
2	1808 Hunter St.	Billy Joe Prater & Vera A. Brunell	Overgrowth/Blight	9/5/2024	9/17/2024	Grass cut/yard cleaned (KAT)			
2	607 Pendergast St.	Jerry Lariscey	Overgrown/Blight	9/6/2024	9/17/2024	Grass cut /yard cleaned (KAT)			
2	300 Blackwell St.	Trivedi Vimalben Devang	Overgrown	9/6/2024	9/17/2024	Grass cut (KAT)			
2	604 Hicks St.	Elite Capital Real Estate LLC	Overgrown/Blight	9/6/2024	10/15/2024	Grass cut, vehicle removed (KAT)			
2	1316 Blackwell St.	Craig Bryson Brophy	Overgrown	9/10/2024	9/11/2024	Grass cut (KAT)			
2	1106 Deputy St.	Myrtice M. Baldwin	Blight (vehicle)	9/10/2024	10/15/2024	Vehicles removed (KAT)			
2	671 Oak St.	Sidney O. Sellers	Blight	9/18/2024	10/25/2024	proeprty cleaned/vehicles removed (KAT)			
2	734 Oak St.	Howard Gray	Unsafe Structure	10/7/2024	10/29/2024	Building Secured (KAT)			
2	WA1104 028A (Eads St.)	Scott E. Swain	Overgrown	10/8/2024	10/23/2024	Grass cut (KAT)			
	409 Pendergast St.	Diamond TW LLC	Overgrown	10/8/2024	11/6/2024	Grass cut (KAT)			
2		Kenneth P. & Elean Lariscy	Unsafe Structure	10/9/2024	10/25/2024	Structure Repaired (KAT)			
2	1710 Brunel St. 122 Glass St.	Katherine W. Jones	Unsafe/Overgrown	10/9/2024	10/31/2024	Grass cut/building secured (KAT)			
	830 Homer S t.	Ronald McCrimon	Overgrown	10/15/2024	11/6/2024	Grass cut (KAT)			
2		3 Oaks Main Home Builders LLC	Clothes Line	10/24/2024	10/29/2024	Clothes Lines removed (KAT)			
2	600 Congress St. 1301 Satilla Blvd	Christina Germano-Tillman	Fence	8/1/2024	10/25/2024	Sent Uncertified Letter (SS)			
4	1215 Cherokee Dr	Morgan & Saphire McKinnon	Overgrown/Blight/Fence	8/1/2024	8/13/2024	Sent Letter (SS)			
- 4	1807 Gilmore St	Ashley M James	Overgrowth	8/28/2024	0/15/2024	Sent Letter (SS)			
			Blight/Shed	8/28/2024	9/4/2024	Sent Letter (SS)			
4	1810 Osceola Ave	John Trees Jeanne H Howard	Overgrowth	8/28/2024	10/21/2024	Sent Letter (SS)/Returned/Unable to forward			
4	1805 Gilmore St	Post Net	Feather Flags	9/4/2024	10/21/2024	Gave Written Notice(SS)			
4	960-D City Blvd		Feather Flags	9/4/2024		Gave Written Notice (SS)			
4	1101 Knight Ave	Famous Wings	Feather Flags	9/5/2024		Gave Written Notice (SS)			
4	960-A City Blvd	Republican Campaign Office		9/5/2024		Sent Letter (SS)			
4	506 Hill St	Winship Premier LLC	Overgrown	9/5/2024		Sent Letter (SS)			
4	401 Scruggs St	Cynthia Bulloch	Blight	9/5/2024		Sent Letter (SS)			
4	620 St Marys Dr	Michele & Michael Wienhoff	Blight			Sent Uncertified Letter (SS)			
4	1007 Euclid Ave 608 Jackson St	Tran Voy Tuyen Three Oaks Main Home Builders	Overgrowth Blight	9/5/2024 9/5/2024	10/21/2024	Sent Letter (SS)/Returned/Unable to forwar			

4	610 Jackson St	Three Oaks Main Home Builders	Blight	9/5/2024	10/21/2024	Sent Letter (SS)/Returned/Unable to forward
4	2207 Memorial Dr	Farfield Inn	Feather Flags	9/17/2024		Left Notice with Managment (SS)
5	2202 Lakeview Dr	Richard Perkins	Unsafe Structure/blight	8/7/2024		CUT AND LOCKED UP(GW)
5	1004 Dogwood Dr	Jeanne Bennett	Overgrowth	8/7/2024		Sent Letter (GW) CUT GRASS
5	505 Beville St	Demar Jackson	blight	8/12/2024	8/16/2024	Sent Letter(GW)
5	306 Avalon Place	John Hilton	Overgrowth	8/26/2024	9/3/2024	Sent Letter (GW)
5	502 Riverside Dr	The Hospital Authority Bacon County	Overgrowth	8/26/2024	9/3/2024	Sent Letter (GW)
5	512 Quarterman St	Robert Burney	Overgrowth	8/27/2024	9/4/2024	Sent Letter (GW)
5	507 Crescent St A	Jefferey & Teresa M Lindsey	Blight	10/10/2024	10/19/2024	Sent Letter (GW)

